## WELCOME PUBLIC OPEN HOUSE

### HEBER VALLEY BYPASS CORRIDOR PLANNING STUDY AND MAIN STREET CORRIDOR PLANNING STUDY





### August 8th, 2018

























# COMMENT AREA

### Heber Valley Bypass Corridor **MANNING STUDY**

AND MAIN STREET CORRIDOR PLANNING STUDY

## Heber Valley Bypass Corridor bbinnebose@pennapowers.com

### Main Street Corridor ben@dtredevelopment.com









### PROJECT PURPOSE & GOALS

### WHAT IS THE PURPOSE OF THE HEBER VALLEY BYPASS **CORRIDOR PLANNING STUDY?**

To address growth and traffic congestion, the Utah Department of Transportation (UDOT) and Heber City are conducting a planning study for the Heber Valley Bypass Corridor.







### WHAT ARE THE GOALS **OF THE PROJECT?**

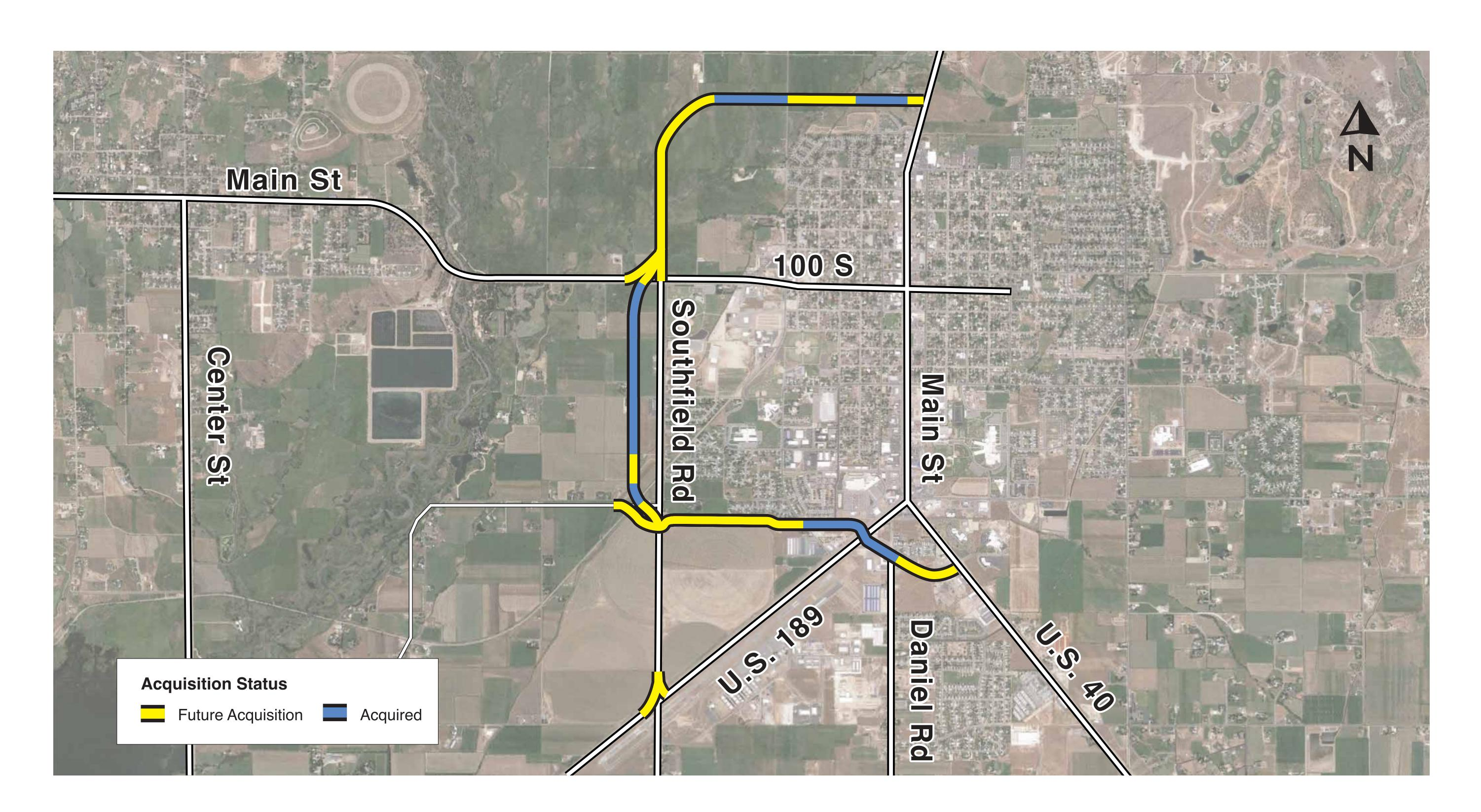
- Main Street.

### Heber Valley Bypass Corridor **I** PLANNING STUDY

• To preserve efficient traffic operations on Main Street by reducing vehicle traffic. Bypass becomes a state road, so trucks could be restricted to the new route, away from



### **CORRIDOR PRESERVATION**





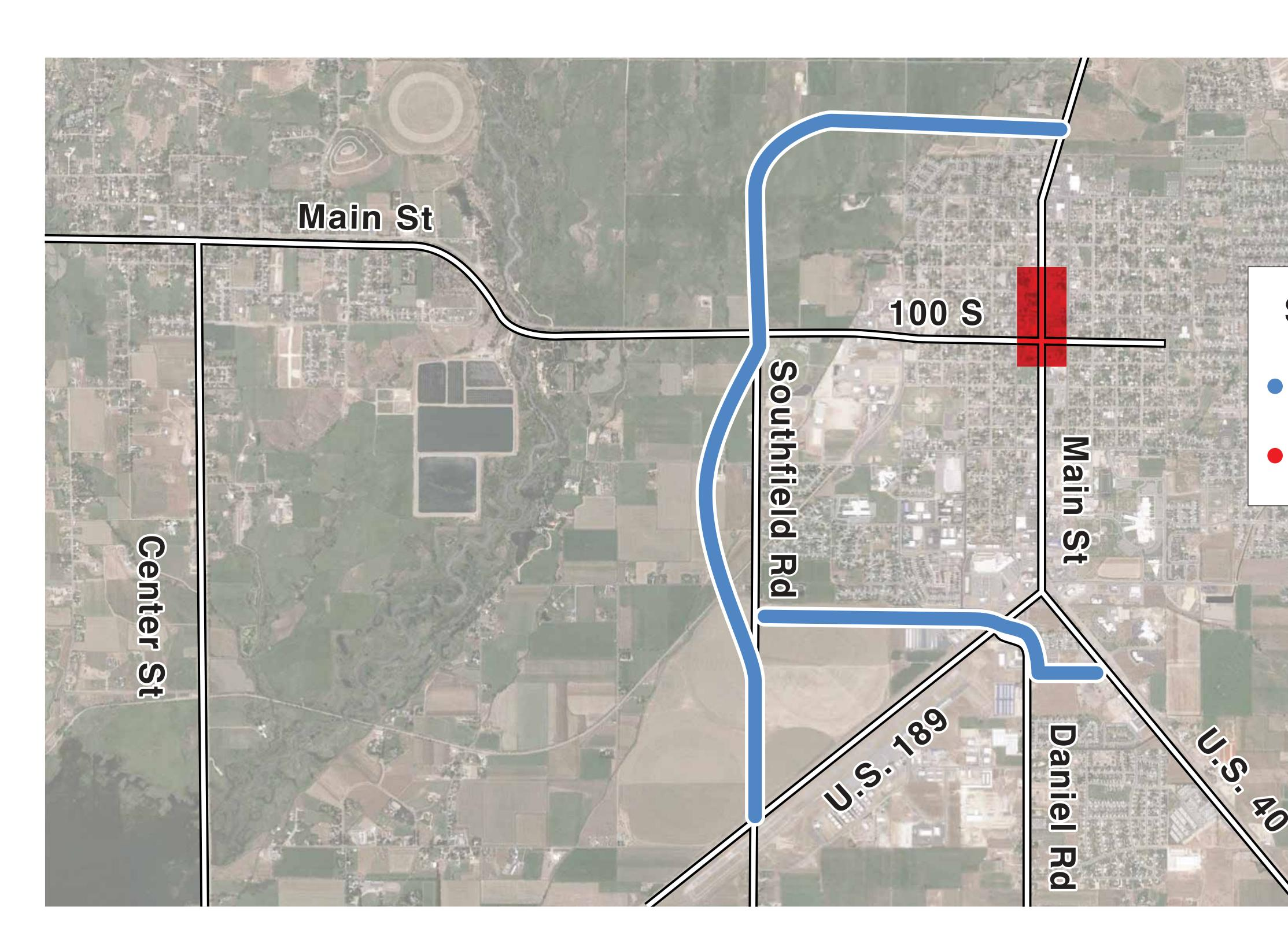




### Heber Valley Bypass Corridor



### PLANNING STUDY AREAS









### Heber Valley Bypass Corridor

N

#### **STUDY AREAS**

Heber Valley Bypass Corridor

Main Street Corridor



### **PROCESS AND TIMELINE**

### Corridor Planning Study

- Determine Traffic Needs
- Evaluate and Eliminate Concepts

#### **STUDY BEGINS** Summer 2018

Current Phase







Environmental Study Funding

Environmental Study

Corridor Preservation

**OPEN HOUSE 1** August 2018

**OPEN HOUSE 2** Fall 2018

### Heber Valley Bypass Corridor **MANNING STUDY**

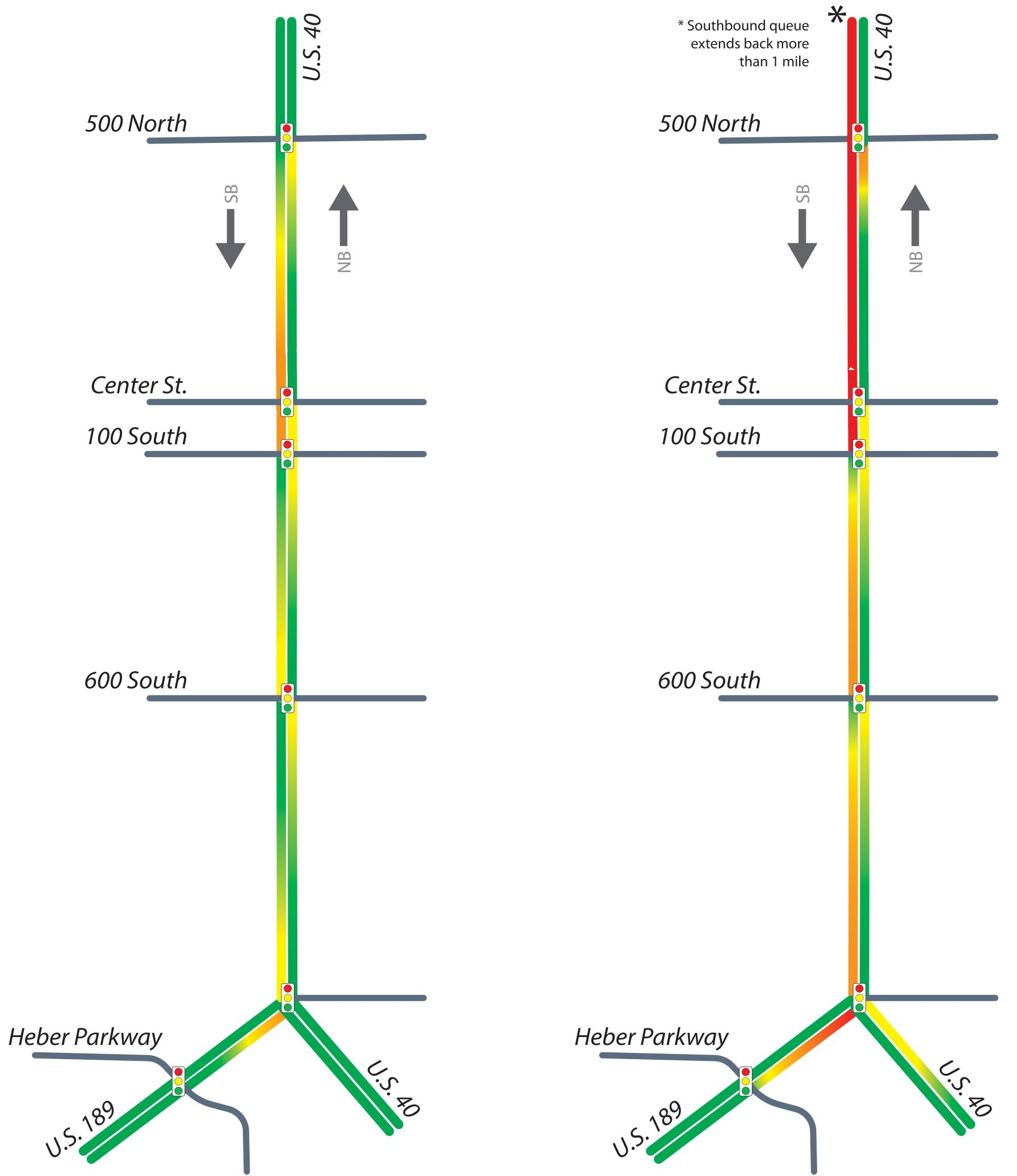
Construction Project Funding No funding identified

#### **STUDY COMPLETE** Winter 2018

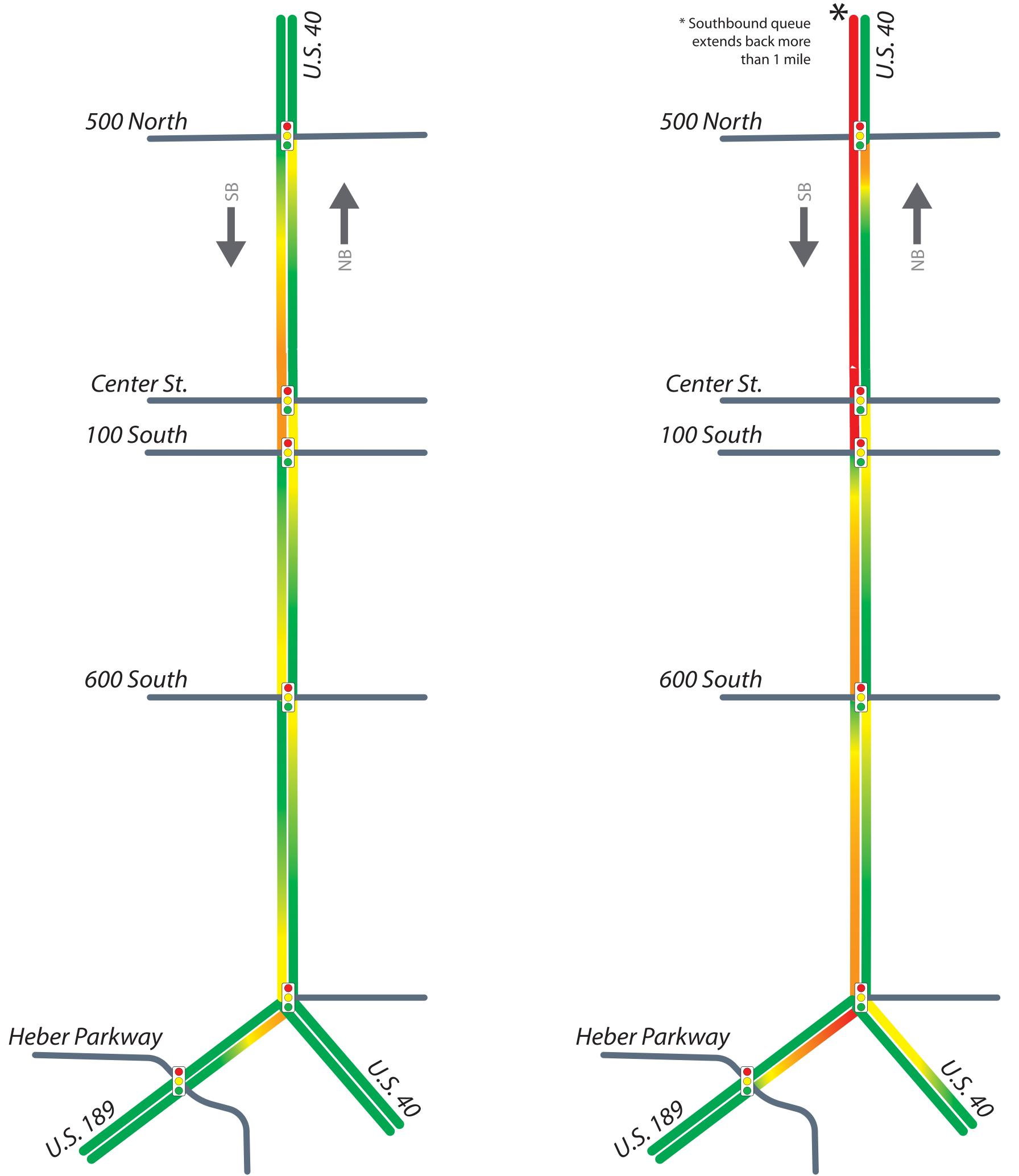


### **CONGESTION LEVELS**

Existing



**Future 2040 No-Build** 



Peak Hour Congestion			
Minimal Delay	Approaching Congestion	Congested	Heavily Congested

