Mountain Green Corridor Plan

Process overview

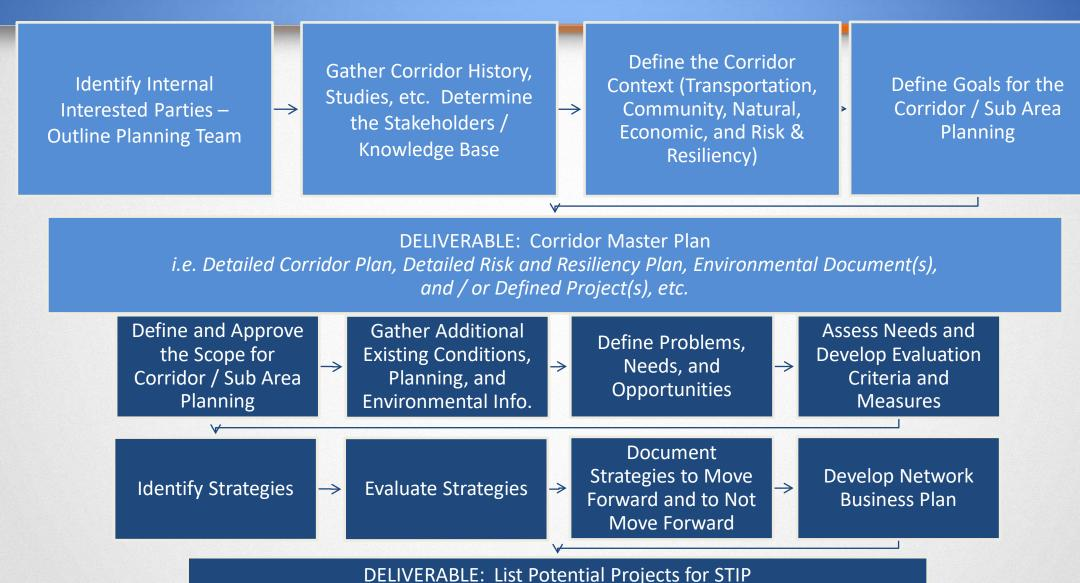


Overview

Purpose of the Corridor Study	The purpose of the Mountain Green Corridor Study is to review and understand current and future plans in Morgan County and their impact on transportation.			
Background	Morgan County has asked UDOT to reevaluate the current ranking and phasing of the Mountain Green Interchange. Morgan County is poised to see growth in the next several years. This growth is projected to have a positive impact on the economy in Morgan County.			
Proposal	Consider the Mountain Green Interchange project in the larger context of the I-84 Corridor. It is important to understand how this new interchange will impact various aspects of the Mountain Green Community.			
Issues to Consider	As part of the UDOT Corridor Planning Process please consider Mountain Green Interchange in the following contexts: Community Economic Transportation Risk and Resiliency Natural			



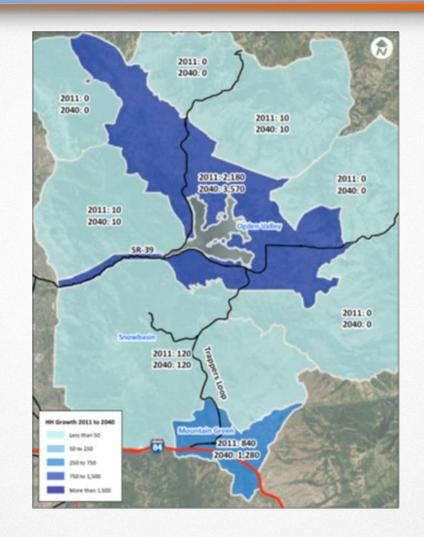
Area / Corridor Planning Process

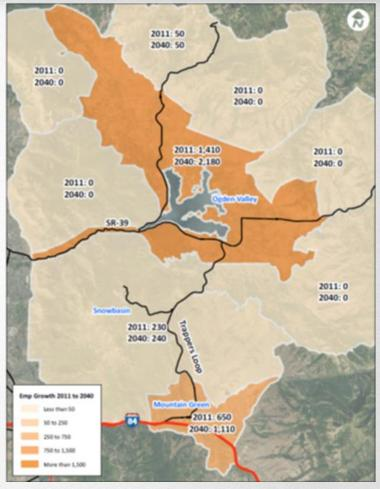


SWLPR Socio-Economic (SE) Growth Assumptions

Household Growth

- -1,390 in Ogden Valley
- -0 at Snowbasin
- -440 in Mountain Green
- Employment Growth
 - -770 in Ogden Valley
 - -10 at Snowbasin
 - -460 in Mountain Green

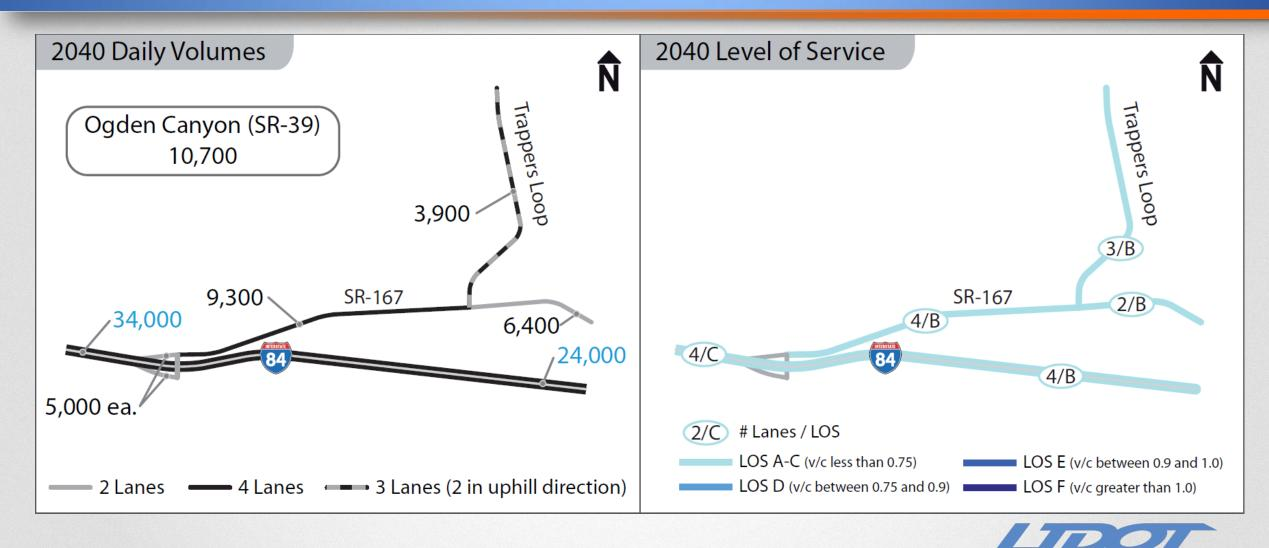






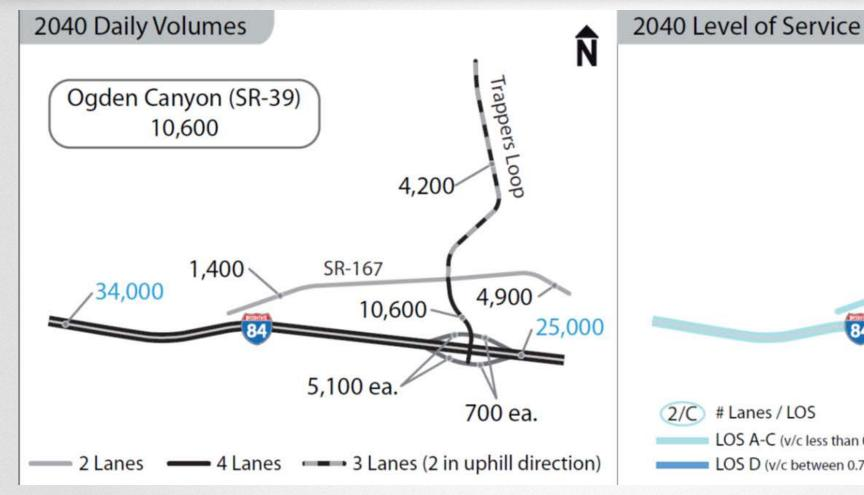
Existing Interchange Only

(SWLRP SE Assumptions)



New Interchange Only

(SWLRP SE Assumptions)

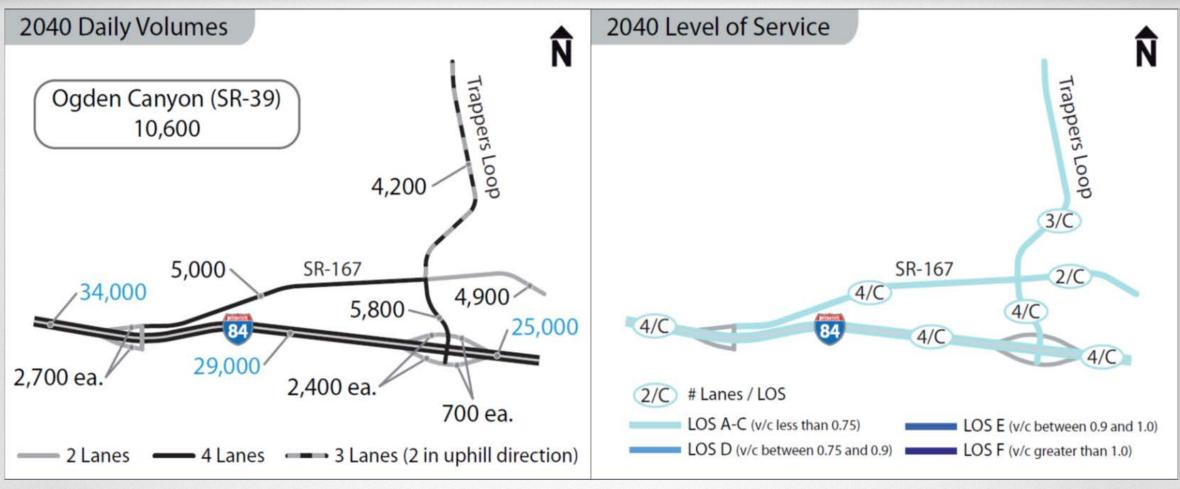






Existing Plus New Interchange

(SWLRP SE Assumptions)





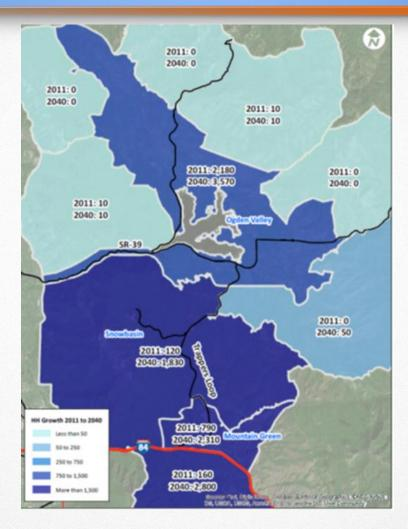
SWLRP Plus MG Growth

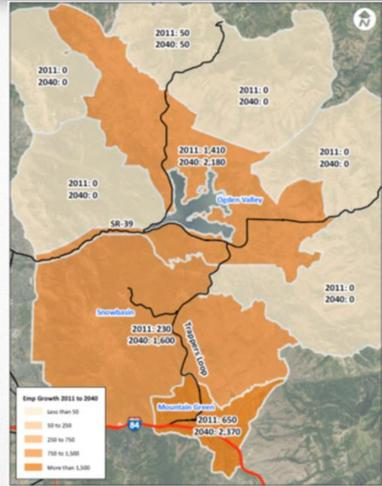
Household Growth

- -1,390 in Ogden Valley
- -1,700 at Snowbasin
- -4,000 in Mountain Green

Employment Growth

- -770 in Ogden Valley
- -1,450 at Snowbasin
- -4,760in Mountain Green

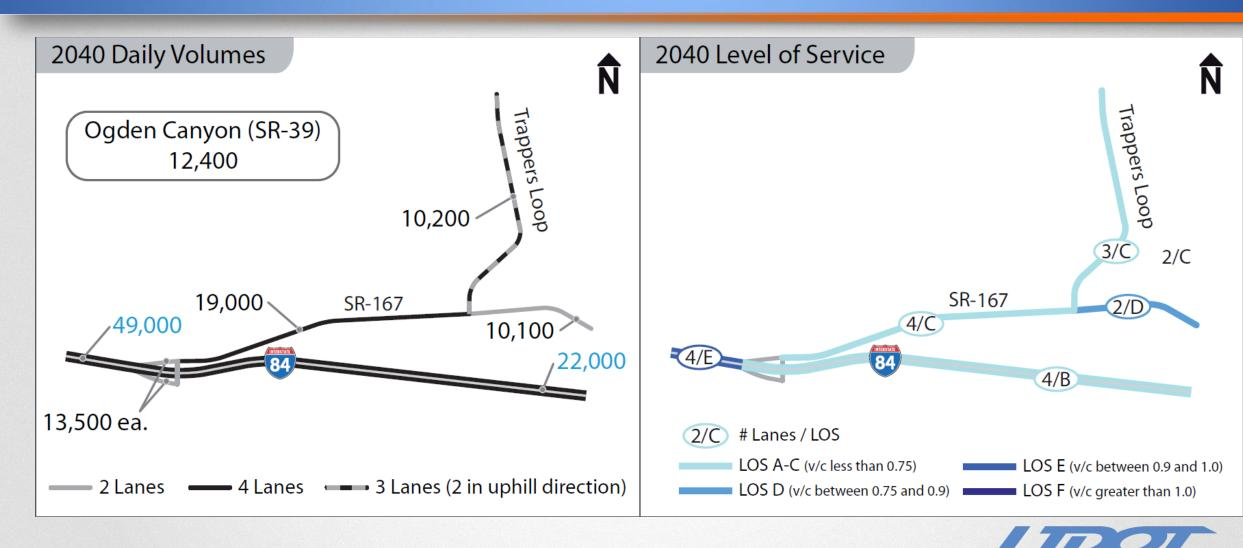






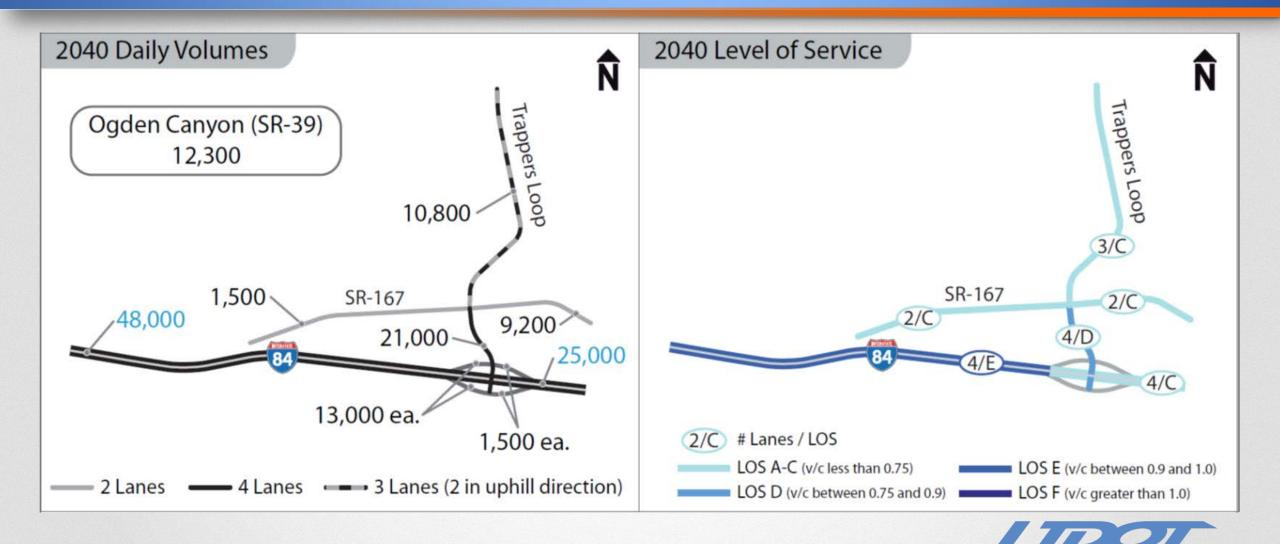
Existing Interchange Only

(SWLRP Plus Mt. Greene/Snowbasin Growth)



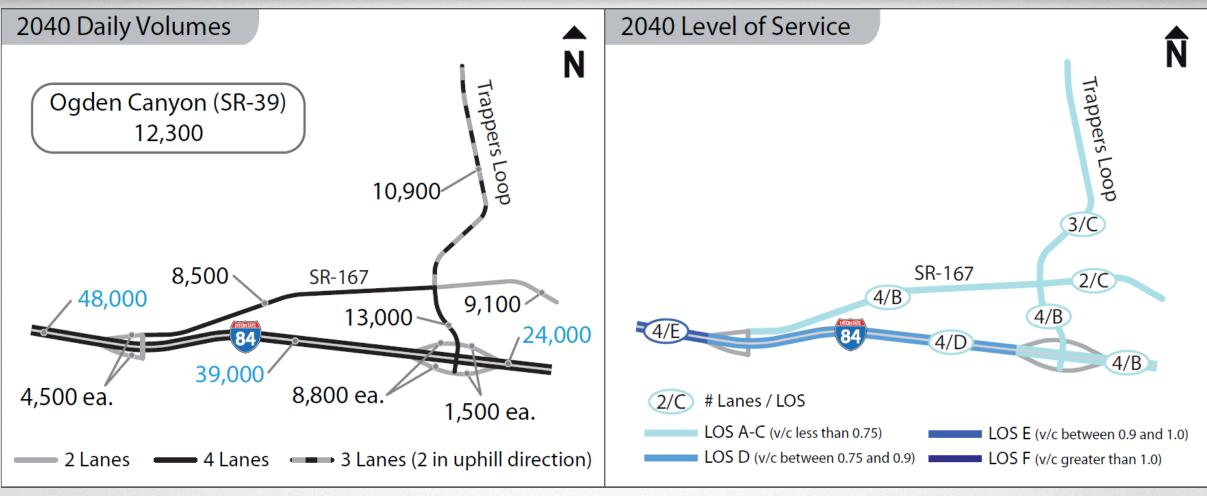
New Interchange Only

(SWLRP Plus MG Growth)



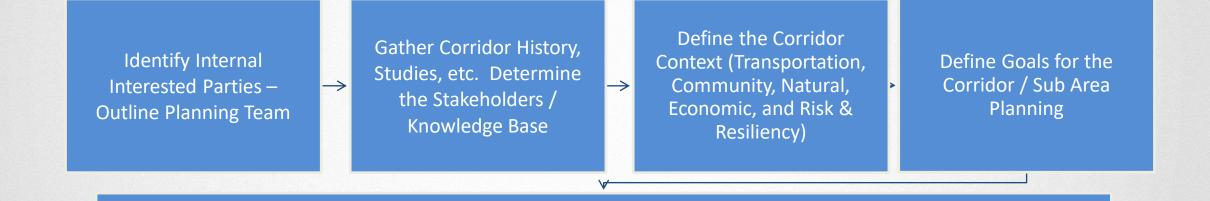
Existing Plus New Interchange

(SWLRP Plus MG Growth)





Morgan County and Stakeholders



DELIVERABLE: Corridor Master Plan
i.e. Detailed Corridor Plan, Detailed Risk and Resiliency Plan, Environmental Document(s),
and / or Defined Project(s), etc.



Outcomes from Morgan County and Stakeholder meeting

Context

- Community
- Economic
- Transportation
- Natural
- Risk and Resiliency

Corridor Goals	Objectives		
Support corridor-wide and	Accommodate anticipated economic activity in the corridor.		
regional sustainable growth and economic development	Provide a sense of entry to the communities.		
	Maintain reliable and consistent for regional traffic operations throughout the I-84 Corridor		
Enhance person and goods movement.	Accommodate traffic movements across the I-84 Corridor considering all modes (i.e. biking, walking, transit)		
	Provide access to the south side of the I-84 Corridor		
Promote safety and security for all modes	Improve safety for all movements accessing I-84 and for all modes.		
Protect and enhance the region environmental and quality of life conditions	Consider the wildlife migration		

Attendees

I-84 Corridor Study Attendees

February 21, 2018

<u>Name</u>	Representing	Email	Phone
Daniel Olson	Division of Wildlife Resources	danielolson@utah.gov	(385) 415-4010
Chris Coroon	Gailey Ranch	chriscorroon@gmail.com	(435) 901-0444
Zach Johnson	Kimley-Horn and Associates	zach.johnson@kimley-horn.com	(385) 212-3179
Tina Cannon	Morgan County Council	tcannon@morgan-county.net	(801) 791-5096
John Barber	Morgan County Council	jbarber@morgan-county.net	(801) 589-5733
Zane Grey	Mountain Green Resident	zzgray1368@gmail.com	(801) 876-2544
Robert Volk	Mountain Green Sewer	robert@mgsid.com	(801) 876-3416
John Loomis	Snow Basin	jloomis@utah.gov	(801) 620-1018
Ed Schultz	SunCap Property Group	Eschultz@suncappg.com	(720) 495-3889
Vance Bostock	SunCap Property Group	vbostock@suncappg.com	(303) 349-1949
Kris Peterson	UDOT Region 1	krispeterson@utah.gov	(801) 620-1640
Fred Doehring	UDOT Region 1	fdoehring@utah.gov	(801) 633-3215
Rex Harris	UDOT Region 1	rexharris@utah.gov	(801) 791-3926
Chris Chesnut	UDOT Planning	cchesnut@utah.gov	(385) 285-8445
Clint Harper	UDOT Planning	charper@utah.gov	(509) 499-7873
Rick Clasby	Utah Trucking Association	rick@utahtrucking.com	(801) 243-6521
Rulon C Gardner	Village and Trapper Loop	Rulon@rcgardner.com	(801) 456-1280
Jory Johner	WFRC	j.johner@wfrc.org	(801) 363-4250
Julie Bjornstad	WFRC	julie.bjornstad@wfrc.org	(801) 363-4250



Next Steps





DRAFT Schedule

I-84 Corridor Planning Process

Tasks	Time to Complete	Start	End
Traffic Data Collection	40 Days	4/16/2018	5/26/2018
Existing VISSIM Model Development	40 Days	5/7/2018	6/16/2018
Future Projections and Conditions	35 Days	5/21/2018	6/25/2018
Draft Deficiencies and Needs Statement	15 Days	7/9/2018	7/24/2018
Context Sensitive Evaluation Criteria	15 Days	7/30/2018	8/14/2018
Develop Concepts/Potential Corridors	45 Days	8/20/2018	10/4/2018
Study Report	34 Days	10/8/2018	11/11/2018
Public Involvement Plan	30 Days		
Total Days	224 Days		

^{*}All days and dates are our best estimate at completion.



Next Steps

- Next meeting on either:
 - May 16
 - May 23
- Review previous meeting outcomes
- Review Scope of work, Schedule and Deliverables
- Public Involvement and Documentation



Questions?

