State Route 12 Road Stabilization and Improvements Bryce Canyon National Park Garfield County, Utah Environmental Assessment

August 2019

UDOT Project Number: F-0012(43)15 SR-12; MP 14.42-18.16 PIN: 15632







1 This page intentionally left blank.

STATE ROUTE 12 1 ROAD STABILIZATION AND IMPROVEMENTS 2 3 Bryce Canyon National Park GARFIELD COUNTY, UTAH 4 **ENVIRONMENTAL ASSESSMENT** 5 6 Submitted pursuant to 42 United States Code (USC) 4332(2)(c) and 49 USC 303 by 7 the Utah Department of Transportation (UDOT) 8 9 10 The environmental review, consultation, and other actions required by applicable federal 11 environmental laws for this project are being or have been carried out by UDOT pursuant to 12 23 USC 327 and a memorandum of understanding dated January 17, 2017, and executed by 13 the Federal Highway Administration and UDOT, the project sponsors. This project is being developed by joint National Environmental Policy Act (NEPA) lead agencies, UDOT, and the 14 15 National Park Service (NPS). 16 Ril Tyn September 27, 2019 Date of Approval Rick Torgerson, P.E. **Region Four Director Utah Department of Transportation** Tin S Mul 9/27/29 Date of Approval TeriAnne S. Newell, P.E. **Deputy Director Utah Department of Transportation** 17 18 The following persons may be contacted for additional information concerning this document: Naomi Kisen, Environmental Ryan Anderson, Linda Mazzu, Bryce Canyon Project Manager Program Manager National Park Superintendent Utah Department of Utah Department of National Park Service **Transportation** Transportation PO Box 640201 210 West 800 South PO Box 148450 Bryce, Utah 84764 Salt Lake City, Utah 84114 Richfield, Utah 84701 (435) 690-1177

(801) 965-4005

(435) 633-5095

TABLE OF CONTENTS 1 2 Chapter 1. 3 1.1 Existing Conditions - Project Location, Roadway Description, and Traffic Counts 1 4 1.2 5 1.2.1 6 1.2.2 7 1.2.3 8 1.3 9 1.3.1 10 1.3.2 Need 3 Proposed Action ______4 11 1.4 12 1.5 13 Chapter 2. Alternatives 10 2.1 14 15 2.1.1 16 2.1.2 Chapter 3. 17 Human Health and Safety 17 18 19 3.1.1 20 3.1.2 21 3.2 22 3.2.1 23 3.2.2 24 3.3 25 3.3.1 26 3.3.2 27 3.4 28 3.4.1 29 3.4.2 30 Chapter 4. General 4(f) Process 39 31 4.1 32 4.2 33 4.3 34 4.4 35 4.5 Measures to Minimize Harm.......41 36 4.6 4.7 37 38 Chapter 5. Public Comments and Agency Coordination 41 Chapter 6. 39 40

1	LIST OF APPENDICES	
2		
3	Appendix A. Mitigation Measures	
4	Appendix B. Alternatives Maps	
5	Appendix C. Agency Coordination	
6	Appendix D. Public Outreach and Engagement Report	
7	LIST OF FIGURES	
8	Figure 1-1. Proposed Project Limits.	2
9	Figure 2-1. Alternatives	15
10	Figure 3-1. Vegetation Cumulative Impact Analysis Area	19
11	Figure 3-2. Aquatic Resources Cumulative Impact Analysis Area	20
12	Figure 3-3. Vegetation Land Cover Types.	25
13	Figure 3-4. Potential Jurisdictional Waters of the United States in the Project Area	31
14	Figure 3-5. Visual Analysis Viewpoints (key observation points)	34
15	Figure 3-6. Viewpoint 1, View Facing East.	35
16	Figure 3-7. Viewpoint 2, View Facing East	35
17	Figure 3-8. Viewpoint 3, View Facing South.	36
18	Figure 3-9. Viewpoint 4, View facing North.	36
19	Figure 3-10. Viewpoint 5, View Facing North-Northeast	37
20		
21	LIST OF TABLES	
22	Table 1-1. 2017 Traffic Counts on State Route 12 from Mileposts 14.3 to 18.4	3
23	Table 1-2. Resource Impact Topics	4
24	Table 2-1. Cut and Fill Associated with the Build Alternatives	13
25	Table 3-1. Cumulative Impact Analysis Areas by Resource	18
26	Table 3-2. Impacts of the Alternatives on Human Health and Safety	
27	Table 3-3. Vegetation Communities in CIAA and the Proposed ROW	24
28	Table 3-4. Impacts of the Alternatives on Vegetation	27
29	Table 3-5. Impacts of the Alternatives on Aquatic Resources	
30	Table 3-6. Visual Analysis Viewpoints	
31	Table 3-7. Impacts of the Alternatives on Visual Resources	37
32		
ככ		

LIST OF ACRONYMS 1 2 **AADT** Average Annual Daily Traffic 3 APE area of potential effect 4 ARD aquatic resource delineation 5 **BRCA Bryce Canyon National Park** 6 CFR Code of Federal Regulations 7 cubic yard су 8 EΑ **Environmental Assessment** 9 EPA U.S. Environmental Protection Agency 10 **FHWA** Federal Highway Administration 11 ft feet 12 HED Federal Highway Easement Deed Information for Planning and Consultation 13 **IPaC** 14 KOP key observation point Migratory Bird Treaty Act 15 **MBTA** 16 mi 17 MOU memorandum of understanding 18 MP milepost 19 miles per hour mph 20 NAAQS National Ambient Air Quality Standards 21 **NEPA** National Environmental Policy Act 22 NPS **National Park Service** 23 **National Register of Historic Places** NRHP 24 NWI **National Wetlands Inventory** 25 OWJ officials with jurisdiction 26 **PBO** programmatic biological opinion 27 QCD Quitclaim Deed 28 **ROW** Right-of-way 29 SR **Utah State Route** 30 SR-12 Utah State Route 12 31 **SWReGAP** Southwest Regional Gap Analysis Project 32 TIP **Transportation Improvement Program** 33 **UCWP Utah Clean Water Partnership** 34 **UDOT Utah Department of Transportation** 35 Utah Division of Wildlife Resources **UDWR** 36 UGS **Utah Geological Survey** 37 Utah prairie dog **UPD** 38 USC **United States Code** U.S. Department of Transportation 39 **USDOT** 40 **USFWS** U.S. Fish and Wildlife Service 41 U.S. Geological Survey USGS 42 WOUS Waters of the United States 43

CHAPTER 1. PURPOSE AND NEED

1.1 Introduction

1

2

- 3 The National Park Service (NPS) and the Utah Department of Transportation (UDOT) are engaging as joint
- 4 lead agencies in an Environmental Assessment (EA) to evaluate long-term improvements along the
- 5 portion of Utah State Route 12 (SR-12) that passes through Bryce Canyon National Park (BRCA). Issues
- 6 along the stretch of SR-12 within the park include landslides and safety concerns. The EA discusses the
- 7 potential impacts of the actions proposed as part of the SR-12 Road Stabilization and Improvements
- 8 (Figure 1-1). Completion of the project would stabilize and preserve infrastructure, optimize mobility, and
- 9 improve safety along SR-12 through BRCA.

1.2 Existing Conditions - Project Location, Roadway Description, and Traffic Counts

12 1.2.1 Project Location

- 13 The proposed project is on a 3.74-mile (mi) section of SR-12 between Milepost (MP) 14.42 and MP 18.16
- in BRCA, Garfield County, Utah. The project area is approximately 172 acres and is defined as all areas of
- long-term and temporary project surface disturbance. The project area is located in Sections 8, 9, 15, 16,
- 16 21, and 22, Township 36 South, Range 3 West, Salt Lake Baseline and Meridian on the Bryce Canyon and
- 17 Tropic Canyon 7.5-minute U.S. Geological Survey (USGS) quadrangles.
- 18 The project is listed in the Final Statewide Transportation Improvement Program (TIP) for 2019–2024,
- 19 approved on October 1, 2018 (UDOT 2018b). The project would be funded 12.5% (\$1,017,095) by the
- 20 State and 87.5% (\$7,132,095) federally. The estimated construction cost of the proposed project is
- 21 \$8,150,000.

22 1.2.2 Roadway Description

- 23 Prior to November 2, 1960, the State of Utah held an easement for a 66-foot (ft)-wide right-of-way (ROW)
- for SR-12 through BRCA. Through a Quitclaim Deed (QCD) recorded on November 2, 1960, at Book 118-
- 25 Page 378 (hereafter the Nov 1960 QCD), the State conveyed all of its interest in the 66-ft-wide ROW to
- 26 the NPS subject to certain conditions, including the retention of the right to maintain the roadway. While
- 27 the State did not retain a formal easement, the roadway is managed as a state highway.
- 28 The existing SR-12 roadway is a two-lane, undivided highway, with 12-ft-wide travel lanes and varying
- 29 paved shoulders. Shoulders are typically 2 to 5 ft wide in the project area, with one stretch that is less
- 30 than 2 ft wide and small stretches that are 5 to 10 ft wide or wider. Shoulders adjacent to the Mossy Cave
- 31 parking area (MP 17.5) are typically greater than 10 ft wide, with small stretches that are 2 to 5 ft wide,
- and one stretch that is 5 to 10 ft wide.
- 33 SR-12 is a National Scenic Byway and is a critical transportation corridor between the towns of Tropic and
- 34 Bryce, as well as for BRCA. It is also a critical emergency access and popular route for tourists visiting BRCA
- 35 and other nearby recreation areas. SR-12 travels through varying terrain that ranges from the flat plateau
- 36 near Bryce City to a steep and winding downgrade to Tropic.

37 1.2.3 Traffic Counts

- 38 In 2017, more than 2.5 million people visited BRCA (NPS 2019a). In 2018, the traffic count of visitors
- 39 entering the main entrance ranged from 12,661 in January to 86,940 in July (NPS 2019b). To better
- 40 evaluate the traffic counts on SR-12, the Average Annual Daily Traffic (AADT) is used. The AADT is the
- 41 average volume of traffic for the average 1-day (24-hour) period during a data reporting year at a specific
- 42 location or specific segment of road. The AADT is projected to increase to 4,122 in 2036 (UDOT 2018a).
- 43 More recent SR-12 traffic counts from 2017 are shown in Table 1-1.

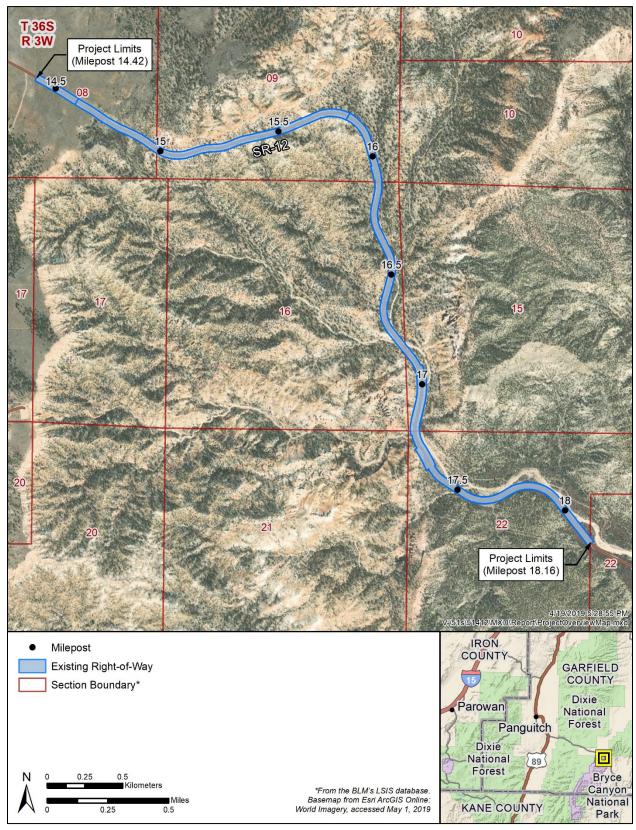


Figure 1-1. Proposed Project Limits.

Table 1-1. 2017 Traffic Counts on State Route 12 from Mileposts 14.3 to 18.4

SR-12 Milepost	Number of Vehicles in 2017					
	Westbound	Eastbound	Combined			
14.3	1,248	1,552	2,800			
14.8	1,255	1,526	2,781			
15.4	1,244	1,531	2,775			
16.3	1,240	1,538	2,778			
17.5	1,141	1,452	2,593			
18.4	1,113	1,437	2,550			

Source: UDOT (2017b).

Note: Mossy Cave parking area is near MP 17.5.

1.3 Purpose and Need

1.3.1 Purpose

The purpose of the project is to ensure long-term road stabilization near the 2017 landslide area, preserve infrastructure, and improve traffic mobility and safety along the existing SR-12 by providing a transportation corridor that improves access for vehicles, bicyclists, and pedestrians. The purpose is also to formally define the transportation corridor within BRCA for a permanent transportation easement for SR-12 under 23 Code of Federal Regulations (CFR) 710.601 and under the NPS Director's Order #87D (NPS 2000) and Federal Highway Easement Deed (HED) process.

1.3.2 Need

SR-12 has a history of landslide activity. In summer 2015, maintenance crews constructed a geogrid-reinforced deep patch to stabilize the roadway. In 2016, 250,000 cubic yards (cy) of compacted embankment was placed to establish a 2H:1V slope to act as a toe buttress to prevent future landslides. However, in February 2017, a deep-seated landslide movement occurred, forming a head scarp that daylighted in the bottom of the embankment, and landslide displacements were observed up to approximately 1,000 ft downslope. An approximately 200-ft-long section of the entire eastbound lane was lost, and a 50-ft-tall head scarp followed the SR-12 centerline.

A geophysical survey consisting of three seismic refraction surveys and a site exploration (including the excavation of an exploration trench and test pits) at the location of the landslide were then conducted. Based on the data from these studies, emergency slope stabilization was performed (Phase I). The Phase I emergency slope stabilization was limited in scope to stabilizing the over-steepened remaining portion of the SR-12 embankment and restoring two-way traffic. The Phase I construction included a 50-ft tall by 250-ft-long soil nail wall to stabilize the SR-12 roadway. The soil nail wall was finished with shotcrete. Temporary two-way traffic was restored with reduced speeds and rough grading was performed to get the area south of the roadway to drain. Phase I also included an evaluation of the geological and geotechnical hazards at this location, including rockfall hazard and geotechnical stability. Although the landslide area has undergone temporary repair (Phase I), a more permanent solution is needed to address the water that saturates the soils beneath the highway, which caused the collapse of the embankment.

There are currently safety issues on the existing SR-12 roadway, which serves as a critical emergency access and popular route for tourists visiting BRCA and other nearby recreation areas. Issues include speed differentials, congestion, limited visibility and substandard shoulders. SR-12 has the potential for further deterioration, increasing safety concerns, and more congestion as traffic demands and visitor use rises, resulting in decreases in capacity, mobility, and operational efficiency.

Additionally, the parking area for the Mossy Cave trailhead, located at the bottom of the steep grade, requires vehicles entering the area to reduce speed inside travel lanes. Vehicles exiting the parking area are

- required to merge into traffic traveling at the posted highway speed limit of 50 miles per hour (mph). Both conditions result in traffic congestion and unsafe traffic movements at the Mossy Cave trailhead.
- 3 Furthermore, the boundaries of the SR-12 road maintenance responsibilities, established in a 1959
- 4 memorandum of understanding (MOU) and the Nov 1960 QCD, through BRCA between MPs 14.42 and
- 5 18.16, do not match the existing road alignment, limiting UDOT's ability to maintain and improve
- 6 infrastructure. It is proposed that a Title 23 easement be obtained on the entire length of SR-12 through
- 7 BRCA. This will include providing an updated legal description and map of the existing highway alignment
- 8 and the proposed highway expansion, with an updated ROW through the required HED process.

1.4 Proposed Action

9

14

20

21

22

23

- 10 The proposed SR-12 highway improvements would provide a long-term stabilization solution to recurring
- 11 road instability and associated human safety concerns as well as provide additional safety and mobility
- 12 improvements by widening lanes and shoulders and providing for passing lanes. The Proposed Action
- would also include a Title 23 easement for a transportation ROW.

1.5 Resource Topics

- 15 Table 1-2 lists potential resource topics and provides the rationale for 1) a determination that there would
- be no impacts on the resource (dismissed), 2) a determination that there would be potential impacts but
- 17 not at a level that warrants further detailed analysis in the EA (dismissed with mitigation), or 3) a
- 18 determination that there would be potential impacts that warrant more detailed analysis in the EA
- 19 (analyzed). Impacts are classified as follows:
 - Temporary: up to 6 months during the construction period
 - Short term: often quickly reversible and associated with a specific event, and lasting 1 to 5 years
 - Long term: when the duration of impacts occurs after the construction and persists longer than 5 years

24 Table 1-2. Resource Impact Topics

Resource	Determination/ Potential for Impact	Rationale for Determination/Potential Issues and Impacts
Air quality	Dismiss	The project is listed in the Final Statewide Transportation Improvement Program (TIP) for 2019–2024, approved on October 1, 2018 (UDOT 2018b). In addition, Garfield County is in attainment with the National Ambient Air Quality Standards (NAAQS), according to the U.S. Environmental Protection Agency's (EPA's) Green Book (EPA 2018a) and the Utah Division of Air Quality. The project would be exempt from the requirement to determine conformity under 40 CFR 93.126 because it is listed in the Statewide TIP and would not result in new or continuing violations of the NAAQS. Construction activities would cause some temporary and localized dust and vehicle greenhouse gas emissions in the immediate area of SR-12; however, these emissions would not be of a quantity or duration to impact the overall air quality of BRCA or visibility for park visitors.
Community impacts	Dismiss	The project would not result in the displacement of residences or businesses because there are none in or near the project area. The project would improve overall public safety by ensuring the long-term road stability of SR-12 and reducing congestion. Highway users and BRCA visitors would experience inconveniences from temporary traffic delays on SR-12 during construction activities, but there would be no long-term delays or disruptions to community cohesion.

Resource	Determination/ Potential for Impact	Rationale for Determination/Potential Issues and Impacts
Cultural resources	Dismiss	Historic properties are cultural resources included in or eligible for the National Register of Historic Places (NRHP).
		A Class III cultural resources survey of the project area was completed in 2017 (Transcon Environmental [Transcon] 2018a). In all, seven archaeological sites (six previously recorded and one newly recorded) were identified in the area of potential effect (APE). The APE for the cultural resources survey was 2.9 mi long and was from MP 14.6 to MP 17.5. The width of the APE varied from 200 to 400 ft on either side of SR-12. To account for modifications in project design, an additional 0.8 mi along SR-12 (with similar widths) was also surveyed. Three of the seven sites are considered eligible for the NRHP: the Tropic Canal, the Tropic Ditch diversion dam, and a historic rock overhang and soil stain (Transcon 2018a). Because no project activities would occur in or near the sites, no historic properties would be affected, and it was not necessary to consider mitigation measures under the National Historic Preservation Act. Although unidentified cultural resources could be encountered during construction, these resources might not be intact and likely would have been affected by the initial creation of SR-12. Tribal consultation was conducted (see Chapter 5). No ethnographic resources were identified during this consultation. For the above reasons, this topic was dismissed from detailed analysis in this EA.
Economics	Dismiss	The project would not result in the displacement of residences or businesses because there are none in or near the project area. Construction activities would not require local employment at a quantity that would create a long-term or noticeable change in community unemployment levels or housing needs. Indirect, beneficial impacts to the local economy could occur if goods and services needed for construction are purchased in the area. The project would not affect the tax base or change property values because it would occur inside a national park.
Environmental justice	Dismiss	According to the EPA's environmental justice screening and mapping tool, the project area is in census block group 490170004002, which includes towns such as Bryce Canyon City, Tropic, Cannonville, and Antimony. The block group has a minority population of 8%, which is below the state and federal averages of 21% and 38%, respectively. The block group has a low-income population of 30%, which is below the state and federal averages of 31% and 34%, respectively (EPA 2018b). Because project construction would be temporary and occur only near SR-12 in BRCA, it would not result in disproportionately high and adverse human health or environmental effects on minority or low-income populations. Once complete, the project would improve overall safety by ensuring the long-term road stability of SR-12 and reducing congestion.
Farmlands	Dismiss	According to the Natural Resources Conservation Service Soil Survey Geographic Database, there is an area designated "prime farmland if irrigated" in and adjacent to the west end of the project area (U.S. Department of Agriculture, Natural Resources Conservation Service 2018). However, this area is already contained in the boundaries of BRCA and is not currently being used as farmland within the national park. The project would not change the current land use of this area. Title 17 of the Utah State Code Chapter 41 was enacted by the State of Utah to protect agricultural lands placed in agriculture protection areas from zoning changes, nuisances, and unreasonable restrictions on farm structures and farming activities. The land must currently be used for agriculture production. There are no designated Agriculture Protection Areas within BRCA; therefore, farmlands are not evaluated in this EA.
Floodplains	Dismiss	There are no mapped Federal Emergency Management Agency floodplains in the project area.

Resource	Determination/ Potential for Impact	Rationale for Determination/Potential Issues and Impacts
Hazardous materials and hazardous waste sites	Dismiss	According to the Utah Environmental Interactive Map, there are no hazardous waste sites present within, or adjacent to, the proposed ROW limits (Utah Department of Environmental Quality 2018). This map review includes sites such as underground storage tanks, leaking underground storage tanks, oil and gas wells, brownfields, Superfund (i.e., Comprehensive Environmental Response, Compensation, and Liability Act) sites, dry cleaner facilities, facilities that generate hazardous waste and used oil, and hazardous materials incidents.
Human health and safety	Analyzed	There are currently safety issues on SR-12, including speed differentials, congestion, limited visibility, and substandard shoulders. The completion of the project would reduce or eliminate many of these safety concerns.
		During construction activities, safety may be an issue for visitors, bicyclists, and commuters on this section of SR-12. Human health and safety are retained for analysis in Chapter 3.
Indian trust resources	Dismiss	There are no Indian trust resources in the project area.
Land use	Dismiss	The project area is in BRCA, which is federally owned land that must be managed as a national park by law. The project would not change current land use.
Night skies	Dismiss with mitigation	Bryce Canyon National Park's Foundation Document (NPS 2014) identifies night skies as a fundamental resource and core value. All lights would be shielded and would be pointed downward (directional) toward the ground. Therefore, additional light would be confined to the construction zone, would last up to 6 months, and would not have any long-term impacts on the night sky.
Noise/natural sounds	Dismiss	This project does not qualify as a Type I (23 CFR 772) project because it is not new highway construction or existing highway construction that alters the horizontal or vertical alignment or increases the number of through-traffic or auxiliary lanes. Because it is not a Type 1 project, mitigation under 23 CFR 772 was not considered for this project. Construction activities would cause some noise in the immediate area of SR-12; however, the noise would not be of a level or duration to impact the overall natural quiet of BRCA for park visitors. Vehicle noise is typically present in and around the project area from SR-12. Noise from construction activities would add to the background vehicle noise temporarily and could be noticed by park visitors in the immediate area. Although construction activities could cause some temporary and localized sound impacts, this should not impact the overall natural quiet of the park. Construction activities would follow local noise ordinances and UDOT 2017 Standard Specifications (UDOT 2017a).
Paleontological resources	Dismiss with mitigation	The project area is in a Potential Fossil Yield Classification system Class 4 (high potential to contain fossils) area, and numerous paleontological localities consisting of vertebrate and invertebrate fossils have been recorded near the project area (Transcon 2018a). In accordance with the 2010 Memorandum of Understanding (MOU) between the UDOT and the Utah Geological Survey (UGS), paleontological survey or monitoring will be conducted of the Wahweap Formation between milepost 14.8 to 15.5 of SR-12 prior to construction. If it's determined there is potential to impact significant paleontological specimens, UDOT will consult with UGS to seek ways to avoid, minimize, or mitigate the impacts as described in the MOU. This could include mitigation by collection or excavation if determined appropriate.
ROW/ relocations	Dismiss	No business or residential relocations would be caused by the project.
Section 4(f) and 6(f) resources	4(f) resources: analyzed 6(f) resources: dismiss	The project would update the legal description of the SR-12 ROW through BRCA per the 23 CFR 710.601 process and the HED process. BRCA is a potential Section 4(f) property as defined in 23 CFR 774; the project proposes to incorporate a portion of BRCA into a transportation facility. Section 4(f) is retained for further analysis in Chapter 4. The project would not impact or result in the permanent conversion of outdoor recreational property

Resource	Determination/ Potential for Impact	Rationale for Determination/Potential Issues and Impacts		
		acquired with Land and Water Conservation Fund assistance; therefore, no Section 6(f) resources would be affected.		
Soils and geology	Dismiss with mitigation	The project would reduce soil instability caused by nearby underground springs. Full depth pavement reconstruction through the previous landslide area would occur, and the highway would be widened. A long-term geotechnical or structural improvement solution to ensure the slope's stability in the landslide area would be developed, along with drainage solutions. These activities would impact Wahweep Formation and Claron Formation Pink Limestone Member (Tcp) formations. The Tcp formation includes limestone that forms fluted cliffs, columns, hoodoos, and spires, as well as steep slopes (Gerhart Cole 2017). These fine-grained sandstone, siltstone, and shale soils would be removed under Alternative 1 (253,000 cubic yards) and Alternative 2 (117,000 cubic yards) where upslope soil and a rock wall may be cut (Table 2-1). Because no project activities would occur near prominent rock features such as hoodoos, and the existing geologic features have been affected by the initial creation of SR-12, no adverse impacts to soils and geology would occur under the Proposed Action. The construction activities could contribute to temporary erosion of surface soils during construction; therefore, mitigation measures (Appendix A) would be implemented to limit soil erosion, which would potentially impact resources such as Waters of the United States (WOUS) (see Chapter 3 for additional detail).		
Transportation (including pedestrian and bicyclist issues)	Analyzed under Human Health and Safety	The project would preserve infrastructure and improve mobility along the existing SR-12 by providing a modified transportation corridor that improves mobility for vehicles, bicyclists, and pedestrians. There would be no change in existing traffic circulation; however, it would include widening the existing highway, a westbound passing lane extension, and the addition of 5-ft-wide bicycle lanes in the eastbound and westbound directions, which would impact transportation. This is discussed in the Human Health and Safety section in Chapter 3.		
Vegetation: common	Analyzed	Surface disturbance from project activities would potentially disturb, damage, or destroy vegetation. Vegetation is retained for analysis in Chapter 3.		
Vegetation: federally listed plant species	Dismiss	The U.S. Fish and Wildlife Service's (USFWS's) Information for Planning and Consultation (IPaC) tool indicates that Jones cycladenia (<i>Cycladenia humilis</i> var. <i>jonesii</i>) and Ute ladies'-tresses (<i>Spiranthes diluvialis</i>) are the only federally listed plant species with the potential to occur in or near the survey area (Transcon 2018b). Consultation with BRCA resource management specialists and further analysis of habitat requirements and known habitat ranges concluded that Jones cycladenia (a threatened species) does not have potentially suitable habitat in the project area (Transcon 2018b). In coordination with BRCA, a habitat suitability reconnaissance for Ute ladies'-tresses was conducted in 2018 by Transcon and the NPS along streambeds in the project area near Mossy Cave. The reconnaissance found no suitable Ute ladies'-tresses habitat in the survey		
Vegetation: BCRA-listed plant species	Dismiss with mitigation	area (Transcon 2018b). Based on a desktop analysis, consultation, and field surveys, one suspected BRCA plant species of concern was identified in the project area during field surveys: yellow-white catseye (<i>Cryptantha ochroleuca</i>). This potential population occurs outside the area where direct surface disturbance would occur. NPS resource management specialists have recommended that this population be revisited during the next flowering season to confirm identification. If this plant species is confirmed as yellow-white catseye, a mitigation measure would be implemented to fence off the occurrence to ensure that it is not disturbed by construction activities. Based on the implementation of mitigation measures, no direct impacts to special-status plant species would occur under the Proposed Action.		

Resource	Determination/ Potential for Impact	Rationale for Determination/Potential Issues and Impacts
Visitor use and experience	Dismiss with mitigation	Temporary traffic delays and construction dust and noise may occur on SR-12 and near the Mossy Cave trailhead during project construction. This could impact the visitor experience in these areas on a temporary basis but would not prevent any visitor access to trailheads or viewpoints. In addition, a viewshed wayside exhibit and pull-out would be closed during construction, which would temporarily reduce some of the educational material available to visitors. In the long term, the visitor experience at Mossy Cave and access to the Mossy Cave trailhead would be improved. Information that would describe impacts to visitor health and safety is provided in the Human Health and Safety and Visual Resources sections in Chapter 3.
Visual resources	Analyzed	SR-12 widening and stabilization would impact the natural viewshed by cutting rock wall, filling downslope, and creating more paved surfaces. During construction, an existing wayside exhibit and pull-out would be closed. Visual resources are retained for analysis in Chapter 3.
Water quality and water quantity	Dismiss with mitigation	The study area (encompassing the project area and approximately 200 to 300 feet outside the project area) contains nine aquatic features discussed in further detail in Chapter 3. The project would maintain the existing hydraulic cross conveyance of water by replacing and/or extending the existing cross culverts. There are no groundwater aquifers in the project area that have been classified by the Utah Ground Water Quality Protection Program; therefore, no impacts to groundwater recharge would occur in this type of aquifer. Construction activities could cause a temporary increase in stormwater runoff, which has the potential to affect surface water quality. Project design would require the implementation of drainage solutions for SR-12 in the landslide area, which would reduce erosion and sedimentation impacts on surface water quality from stormwater by capturing and conveying its flow and reducing erosion and flooding on adjacent lands. These drainage solutions would help maintain the good condition status of water quality in BRCA and would prevent additional pollutants from harming the Tropic Ditch and the Paria River. As part of the requirements of the permit, the contractor would be required to develop and implement a stormwater pollution prevention plan. Given the above, the project would not impact surface water or groundwater flow or quantity and would not impact drinking water supplies or distribution systems. Therefore, water quality and water quantity are not evaluated further in this EA.
Aquatic resources	Analyzed	No wetlands were identified in the project area (Transcon 2018c). Eight intermittent streams and one perennial stream were identified in the study area as potential jurisdictional WOUS (Transcon 2018c); these are analyzed in the Aquatic Resources section of Chapter 3.
Wild and Scenic Rivers	Dismiss	There are no designated Wild and Scenic Rivers in or adjacent to the project area.
Wilderness	Dismiss	There is no designated wilderness in the project area (NPS 2011b). BRCA-recommended wilderness is located north of the project area, and an area of proposed wilderness on BLM lands (outside BRCA) is located directly south of the eastern end of SR-12. When visitors hike the cliff tops in the BRCA-recommended wilderness area or visitors are present in the proposed BLM wilderness near SR-12 during project construction, their experience could be affected by temporary noise, dust, and visual impacts from project construction activities that would cease once construction is complete. Furthermore, project construction would occur in and adjacent to a highway corridor that already presents noise and visual impacts to nearby recreationists; therefore, the potential temporary construction impacts would not result in long-term impacts to the wilderness character of the area.

Resource	Determination/ Potential for	Rationale for Determination/Potential Issues and Impacts
Wildlife and wildlife habitat (including special-status species)	Impact Dismiss with mitigation	Construction activities may disturb common wildlife (e.g., mice, squirrels, birds) and their habitat through dust, noise, human activity, and vibrations. Project-related impacts (increased noise, dust, and human presence) to these species would be temporary (lasting through construction) and further limited through implementation of the mitigation measures (see Appendix A). In addition, this type of wildlife is characteristic of this ecosystem and is abundant; therefore, species populations would not be adversely affected. Utah prairie dog (<i>Cynomys parvidens</i>) (threatened) was identified as having potentially suitable habitat in the project area. As stated in the 2018 Biological Summary Report (Transcon 2018b), coordination between UDOT, BRCA, the NPS, and the USFWS determined this project falls within the action area defined in the Final Programmatic Biological Opinion for the Utah Department of Transportation (UDOT) Highway Preservation and Improvement Program (PBO) (USFWS 2013). The course of action regarding Utah prairie dog (UPD) followed the requirements outlined in the PBO (USFWS 2013) and in the UDOT Utah Prairie Dog Surveying, Monitoring, and Reporting Protocol (UDOT 2013). Coordination between Transcon, UDOT, and the Utah Division of Wildlife Resources (UDWR) confirmed that because there is no mapped UPD habitat within 0.25 mi of the project area, no surveys would be required (USFWS 2013). Because no Project activities would occur in or near the suitable habitat for UPD, there would be no impacts to UPD. The project takes place within the Parker Mountain/Emery Sage-grouse Management Area, although only one-tenth of a mile (MP 14.6 to MP 14.7) of the proposed project takes place within suitable habitat for sage-grouse. The nearest recorded greater sage-grouse lek is located approximately 2.8 miles northwest of MP 14.6. The presence of potentially suitable greater sage-grouse habitat was identified within the sagebrush grassland habitat at the northwestern end of the project area, where a variety of

Resource	Determination/ Potential for Impact	Rationale for Determination/Potential Issues and Impacts
Migratory Bird Treaty Act (MBTA), Bald and Golden Eagle Protection Act	Dismiss with mitigation	Suitable habitat for migratory birds was identified throughout the project area (Transcon 2018b). Three MBTA-protected species have the potential to occur in the project area: ferruginous hawk (<i>Buteo regalis</i>), northern goshawk (<i>Accipiter gentilis</i>), and burrowing owl (<i>Athene cunicularia</i>). No raptor nests were observed within 0.5 mi of the project area (Transcon 2018b). Impacts to migratory birds and their habitat would include increased noise, dust, human activity, and the removal of vegetation and soils that provide nesting or foraging habitat for ferruginous hawk and northern goshawk. The loss of this suitable habitat by project construction would be inconsequential because there is extensive suitable habitat for both the ferruginous hawk and northern goshawk outside of the project area. Burrowing owls use active or historic prairie dog colonies. Because no colonies are in the project area, there is no suitable nesting and foraging habitat for burrowing owls. In addition, no project activities would occur in or near suitable habitat for burrowing owls, and no burrowing owls were observed during field visits. For these reasons, there would be no impacts on burrowing owl. If raptor nests are identified within the project area, the contractor will coordinate with NPS and UDOT biologists to avoid take of MBTA-protected species. See Appendix A for further mitigation measures. Lands surrounding the project area may serve as suitable foraging habitat for golden eagles (<i>Aquila chrysaetos</i>) and migrating and wintering habitat for bald eagles (<i>Haliaeetus leucocephalus</i>). Suitable foraging habitat for golden eagles and golden eagle nests could occur within 0.5 mi of the project area. However, no bald eagles, golden eagles, or potential eagle nests were observed during field surveys, and UNHP does not have records of occurrence for bald or golden eagles within 2 miles of the project area (Transcon 2018b). Based on the abundance of habitat in the ecosystem and implementation of mitigation measures, golden eagles

CHAPTER 2. ALTERNATIVES

- 2 This chapter describes two Proposed Action build alternatives that were developed and evaluated for the
- 3 SR-12 Road Stabilization and Improvements, Phase II and III, as well as the No Action alternative.

4 2.1 Range of Alternatives

1

14

- 5 Two build alternatives considered in this EA meet the project purpose and need. The No Action alternative
- 6 is also considered and analyzed to provide a baseline against which to compare the impacts of the build
- 7 alternatives. No other alternatives were identified that meet the project purpose and need.

8 2.1.1 No Action Alternative

- 9 The No Action alternative would maintain the current road configuration of SR-12 between MPs 14.6 and
- 10 15.8 in Garfield County, Utah. The existing facility is a two-lane, undivided highway, with 12-ft-wide travel
- 11 lanes and varying paved shoulders. The existing total occupied roadway footprint width for SR-12 is
- approximately 48 ft as currently constructed (i.e., the roadway footprint). There would be no change to
- the existing ROW under the No Action alternative (see Appendix B).

2.1.2 Build Alternatives

- 15 UDOT is proposing SR-12 highway improvements that would provide a long-term solution to recurring
- 16 road instability and associated human safety concerns as well as infrastructure and environmental
- 17 resources protection. The two build alternatives described below would be phased (Phase II and Phase III)
- as funding becomes available and based on priorities (see Appendix B and Figure 2-1).

- 1 Both build alternatives being considered meet the project's purpose and need to preserve infrastructure
- 2 and to improve traffic mobility and safety along the existing SR-12 by providing a transportation corridor
- 3 that improves access for vehicles, bicyclists, and pedestrians. Phase II build alternatives are proposed
- 4 between MPs 14.6 and 15.8 in order to implement a long-term slope stabilization method for the landslide
- 5 area near MP 14.8. Phase III of the proposed project improvements would include additional safety
- 6 improvements from MP 15.8 to MP 17.5.
- 7 Both build alternatives would involve establishing a new ROW through the Title 23 easement and HED
- 8 process. This would be conducted on the entire length of SR-12 through BRCA, and would include
- 9 providing an updated legal description and map of the existing highway alignment and the proposed
- 10 highway expansion.

20

28

29

30

32

33

34

35

36

37

38

39

40

41

42

43

44

45

- 11 Preliminary estimates suggest a 3-month design schedule and an approximately 6-month construction
- schedule. The overall construction schedule is estimated to begin in late fall/early winter 2019, with
- completion by summer 2020. Construction and earth-moving equipment would include excavators,
- scrapers, dump trucks, side dumps, road graders, and dozers for both build alternatives. In addition,
- drainage features for both build alternatives would be the same and involve maintaining the existing
- hydraulic cross conveyance of water by replacing and/or extending the existing cross culverts, inlets, and
- drainage structures. The project would improve the existing soil pail wall by providing a soil buttress with
- drainage structures. The project would improve the existing soil nail wall by providing a soil buttress with
- supplemental soil nails and provide new French drains at the top and toe of the existing soil nail wall. The new drainage system is proposed to be constructed along the entire length of the existing wall.
 - 2.1.2.1 ALTERNATIVE 1: FULL RECONSTRUCTION WITH ROADWAY WIDENING WESTBOUND
- 21 (NORTH)
- Alternative 1 would widen to the north, which would require cut slopes. This alternative would consist of
- three 12-ft-wide travel lanes and a 5-ft-wide bicycle lane on either side of the travel lanes with 1-ft-wide
- shoulders. The typical roadway width would be 48 ft. Near MP 14.8, there would be a modification in
- design, which would include shoulders varying from 1 to 3 ft wide, with a jersey barrier located on the
- 26 westbound travel lane, resulting in a 54-ft-wide roadway footprint (see Appendix B).
- 27 Alternative 1 includes the following elements:
 - Provide a long-term geotechnical and/or structural improvement solution that ensures the slope's stability within the landslide area (Phase II). A stability berm concept is under design but is anticipated to include a soil nail wall with a 2:1 slope ratio. Proposed cut slopes (see Table 2-1) would
- occur between MP 14.6 and MP 15.7.
 - Provide drainage solutions that reroute both surface and subsurface drainage away from the landslide area (Phase II). These include a French drain and drainage system with collection pipes to capture water migrating through the slope. Culvert extensions are estimated to be between 20 ft to 40 ft. Outlets of these extended culverts would include energy dissipation measures, including riprap, inlets, and drainage structures. The existing outfall from the soil nail wall exits into a boulder field southeast beyond the extent of the wall. The aforementioned soil nail wall includes internal drains with connection pipes. This wall would include internal drains with collection pipes to capture water migrating through the slope. These drains would most likely use the same drainage as the existing wall (new French drains at the top and toe of the proposed soil nail wall improvements). A French drain is a trench filled with gravel or rock or containing a perforated pipe that redirects surface water and groundwater away from an area.
 - Perform full depth pavement reconstruction through the landslide area from approximately MP 14.6 to MP 14.9 to address the pavement damaged during the 2017 landslide (Phase II).
 - Widen the highway to include three 12-ft-wide travel lanes along SR-12 between MPs 14.6 and 15.8 to accommodate a westbound passing lane extension to meet current travel demand (Phase II).

- Relocate, within the roadway footprint, the fiber-optic line owned by South Central Utah Telephone
 Association at various locations between MPs 14.6 and 15.8 (Phase II).
 - Widen the highway to accommodate the addition of 5-ft-wide bicycle lanes in the eastbound and westbound directions to facilitate bicycle traffic (Phases II and III). These bike lanes would be provided on both sides of the roadway from MP 14.65 to MP 15.7. The eastbound bike lane would continue from MP 15.8 to MP 17.4. The bike lane westbound would be provided from MP 16.05 to MP 17.4.
- Improve safety (reduce congestion and improve mobility for vehicles, bicyclists, and pedestrians)
 throughout the project corridor by providing signing, striping, and other roadside safety
 improvements such as concrete barriers and guardrails that accompany the previously mentioned
 improvements (Phases II and III).
- Formally define the ROW of SR-12 through BRCA (Phase II).
- Mossy Cave Bridge may need to be widened during Phase III; however, no final determination has
 been made, and future planning and compliance would be completed as necessary through a
 separate process.
- Provide a 12-ft-wide westbound turn lane and an additional eastbound merge lane at the Mossy Cave trailhead (MP 17.2) to increase visitor safety and mobility (Phase III).

2.1.2.2 ALTERNATIVE 2 (PROPOSED ACTION AND PREFERRED): FULL RECONSTRUCTION WITH ROADWAY WIDENING EASTBOUND (SOUTH)

- Alternative 2 would be the same as Alternative 1 but would primarily widen to the south, which would require fill slopes (see Appendix B). Modifications in design as a result of the proposed fill slope are as
- 22 follows:

18

19

3

4

5

6

7

- Near MP 14.8 would include a guard rail on the westbound travel lane
- Installation of a concrete barrier at MP 14.75
- Guardrail between MPs 14.6 and 14.75
- Guardrail between MP 14.85 and MP 15.4
- 27 This alternative would result in a 51-ft-wide roadway footprint. Additional differences between
- 28 Alternatives 1 and 2 are listed in Table 2-1.

29 **2.1.2.3 CONSTRUCTION REQUIREMENTS FOR BUILD ALTERNATIVES**

- 30 Construction requirements for the build alternatives are provided in Table 2-1, and the proposed footprint
- of disturbance for both build alternatives is provided in Figure 2-1.

1 Table 2-1. Cut and Fill Associated with the Build Alternatives

Description	Alternative 1	Alternative 2	Description
Footprint	Acres	Acres	
Area disturbed	13.4	14.8	Existing edge of pavement to fill and cut lines
Excavation	Cubic Yard	Cubic Yard	
Cut volume	253,000	117,000	<u>Alternative 1</u> - 50% of cut volume is rock excavation; length of cut: 6,560 ft
			Cut depth: 0 to 175 ft
			Cut width: 0 to 240 ft
			Alternative 2 - 20% of cut volume is rock excavation; length of cut: 4,250 ft
			Cut depth: 0 to 100 ft
			Cut width: 0 to 160 ft
			Note: Cut means on-site material excavated during construction of roadway.
Fill volume	16,100	93,000	Alternative 1 - Length of fill: 780 ft
			Fill Depth: 0 to 60 ft
			Fill Width: 0 to 125 ft
			Alternative 2 - Length of fill: 3,200 ft
			Fill depth: 0 to 100 ft
			Fill width: 0 to 200 ft
			Note: Fill means on-site or borrow material placed during
			construction of the roadway.
Embankment/ Borrow	Source	Source	
Embankment / borrow			Alternative 1 - 16,100 cy of embankment from on-site source and/or commercial borrow source.
			Alternative 2 - 93,000 cy of embankment from on-site source
			and/or commercial borrow source.
Right-of-Way	Square Foot	Square Foot	
ROW	3,810,000	3,860,000	Alternative 1 - Proposed ROW width varies from 150 to 300 ft.
			Alternative 2 - Proposed ROW width varies from 150 to 200 ft.
Drainage Features			
Drainage features			Alternative 1 - The project would maintain the existing hydraulic cross conveyance of water by replacing and/or extending the existing cross culverts, inlets, and drainage
			structures. The project would improve the existing drainage
			and provide new French drains at the top and toe of the
			proposed soil nail wall improvements.
			Alternative 2 - Same as Alternative 1.
Equipment			
Equipment			Alternative 1 - Construction and earth-moving equipment
			would include excavators, scrapers, dump trucks/side dumps,
			road graders, dozers, etc.
			Alternative 2 - Same as Alternative 1.

This page intentionally left blank.

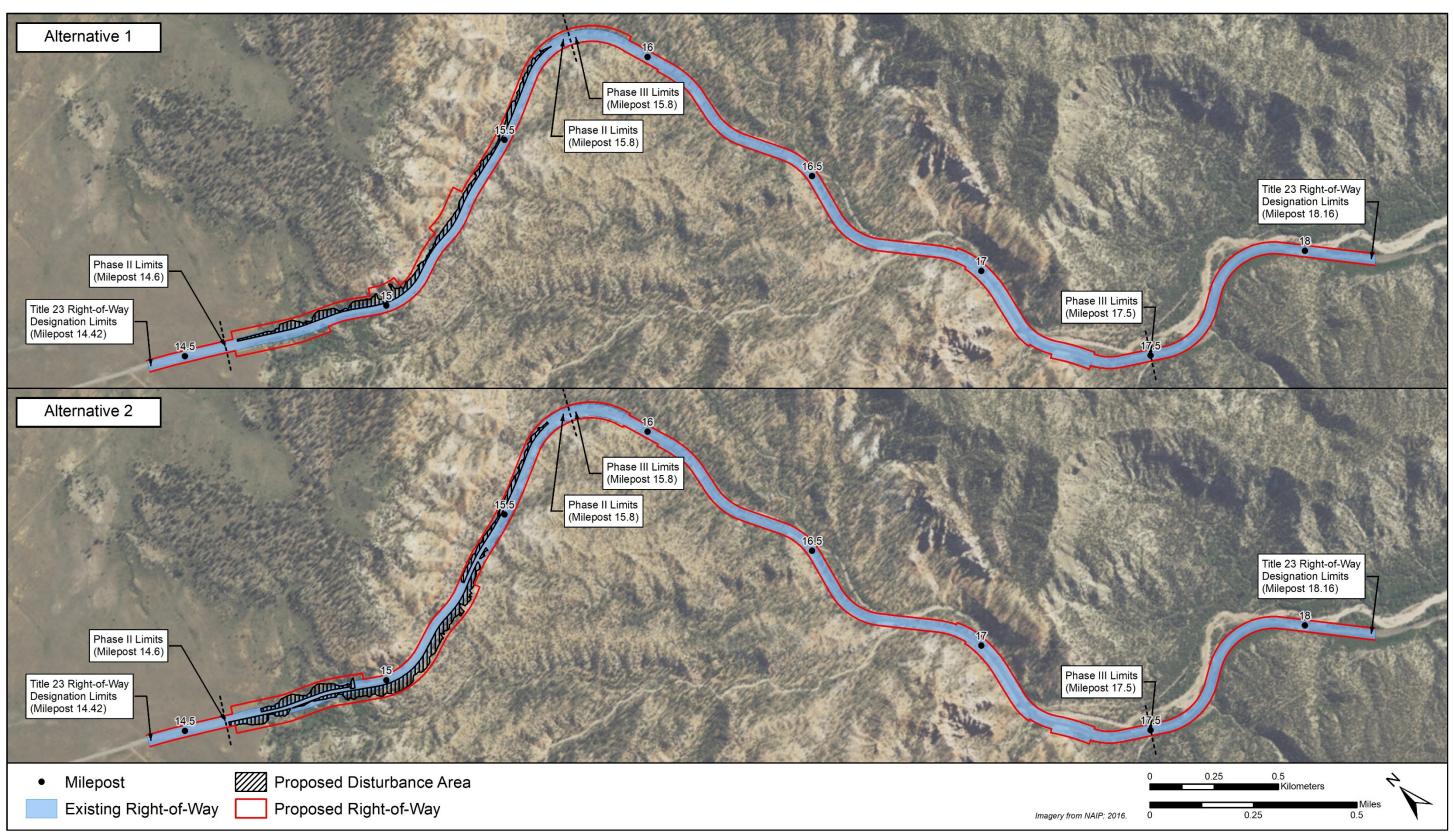


Figure 2-1. Alternatives.

1 This page intentionally left blank.

AFFECTED ENVIRONMENT AND ENVIRONMENTAL CHAPTER 3. CONSEQUENCES

This chapter analyzes the potential environmental consequences, or impacts, that would occur as a result of implementing the proposed project. Resources analyzed in this chapter include human health and safety, common vegetation, aquatic resources, and visual resources. Effects can be classified as follows:

- Direct: An effect that is caused by an action and occurs in the same time and place.
- Indirect: An effect that is caused by an action but is later in time or farther removed in distance but is still reasonably foreseeable.
- Cumulative: An impact on the environment which results from the incremental impact of the action when added to other past, present, and reasonably foreseeable future actions.

Direct, indirect, and cumulative effects are analyzed for each resource topic carried forward. Cumulative impacts are considered for both the No Action alternative and action alternatives.

Cumulative impacts were determined by combining the impacts of each alternative with other past, present, and reasonably foreseeable future actions; therefore, it is necessary to identify other ongoing or reasonably foreseeable future projects at BRCA and, if applicable, the surrounding region. The following reasonably foreseeable future projects were identified for the purpose of conducting the cumulative effects analysis:

- SR-12 Mossy Cave trailhead striping and sign changes from MP 16.7 to MP 17.9 to improve pedestrian safety and control speeds: This would include signage for the trailhead parking area (four signs), signage for pedestrians (two signs along the eastbound lane only), signage for speed reduction (40 mph) and speed limits (six signs), two speed radar signs, three no parking signs, and striping modifications in the parking area. Speeds would be reduced to 40 mph in both directions. In addition, a 1/4-mile overlay of pavement would be added between MP 17.06 and MP 17.16.
- Expand the existing Mossy Cave trailhead parking area by approximately 20%: Expansion would be to the south and would provide additional parking spaces away from SR-12 traffic, reducing the likelihood of visitors parking along the roadway and crossing the roadway to access the trailhead.

Past and present actions that may have impacted the resources discussed in this section include the initial SR-12 road construction (1960) and any maintenance or reconstruction activities conducted on SR-12, including recreational development at the Mossy Cave trailhead and the implementation of Phase I of the emergency stabilization project. No other reasonably foreseeable future actions have been identified. None of the reasonably foreseeable future projects would result in any additional ROWs or result in impacts outside of the Phase II and Phase III disturbance footprint.

33 The geographic extent of cumulative impacts may vary by the type of resource and resource issues and 34 by the type of potential impact (Figure 3-1 and Figure 3-2). The time frames, or temporal boundaries, for 35 those impacts may also vary by resource and resource issue. Spatial and temporal cumulative impact 36 analysis areas (CIAAs) have been developed for each resource and are listed in Table 3-1. A temporal 37 boundary was chosen because it represents a reasonable time frame within which to predict reasonably 38

foreseeable future actions.

1

2 3

4 5

6

7

8

9

10

11

12

13

14

15

16

17

18

19

20

21 22

23

24

25

26

27

28

29

30

31

32

39

40

3.1 **Human Health and Safety**

3.1.1 **Affected Environment**

- 41 The analysis area for impacts to human health and safety consists of the project area (all areas of long-
- 42 term, short-term, and temporary surface disturbance) because 1) it is the area where there are existing
- 43 safety issues, and 2) it is the area where construction activities would occur in the midst of vehicle, bicycle,
- 44 and pedestrian traffic (Table 3-2).

1 Table 3-1. Cumulative Impact Analysis Areas by Resource

Resource	CIAA	Rationale	Total CIAA Acreage	Temporal Boundary
Human Health and Safety	SR-12 corridor	This area was chosen because human health and safety has the most potential to be impacted along the highway corridor from past, present, and reasonably foreseeable actions.	172	20–30 years
Vegetation	SR-12 corridor plus 300- ft buffer	This area was chosen because it includes a buffer determined through coordination with BRCA, NPS, and UDOT based on anticipated levels of construction-related disturbance, including ground vibrations produced by vehicles and heavy equipment, as well as noise and dust. Construction-related impacts are not expected to extend beyond this buffer, considering that habitats within or adjacent to the project area are subjected to existing levels of anthropogenic disturbance. This area would have the most potential to be impacted by past, present, and reasonably foreseeable actions (Figure 3-1).	284	10–20 years
Aquatic resources (National Hydrography Dataset [NWD] and National Wetlands Inventory [NWI] data)	Bryce Creek Hydrologi c Unit Code (HUC)	This area was chosen because it provides a distinct watershed boundary in which to analyze potential impacts to aquatic resources. Aquatic resources surveys have not been conducted for the entire CIAA; therefore, NHD and NWI data are the best available data to determine potential WOUS in the CIAA (Figure 3-2).	336	20–30 years
Visual resources	SR-12 corridor	This area was chosen because it is a defined natural area managed to protect panoramic vistas from past, present, and reasonably foreseeable actions.	172	20–30 years

- 2 SR-12 is a two-lane National Scenic Byway traveled by tourists, semi-trucks, and local residents. It is also
- 3 a critical emergency access and popular route for tourists visiting BRCA and other nearby recreation areas.
- 4 There has been a 21.4% increase in traffic between MPs 14.3 and 18.4 on SR-12 from 2016 to 2017. The
- 5 data indicate higher levels of traffic traveling in the eastbound direction than in the westbound direction
- 6 (UDOT 2017b).
- 7 In addition to the increased traffic, this section of SR-12 has a steep 8% grade that causes speed
- 8 differentials between semi-trucks and other vehicles climbing the grade, reducing vehicle mobility, and
- 9 increasing congestion. Steep cut slopes limit traveler visibility along the roadway, which hinders safe
- 10 passing and results in a potential safety hazard to vehicles, bicyclists, and pedestrians.
- 11 As discussed in Section 1.2.2, this section of SR-12 has substandard shoulders and limited site distance
- 12 because of the surrounding terrain. In addition, the parking area for the Mossy Cave trailhead is located
- at the bottom of a steep grade and requires vehicles entering the parking area to reduce speed inside
- 14 travel lanes. Vehicles exiting the parking area must merge into traffic traveling at the posted highway
- 15 speed limit of 50 mph. Both conditions result in traffic congestion and unsafe traffic movements near the
- 16 Mossy Cave trailhead.

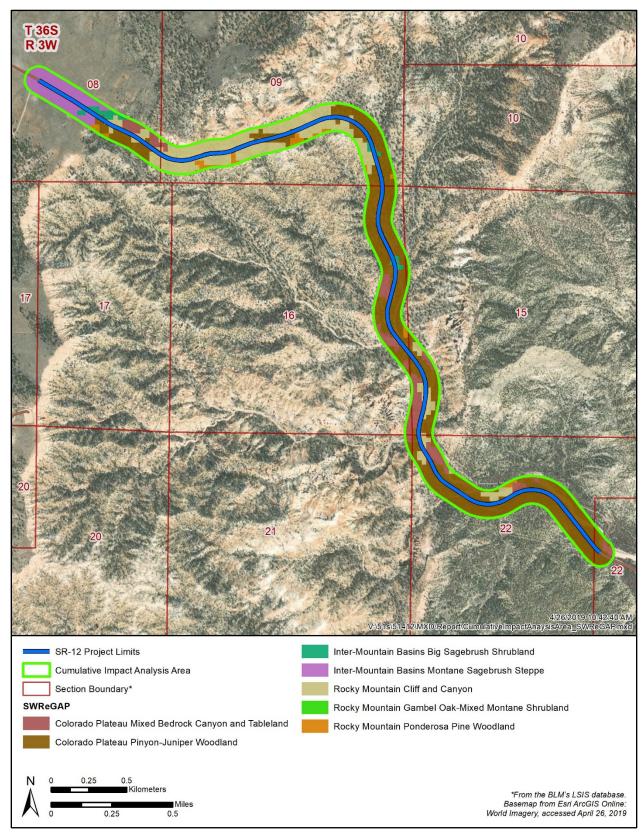


Figure 3-1. Vegetation Cumulative Impact Analysis Area.

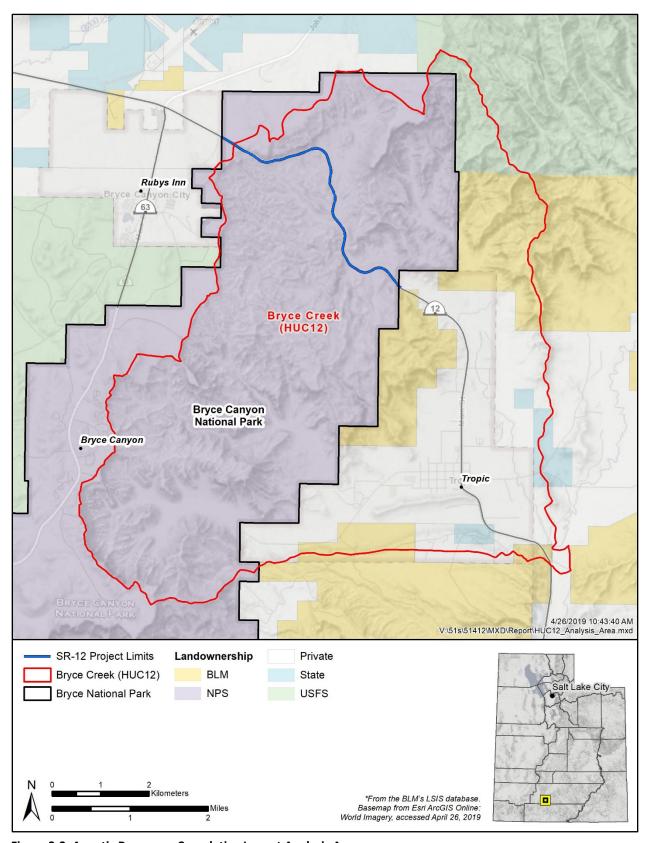


Figure 3-2. Aquatic Resources Cumulative Impact Analysis Area.

3.1.2 Environmental Consequences

1

2 Table 3-2. Impacts of the Alternatives on Human Health and Safety

Alternative Option	Direct Impacts	Indirect Impacts	Cumulative Impacts
No Action	Traffic conditions in the project area would	If traffic on SR-12	Past actions include Phase I
alternative	remain unchanged, leaving the health and	increases, as indicated	repairs. These would
	safety of visitors traveling SR-12 at a greater	by AADT projections,	provide short-term,
	risk from current problems such as landslide	traffic conditions and	beneficial impacts to health
	susceptibility, speed differentials, congestion,	accidents could worsen	and human safety.
	and reduced mobility. There would be no	under the No Action	There are no known current
	construction safety issues under the No Action	alternative, resulting in	actions. Future actions
	alternative.	long-term risks to	would provide some
		human health and	benefits to health and
		safety.	human safety via the
			improvements around the
			Mossy Cave parking area.
			The expanded parking area
			would improve visitor
			health and safety by
			providing additional parking
			spaces away from the
			roadway, reducing the
			likelihood of visitors parking
			along SR-12 and crossing
			the roadway to access the
			trailhead.
			Past and reasonably
			foreseeable future actions
			would collectively have a
			beneficial effect on human
			health and safety.
			Under the No Action
			alternative, the proposed
			Phase II and Phase III
			improvements would not
			be implemented. The current trends for human
			health and safety risks
			would continue and likely
			increase in the future as
			conditions on the road
			deteriorate. When the
			effects of the No Action
			alternative are added to the
			impacts of the reasonably
			foreseeable future actions,
			the total cumulative impact
			on human health and safety
			would be beneficial;
			however, long-term risks to
			human health and safety
			would still be anticipated
			from the No Action
			alternative.

Alternative Option	Direct Impacts	Indirect Impacts	Cumulative Impacts
Alternative 1	Alternative 1 would provide long-term	A projected increase in	Impacts of past, present,
	stabilization and widening to this section of	AADT indicate that	and future actions would be
	highway, which would benefit visitors,	traffic will increase on SR-12 in BRCA.	the same as described under the No Action
	employees, and commuters by improving safety. Current pavement conditions in the	Alternative 1 would	alternative. Although there
	landslide area would also be improved. Human	better accommodate	would be some temporary
	health and safety would benefit from this	such increases and	adverse effects from
	alternative because it would improve vehicle	lower human health	Alternative 1, the long-term
	mobility by reducing congestion. It would also	risks by improving	impacts would be
	provide additional shoulder room (1 ft on each	safety and mobility	beneficial. When the effects
	side of the roadway) for collision avoidance and	along the highway. This	of Alternative 1 are
	mechanical breakdowns and create delineated	beneficial impact	combined with the impacts
	space for bicyclists and pedestrians, which	would be long term.	of past, present, and future
	would reduce the potential for collisions with		actions, the total
	vehicles. The lane improvements at the Mossy		cumulative impact on
	Cave trailhead would improve human health		human health and safety
	and safety by reducing conflicts between		would be beneficial, with a
	through traffic and vehicles turning and		substantial contribution
	merging in and out of the trailhead parking		from Alternative 1.
	area.		
	During construction activities, safety may be an		
	issue for vehicles, bicyclists, and pedestrians in		
	the project area because of the presence of		
	construction vehicles and equipment, dust, and		
	human activity; however, the safety risk would		
	be low due to implementation of project		
	mitigation measures. Project mitigation		
	measures would include appropriate traffic safety measures such as proper signing and		
	traffic direction. A thorough public information		
	program would be implemented to inform the		
	public about construction activities and to		
	reduce impacts. Information would include		
	work hours and alternate routes. Construction		
	signs would be used to notify drivers about		
	work activities and changes in traffic patterns.		
	All lights would be shielded and would be		
	pointed downward (directional) toward the		
	ground during nighttime construction. The		
	additional light would be confined to the		
	construction zone and would last up to 6		
	months.		
Alternative 2	Direct impacts to human health and safety	Indirect impacts to	Cumulative impacts to
	would be the same as those described for	human health and	human health and safety
	Alternative 1.	safety would be the	would be the same as those
		same as those	described for Alternative 1.
		described for	
		Alternative 1.	

3.2 Common Vegetation

- 2 A 2017 and 2018 natural resources assessment was completed to assess the project area for potential
- 3 impacts to natural resources, including vegetation (Transcon 2018b). The assessment included field
- 4 surveys of all areas of long-term and temporary surface disturbance and adjacent areas determined by

- 1 species-specific buffers extending beyond the project area. The area assessed for natural resources,
- 2 including vegetation, is referred to as the survey area (project area plus the buffered areas) in the
- 3 vegetation section (Transcon 2018b).

4 3.2.1 Affected Environment

- 5 The analysis area for impacts to vegetation resources is the project area because this is where all project
- 6 surface disturbance would occur. Plant species observed in or adjacent to the project area during the 2017
- 7 and 2018 field surveys are described in the Biological Summary Report (Transcon 2018b) and include the
- 8 following common plant species:
- Black sagebrush (Artemisia nova)
- Big sagebrush (Artemisia tridentata)
- Mountain mahogany (Cercocarpus montanus)
- Antelope bitterbrush (Purshia tridentata)
- Utah serviceberry (Amelanchier utahensis)
- Rabbitbrush (Chrysothamnus spp. and Ericameria nauseosa)
- Spineless horsebrush (Tetradymia canescens)
- Greenleaf manzanita (Arctostaphylos patula)
- Ponderosa pine (Pinus ponderosa)
- Limber pine (Pinus flexilis)
- Two-needle pinyon pine (Pinus edulis)
- Utah juniper (Juniperus osteosperma)
- Gambel oak (Quercus gambelii)
- 22 Nonnative vegetation was also observed, particularly within drainages and roadside shoulders, including
- 23 cheatgrass (Bromus tectorum), smooth brome (Bromus inermis), yellow sweet clover (Melilotus
- officinalis), and Russian thistle (Salsola spp.).

25 **3.2.2** Environmental Consequences

- 26 To assess impacts to vegetation, vegetation communities in the project area were identified and described
- 27 using data from the Southwest Regional Gap Analysis Project (SWReGAP). The basic SWReGAP thematic
- 28 mapping unit is the ecological system or land cover type, which represents recurring groups of biological
- 29 communities found in similar physical environments and influenced by similar ecological processes, such
- as fire or flooding (Prior-Magee et al. 2007). Table 3-3 describes the acreage of individual land cover types
- 31 in BRCA and in the areas that would be within the proposed ROW under Alternatives 1 and 2. It also
- 32 provides the percentage of total land cover types in BRCA that would be within the proposed ROW under
- Alternatives 1 and 2. The distribution of land cover types in the project area is shown on Figure 3-3.

1 Table 3-3. Vegetation Communities in CIAA and the Proposed ROW

Land Cover Type	Acres in	Acres within Proposed ROW		% of Land Cover Type Impacted in CIAA	
	CIAA	Alternative 1	Alternative 2	Alternative 1	Alternative 2
Colorado Plateau Mixed	26.91	2.03	1.42	7.54%	5.28%
Bedrock Canyon and					
Tableland					
Colorado Plateau	154.66	3.27	4.23	2.11%	2.73%
Pinyon-Juniper Woodland					
Inter-Mountain Basins Big	5.77	1.16	1.25	20.10%	21.66%
Sagebrush Shrubland					
Inter-Mountain Basins	22.52	0.81	1.00	3.60%	4.44%
Montane Sagebrush Steppe					
Rocky Mountain Cliff and	67.77	7.86	8.20	11.59%	12.09%
Canyon					
Rocky Mountain Ponderosa	6.73	0.02	0.79	0.29%	11.73%
Pine Woodland					
TOTAL	284	15.14	16.90	5.33%	5.95%

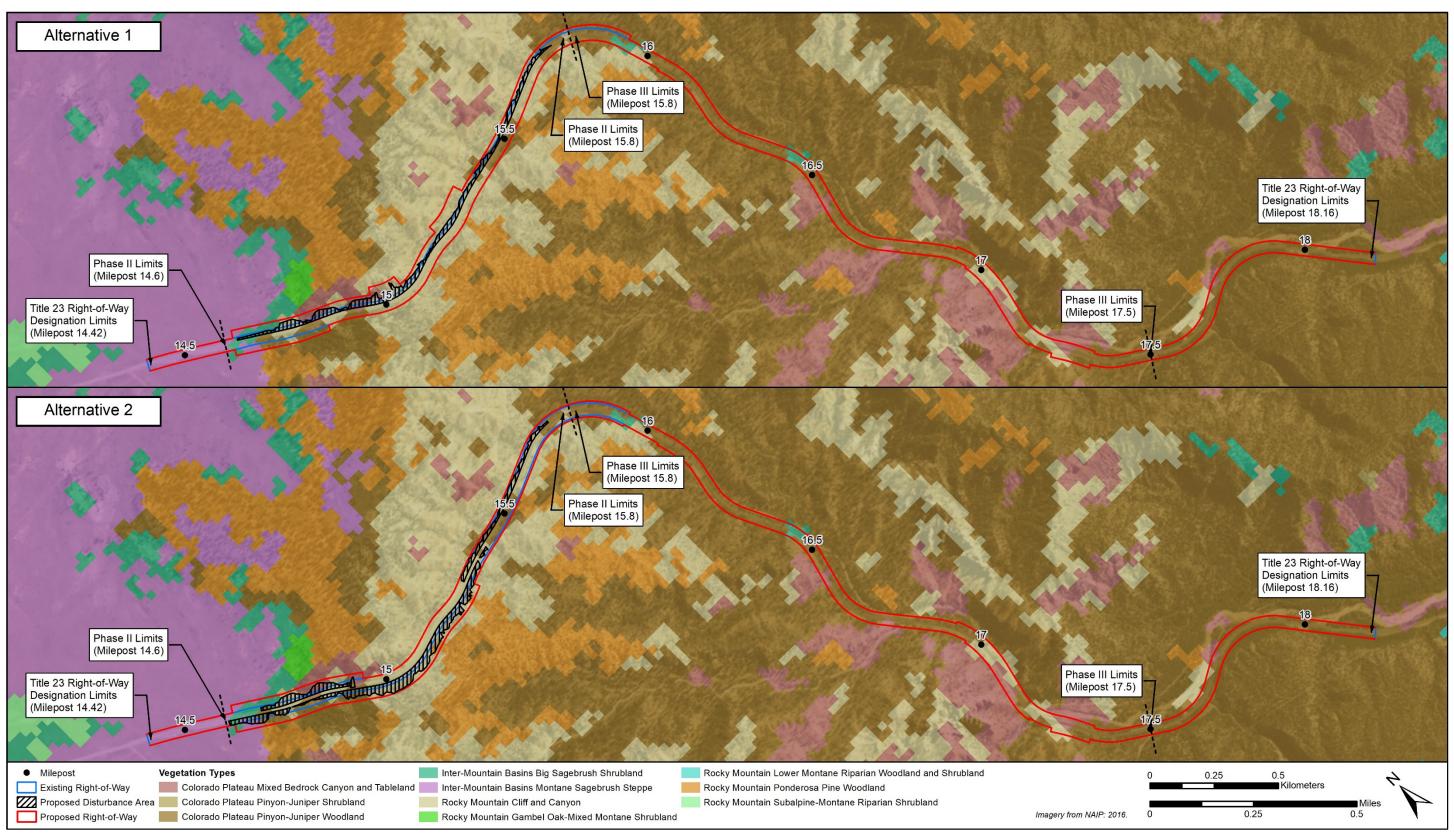


Figure 3-3. Vegetation Land Cover Types.

1 This page intentionally left blank.

- 1 Table 3-4 summarizes the direct, indirect, and cumulative impacts of the alternatives on vegetation.
- 2 Table 3-4. Impacts of the Alternatives on Vegetation

Alternative	Direct Impacts	Indirect Impacts	Cumulative Impacts
Option No Action alternative	Under the No Action alternative, SR-12 would not result in direct impacts to vegetation. The lack of permanent roadway stabilization could result in further degradation of portions of SR-12 (e.g., a landslide). If a landslide occurs at MP 15.2, it would result in a loss of vegetation within proximity of the previous landslide, resulting in a short-term impact until re-establishment of vegetation.	Under the No Action alternative, no indirect impacts to vegetation resources are anticipated.	Past actions include: initial road construction, the landslide, Phase I emergency stabilization efforts, shoulder maintenance, and recreational development at the Mossy Cave trailhead. These have resulted in the removal of approximately 41.43 acres of vegetation in the project area. There are no known current actions. Reasonably foreseeable future actions at the Mossy Cave parking area would consist of striping and sign changes as well as the expansion of the existing Mossy Cave trailhead parking area by approximately 20%. The expansion would be to the south and would result in removal of vegetation. Past and reasonably foreseeable future actions would collectively have a small adverse impact on vegetation. When the effects of the No Action alternative are added to the impacts of the reasonably foreseeable future actions, the total cumulative impact on vegetation would be adverse, with a small incremental contribution from the No Action alternative.
Alternative 1	Removal of 15.14 acres of vegetation is anticipated (see Table 3-4). This permanent loss of vegetation would be a relatively small area comprising vegetation types that are abundant in the park. This would result in an impact of approximately 5.33% for all six identified vegetation types in the CIAA.	The removal of native vegetation through surface disturbance may indirectly affect vegetation communities over the long term by increasing the potential for the spread and introduction of noxious and invasive weeds. This impact would be minimized by the implementation of mitigation measures to prevent invasive species from spreading during construction, as described in Appendix A, Mitigation Measures; therefore, the risk of invasive species spreading or a change to vegetation communities would be low. UDOT has an ongoing maintenance program to minimize the spread of invasive species after construction.	Impacts of past, present, and future actions would be the same as described under the No Action alternative (41.43 acres of vegetation removed). The removal of vegetation (15.14 acres) from Alternative 1 would result in permanent loss of vegetation; however, would be a relatively small area comprising vegetation types that are abundant in the park. The permanent roadway stabilization would reduce the potential for future landslides resulting in vegetation loss. The permanent loss of vegetation from past actions combined with Alternative 1 (approximately 56.57 acres or 19.91% of the CIAA) would occur to a relatively small area comprising vegetation types that are abundant in the park. When the effects of Alternative 1 are combined with other past, present, and reasonably foreseeable future impacts, the total cumulative impact on vegetation would be adverse, with a small incremental contribution from Alternative 1.

Alternative Option	Direct Impacts	Indirect Impacts	Cumulative Impacts
Alternative 2	Removal of 16.9 acres of vegetation is anticipated (see Table 3-3). This permanent loss of vegetation would be a relatively small area comprising vegetation types that are abundant in the park. This would result in an impact of approximately 5.95% for the identified six vegetation types in the CIAA.	Indirect impacts to vegetation would be the same as those described for Alternative 1.	Impacts of past, present, and future actions would be the same as described under the No Action alternative (41.43 acres of vegetation removed). The removal of approximately 16.9 acres from Alternative 2 would result in short-term adverse impacts; however, the long-term impacts would be beneficial. The permanent loss of vegetation from past actions combined with Alternative 2 (approximately 58.33 acres or 20.53% of the CIAA) would be considered adverse. However, the impacts would occur to a relatively small area comprising vegetation types that are abundant in the park so would be considered a small impact. When the effects of Alternative 2 are combined with other past, present, and reasonably foreseeable future impacts, the total cumulative impact on vegetation would be adverse, with a small incremental contribution from Alternative 2.

3.3 Aquatic Resources

1

2

3.3.1 Affected Environment

- 3 For the purposes of analysis, Waters of the U.S. (WOUS) are defined as aquatic resources that are under
- 4 the jurisdiction of the U.S. Army Corps of Engineers. A preliminary aquatic resource delineation (ARD)
- 5 report was prepared in 2018 by Transcon to assess the project area for potential WOUS (Transcon 2018c)
- 6 in the study area. The ARD report (Transcon 2018c) uses the term "project area" to refer to where project
- 7 activities would occur, and "study area" refers to the project area plus all areas and waters that may
- 8 potentially be directly impacted by construction of the proposed project. The survey area is 183.6 acres
- 9 and is larger than the project area.
- 10 The project area is in the Sevier River Watershed, which drains an expanse of more than 11,200 square
- mi (Utah Clean Water Partnership [UCWP] 2015). The topography in this watershed ranges in elevation
- from approximately 4,540 to 12,000 ft above sea level. Precipitation varies from 5 to 8 inches per year in
- the valleys to 35 to 40 inches per year in the higher elevations (UCWP 2015).
- 14 The Paria River is the largest waterbody near the project area; it flows north-south along the east shoulder
- of SR-12 in the study area. One of the reaches of the Paria River crosses and parallels SR-12.
- 16 Using the USFWS's NWI, eight aquatic features were identified in the ARD survey area as intermittent
- and/or ephemeral streams and one aquatic feature was identified as a perennial river (the Paria River)
- 18 (Transcon 2018c). During the ARD field surveys, two of the intermittent streams were determined to be
- 19 undefined erosional features and the remaining aquatic features were confirmed to be present in the ARD
- survey area. In addition to the NWI-mapped features, one intermittent stream was recorded during the
- field review. In all, nine aquatic features were identified as potential jurisdictional WOUS during the
- desktop review and field surveys, encompassing 6.72 acres in the ARD survey area (Transcon 2018c). All
- 23 identified aquatic features generally run south, draining small watersheds consisting of uplands and
- steeply sloped terrain adjacent to the project area. These potentially jurisdictional WOUS are labeled as
- 25 features 1a 9 on Figure 3-4.

- Several other erosional features such as swales, roadside ditches, and gullies were noted in the ARD survey area during field surveys. These features lacked well-defined ordinary high-water marks and other characteristics of perennial, intermittent, or ephemeral streams. They are not considered potentially jurisdictional aquatic features (Transcon 2018c).
- 5 Topography in the ARD survey area is variable. SR-12 follows the existing topography and has a slight
- 6 downward slope from west to east and north to south. Along the edges of the ARD survey area,
- 7 topography consists of moderate to steep rocky slopes with numerous draws and washes (Transcon
- 8 2018c). All of the draws and washes in the ARD survey area drain into the Paria River, which flows from
- 9 north to south along the east shoulder of SR-12. The potential jurisdictional waters identified in the project
- area by the ARD have been identified by NPS staff as dry washes that do not flow or are not saturated to
- the surface in the growing season of every year. Such washes are not considered wetlands by the NPS,
- therefore they are not subject to the NPS wetland protection procedures

3.3.2 Environmental Consequences

13

- 14 The 6.72 acres (11,429 ft) of potentially jurisdictional WOUS are located within the study area and
- comprises eight intermittent and one perennial stream. The impacts to potentially jurisdictional WOUS
- from the alternatives are shown on Figure 3-4, and a summary of impacts is provided in Table 3-5.

17 Table 3-5. Impacts of the Alternatives on Aquatic Resources

Alternative Option	Direct Impacts	Indirect Impacts	Cumulative Impacts
No Action alternative	Under the No Action alternative, SR-12 would not be improved and no new highway infrastructure would be added. Although poor stormwater drainage conditions would continue in the area of the landslide, there would be no impacts to potentially jurisdictional WOUS because of existing Phase I design features.	Under the No Action alternative, no indirect impacts to potentially jurisdictional WOUS are anticipated.	Past actions include: initial road construction, the landslide, Phase I emergency stabilization efforts, shoulder maintenance, and recreational development at the Mossy Cave trailhead. These have resulted in the removal of approximately 4.60 acres (10,787 ft) of potentially jurisdictional WOUS which would have a small adverse impact on aquatic resources. There are no known current actions. Reasonably foreseeable future actions at the Mossy Cave parking area would consist of striping and sign changes as well as the expansion of the existing Mossy Cave trailhead parking area by approximately 20%; however, no additional impacts to aquatic resources would occur. Because there are no direct/indirect impacts, there are no cumulative impacts from the No Action Alternative.

Alternative Option	Direct Impacts	Indirect Impacts	Cumulative Impacts
Alternative 1	Based on preliminary design, Alternative 1 would result in a permanent loss of approximately 0.029 acre (236.52 ft) of potentially jurisdictional WOUS. Practical avoidance measures could be implemented to further minimize impacts during final design.	The hydrologic connection between potentially jurisdictional WOUS on either side of the expanded highway would be maintained through culverts (similar to the current conditions); therefore, Alternative 1 would not cause new indirect WOUS impacts by changing the hydrologic connectivity of the broader setting.	Impacts of past actions would be the same as described under the No Action alternative (4.60 acres [10,787 ft] of potentially jurisdictional WOUS removed). The permanent loss of approximately 0.029 acre (236.52 ft) from Alternative 1, would result in an adverse impact. The permanent loss of potentially jurisdictional WOUS from past actions combined with Alternative 1 (approximately 4.63 acres (11,023) or 1.37% of the CIAA) and would be considered adverse. When the effects of Alternative 1 are combined with other past, present, and reasonably foreseeable future impacts, the total cumulative impact on aquatic resources would be adverse, with a small contribution of from Alternative 1.
Alternative 2	Based on preliminary design, Alternative 2 would result in a permanent loss of approximately 0.031 acre (259.11 ft) of potentially jurisdictional WOUS. Practical avoidance measures could be implemented to further minimize impacts during final design.	Indirect impacts would be the same as Alternative 1.	Impacts of past, present, and future actions would be the same as described under the No Action alternative (4.60 acres [10,787 ft]) of potentially jurisdictional WOUS removed. The permanent loss of approximately 0.031 acre (259.11 ft) from Alternative 2 would result in adverse impacts. The permanent loss of potentially jurisdictional WOUS from past actions combined with Alternative 2 (approximately 4.63 acres [11,046 ft] or 1.37% of the CIAA) would be considered adverse. When the effects of Alternative 2 are combined with other past, present, and reasonably foreseeable future impacts, the total cumulative impact on aquatic resources would be adverse, with a small incremental contribution from Alternative 2.

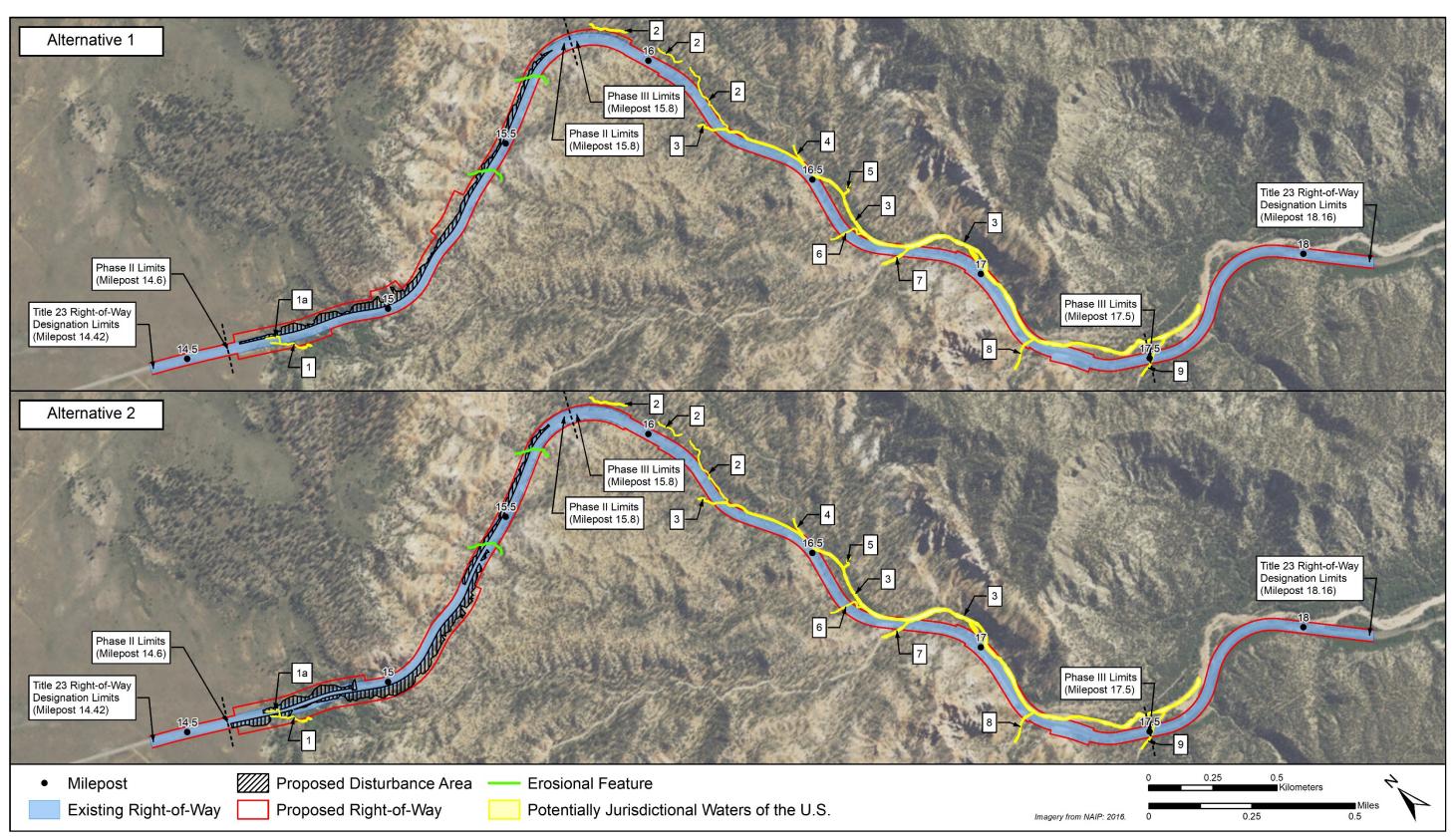


Figure 3-4. Potential Jurisdictional Waters of the United States in the Project Area.

1 This page intentionally left blank.

3.4 Visual Resources

1

3

4

5

6

13

2 The park's purpose statement captures the importance of scenic resources:

Bryce Canyon National Park protects and conserves resources integral to a landscape of unusual scenic beauty exemplified by highly colored and fantastically eroded geological features, including rock fins and spires, for the benefit and enjoyment of the people. (NPS 2014)

3.4.1 Affected Environment

Representative viewpoints for analyzing impacts to scenic quality within the project area were selected through consultation with NPS resource specialists. Each viewpoint was visited to photo-document surrounding scenic character, establish global positioning system locations, and take field notes.

In all, five viewpoints were selected (Table 3-6). Viewpoint locations (key observation points [KOPs]) are shown in Figure 3-5. Brief descriptions and photographs of each viewpoint are provided following Figure 3-5.

Table 3-6. Visual Analysis Viewpoints

Viewpoint Number	Viewpoint Name
1	SR-12 at West Park Boundary (MP14.5)
2	SR-12 at Night Sky Wayside (MP 15.2)
3	SR-12 North of Mossy Cave trailhead (MP 16.7)
4	SR-12 at Mossy Cave parking area
5	Rim Overlook to North and East

14 3.4.1.1 VIEWPOINT 1: SR-12 AT WEST PARK BOUNDARY

This viewpoint is located along SR-12 near the western park boundary (Figure 3-6). The viewpoint was chosen because it is on the approach from the west and located near the landslide where major reconstruction would be required and provides a contextual view of the surrounding scenic landscape as SR-12 drops into Tropic Canyon.

The foreground east-facing view (toward the project area) is flat to undulating, light green-brown grassland that rises to a long, low ridge in the foreground. To the north, the boundary fence appears more distinct but gradually blends in with the surrounding landscape in the middleground. The west-facing view is also relatively flat and uniformly covered in low green, tan, and brown grasses and shrubs. Road and park signs, highway ROW and park fences, and the gravel pullout are visible. The view to the south is relatively flat, with low brown-gray, fine-textured grasses and shrubs dominating the view until terminating into a line of dark green conifers in the near middleground.

25 26

19

20

21

22

23

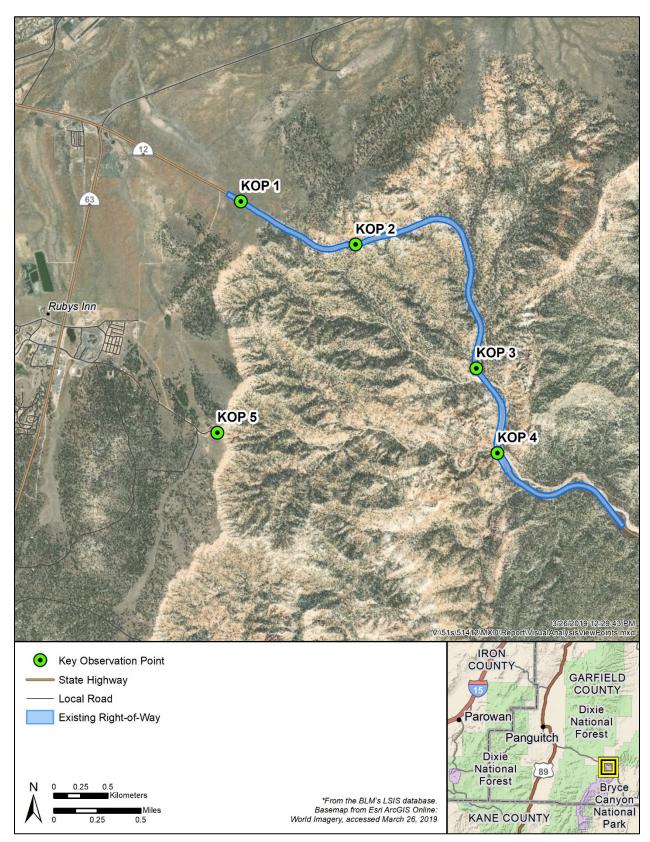


Figure 3-5. Visual Analysis Viewpoints (key observation points).



Figure 3-6.
Viewpoint 1, View
Facing East.

3.4.1.2 VIEWPOINT 2: SR-12 AT NIGHT SKY WAYSIDE

Viewpoint 2 is located at a scenic pullout along SR-12 just past MP 15 (Figure 3-7). This viewpoint was selected because it provides unobstructed views within the park from lower Tropic Canyon to the southwest to the rim of the Pink Cliffs that define the edge of the Paunsaugunt Plateau. The highway is set against a cut face on the north and places viewers in a superior position for the panoramic views to the south.



Figure 3-7. Viewpoint 2, View Facing East.

Views to the north are completely obscured by the cut face and steep slopes. Foreground and middleground panoramic views to the southeast and spanning to the southwest are of a highly variable landscape and topography that ranges from vertical, rugged cliffs and rock outcrops downcanyon and along the Pink Cliffs escarpments to gently undulating, smooth hills and ridges

within the central portion of the canyon. Background views are largely obscured by topography, but where visible, there is an indistinct, receding series of flat to undulating ridgelines. The highway, pullout, guardrails, and signs are all in the near foreground.

3.4.1.3 VIEWPOINT 3: SR-12 NORTH OF MOSSY CAVE TRAILHEAD

- This viewpoint is located on SR-12 north of the Mossy Cave parking area just north of MP 17 (Figure 3-8).
- 28 This viewpoint was selected to represent typical views along the highway in the lower portion of Tropic
- 29 Canyon.

4

5

6

7

8

9

23 24

25

- 30 The west side of the highway is characterized by vegetated slopes that show minor to moderate signs of
- soil erosion. Toward the southwest, the view opens up to include steeper landforms with a soil and rock
- 32 substrate colored buff, gray, cream, and red and scattered dark green conifers.
- 33 The line of sight to the north terminates in the middleground with a cluster of green trees and shrubs on
- a hillside. The landscape to the east of the highway opens up to reveal eroded cliffs and formations just
- 35 beyond the flatter landscape and trees in the immediate foreground. Southbound views along the
- 36 highway are similar to the northbound view. Steeper slopes on the west side of the road limit views
- 37 beyond the foreground and consist of soil and grass-covered slopes with ubiquitous green conifers.



Figure 3-8. Viewpoint 3, View Facing South.

3.4.1.4 VIEWPOINT 4: SR-12 AT MOSSY CAVE TRAILHEAD PARKING AREA

Viewpoint 4 is located at the primary parking area for the Mossy Cave trailhead (Figure 3-9). This viewpoint was chosen because it is a popular, highly accessible trail within the park and draws many visitors, making this a sensitive location.



24

25

26

27

28

29

30

31

32

33

34

35

36

37

38

39

40

41

42

43

Figure 3-9. Viewpoint 4, View facing North.

The Mossy Cave trail is located on the west side of the highway in a narrow, high canyon with spectacular exposed red-, dark brown-, yellow-, and buff-colored cliff faces, rock outcrops, hoodoos, and smooth talus slopes on steeply sloped canyon walls. A restroom structure and signage are located at the trailhead.

Vegetation is predominantly composed of tall, dark green conifers and a scattering of light green shrubs clinging to the talus slopes and relatively stable areas around rock outcrops. Northbound views along the highway show the dark, sinuous roadway winding through high, exposed soil and rock slopes to either side. The steep slopes and cliffs to both sides bound the view from the road and direct sightlines along the road. Because of the colorful soils and rocks (buff, cream, gray, light pink, muted rusty reds) and highly contrasting vegetation, this is an area of higher visual interest.

The view to the east of the highway from the parking area includes steep, eroded slopes of exposed buffand light pink-colored soils. The view opens up beyond the drainage and includes relatively dense stands of dark green conifers that cover the rolling landscape as it recedes into the distant middleground. Southbound views along the highway are directed to the east as the west is bounded by steep slopes and cut faces.

3.4.1.5 VIEWPOINT 5: RIM OVERLOOK TO NORTH AND EAST

This viewpoint is located at the turnaround point used by Ruby's Inn for all-terrain vehicle and horse rides to the canyon's rim and is adjacent to the Tropic Ditch (Figure 3-10). This viewpoint was selected because it is a well-used location and provides distant views of SR-12. The turnaround area itself is an open gravel parking area on the top of the rim. Traveling to the viewpoint transitions viewers from open forest to a magnificent panoramic vista that looks across the park to the north, east, and southeast. The viewpoint is dominated by the scenic panorama.

Views to the north include a distant view of the highway, appearing as a subtle linear element that is mostly indiscernible unless traffic is moving along it. Landscape line and texture contrasts are extreme,

- caused by tall, isolated and clusters of vertical columns; a multitude of short and long horizontal ridgelines;
- 2 and bands of horizontal rock strata. The Tropic Ditch is visible as a deeply incised, sinuous canyon
- 3 containing dark green foliage that winds its way toward the Mossy Cave trailhead. These features create
- 4 an extremely variable and visually complex landscape of high scenic quality.



Figure 3-10. Viewpoint 5, View Facing North-Northeast.

3.4.2 Environmental Consequences

The analysis area for impacts to visual resources consists of lands where potential alteration of the landscape from the project may be discerned. For this project, the analysis area comprises lands in and

surrounding the project area out to and including the background zone. A summary of impacts is provided

in Table 3-7.

5 6

7

8

9

10

11

12 Table 3-7. Impacts of the Alternatives on Visual Resources

Alternative Option	Direct Impacts	Indirect Impacts	Cumulative Impacts
No Action alternative	The No Action alternative would not result in any direct impacts to visual resources. Under the No Action alternative, the lack of permanent roadway stabilization could result in further degradation of portions of SR-12 (e.g., a landslide). If a landslide occurs at MP 15.2, the features of the roadway could be changed due to loss of vegetation, soils, and slumping of the surface, within proximity of the previous landslide resulting in a short-term impact to scenic views until re-establishment of vegetation and soils.	Under the No Action alternative, no indirect impacts to visual resources are anticipated.	Past actions include the initial construction of SR-12 and Phase I repairs. These would provide long-term, adverse impacts to visual resources; however, because of the lack of information from the initial construction, the extent of impacts is unknown. There are no known current actions. Reasonably foreseeable future actions at the Mossy Cave parking area would consist of striping and sign changes as well as the expansion of the existing Mossy Cave trailhead parking area by approximately 20%. The expansion would be to the south and would result in removal of vegetation. Reasonably foreseeable future actions would have a small adverse impact on vegetation. The removal of vegetation and the additional pavement would be visible over the long term. Because there would be no direct/indirect impacts, there would be no cumulative impacts from the No Action Alternative.

Alternative Option	Direct Impacts	Indirect Impacts	Cumulative Impacts
Alternative 1	Viewpoint 1 (MP 14.5): Visitors looking southeast would see the visual effects of temporary construction activities (e.g., human activity, construction vehicles, cut slope activities, dust) beginning 0.1 mile away. Scenic views of areas that do not incorporate SR-12 would remain unchanged. New safety improvements on SR-12 would be visible over the long term. Viewpoint 2 (MP 15.2): Visitors traveling by Viewpoint 2 would be in the middle of construction activities that would temporarily negatively alter views of the roadway and adjacent lands. The scenic beauty at this viewpoint would be permanently affected by cut slope activities requiring widening on the north (uphill) side and a large and long cut volume (see Table 2-1), which would result in the loss of rock formations; however, these would not include special geologic formations such as hoodoos. The extent of the rock formations that would be impacted can be seen at MP 15 on map 2 of 7 (see Appendix B). Viewpoint 3 (MP 16.7): Visitors traveling by Viewpoint 3 would see temporary construction activities that would alter views of the roadway and roadway corridor. No cut or fill slopes would occur in this area so there would be no related viewshed impacts. Viewpoint 4 (just after MP 17.2): Visitors in this area would see temporary construction activities that would alter views of the roadway and roadway corridor. Because this viewpoint is near the Mossy Cave trailhead, the restriping of the roadway and additional signage would be visible over the long-term; however, no cut or fill slopes would occur here so there would be no related impacts on the viewshed. Viewpoint 5 (rim overlook): The visual characteristics of this viewpoint would generally not change. However, those looking west from this viewpoint to the project area may be able to see the visual impacts of temporary construction activities, but they would be in the background. The above impacts would be contained within the road corridor and would not affect key visual features, including those tha	Under Alternative 1, no indirect impacts to visual resources are anticipated.	Impacts of past, present, and future actions would be the same as described under the No Action alternative; however, due to lack of information, the extent of these impacts is unknown. Key visual features, including those that were critical to the establishment of the park, remain; therefore, the impacts of past projects would be considered short-term adverse impacts. The impacts from Alternative 1 would be contained within the road corridor and would not affect key visual features; therefore, no impacts are anticipated. Reasonably foreseeable future actions at the Mossy Cave parking area would consist of striping and sign changes as well as the expansion of the existing Mossy Cave trailhead parking area by approximately 20%. The expansion would be to the south and would result in removal of vegetation. The expansion of the parking area would be visible over the long term and would be considered a short-term adverse impact. When the effects of Alternative 1 are combined with the impacts of past, present, and reasonably foreseeable future actions, the total cumulative impact on visual resources would be short term and adverse with a beneficial contribution from Alternative 1 by providing long-term stabilization.
Alternative 2	Direct impacts would generally be the same as Alternative 1, except at Viewpoint 2. Alternative 2 would not result in the loss of rock formations. This alternative would result in larger fill slopes (93,000 cy). Areas of impact can be seen at MPs 14.9 to 15.4 on maps 1 through 3 of 7 (see Appendix B). The above impacts would be contained within the road corridor and would not affect key visual features, including those that were critical to the establishment of the park.	Under Alternative 2, no indirect impacts to visual resources are anticipated.	Cumulative impacts to visual resources would be the same as those described for Alternative 1.

CHAPTER 4. SECTION 4(F) IMPACT ASSESSMENT

- 2 This chapter identifies Section 4(f) resources that would be used by the transportation improvements
- 3 proposed by UDOT on a 3.74-mi section of SR-12 between MPs 14.42 and 18.16 in BCRA, Garfield County,
- 4 Utah. This document meets the requirements of Federal Highway Administration (FHWA) implementing
- 5 regulations (23 CFR 774) and guidance; Section 4(f) of the U.S. Department of Transportation (USDOT) Act
- of 1966; and Section 6009 of the Safe, Accountable, Flexible, Efficient Transportation Equity Act: A Legacy
- 7 for Users.

1

13

14

16

17

26

27

28

29

33

34

35

36

37

38

- 8 The environmental review, consultation, and other actions required by applicable federal environmental
- 9 laws for this project are being or have been carried out by UDOT pursuant to 23 United States Code (USC)
- 10 327 and an MOU dated January 17, 2017 and executed by the FHWA and UDOT. Under this MOU, UDOT
- assumes responsibility, assigned by the FHWA, for ensuring compliance with Section 4(f) of the USDOT
- 12 Act of 1966, as amended. This evaluation will do the following:
 - Identify Section 4(f) resources within the project area
 - Analyze impacts and determine the Section 4(f) use for the identified resources
- Outline measures to minimize harm to Section 4(f) resources that cannot be avoided
 - Describe coordination efforts with local, state, and federal officials, and with the public

4.1 General 4(f) Process

- The Section 4(f) legislation, as established under the USDOT Act of 1966, as amended (49 USC 303, 23 USC
- 19 138), provides protection for publicly owned parks, recreation areas, or wildlife and/or waterfowl refuges
- of national, state, or local significance or land of a historic site of national, state, or local significance from
- 21 conversion to transportation usage. The NPS is identified as the officials with jurisdiction (OWJ) and the
- 22 FHWA may not approve the use of publicly owned land of a public park, recreation area, or wildlife and
- 23 waterfowl refuge of national, state, or local significance, or land of a historic site of national, state, or local
- 24 significance (as determined by the federal, state, or local officials having jurisdiction over the park, area,
- 25 refuge, or site) unless a determination is made that
 - there is no feasible and prudent avoidance alternative to the use of the land from the property; and
 - the action includes all possible planning to minimize harm to the property resulting from such use (23 CFR 771.135).
 - Under 23 CFR 774.3, Section 4(f) Approvals, the use of Section 4(f) property may not be approved unless
- 30 the use of the property, including any measure(s) to minimize harm (such as any avoidance, minimization,
- 31 mitigation, or enhancement measures) committed to by the applicant. De minimis impact is defined in 23
- 32 CFR 774.17 as follows:
 - For parks, recreation areas, and wildlife and waterfowl refuges, a *de minimis* impact is one that would not adversely affect the features, attributes, or activities qualifying the property for protection under Section 4(f).
 - For historic sites, a *de minimis* impact means that the Federal Transit Administration has determined, in accordance with 36 CFR 800, that no historic property is affected by the project or the project would have "no adverse effect" on the property in question.
- Further, if project review determines that there is no actual use or effect on a 4(f) property, no further review is required.

- 1 Section 4(f) properties include the following:
- Publicly owned parks open to the entire public during their hours of operation
- Publicly owned recreational areas open to the entire public during their hours of operation
 - Publicly owned wildlife or waterfowl refuges
 - Historic sites on or eligible for the NRHP
- Archaeological sites on or eligible for the NRHP and that warrant preservation in place
- 7 Under Section 4(f), there are these types of use:
 - Permanent incorporation or permanent easement
- Temporary occupancy

4

5

8

18

26

37

- 10 Constructive use permanent incorporation usually involves a ROW acquisition of a Section 4(f) land as part
- of a transportation project. A permanent easement involves a transportation agency acquiring a
- 12 permanent easement on the Section 4(f) property for transportation-related purposes. Temporary
- 13 occupancy uses occur when during a highway construction project, a temporary occupancy of a Section
- 4(f) property is used for regrading slopes, access, or staging areas. Constructive use involves indirect
- impacts to Section 4(f) properties of the magnitude to act as a permanent incorporation. This type of use
- is not a physical incorporation but is close enough to impact important features. Constructive uses may
- include impacts such as noise, access restrictions, vibrations, ecological intrusions, and visual impacts.

4.2 Description of Section 4(f) Resource

- 19 All of BRCA is considered a 4(f) property and NPS is the OWJ (NPS 2000). BRCA is on the eastern edge of
- 20 the Paunsaugunt Plateau in south-central Utah. Bryce Canyon National Monument (administered by the
- 21 U.S. Forest Service) was originally established on June 8, 1923, to preserve the "unusual scenic beauty,
- 22 scientific interest, and importance" (NPS 2019c). On June 7, 1924, the monument's name was changed to
- 23 Utah National Park, and it was transferred to the NPS. On February 25, 1928, the name Utah National Park
- 24 was changed to Bryce Canyon National Park. Subsequent legislation enlarged the park to its current size
- 25 of 35,835 acres.

4.3 Project Description

- 27 Highway improvements resulting from the Proposed Action (Alternative 2), would provide a long-term
- 28 solution to recurring road instability and associated safety concerns. The proposed project is on a 3.74-mi
- 29 section of SR-12 between MP 14.42 and MP 18.16 in BRCA. This includes the HED/Title 23 ROW request,
- 30 which extends from MP 14.42 and MP 18.12. The project area is approximately 172 acres and is defined
- 31 as all areas of long-term and temporary project surface disturbance. The Proposed Action would provide
- 32 geotechnical and/or structure improvements to ensure slope stability and provide drainage solutions
- 33 within the landslide area. Other components of the Proposed Action are described in Section 1.4.
- 34 The Proposed Action would go beyond the existing road prism (where cut and fill meet the ground) in
- 35 Phases II and III. The SR-12 ROW does not match the existing road alignment; therefore, the entire length
- of SR-12 through BRCA is evaluated for Section 4(f) impacts to account for the ROW adjustment.

4.4 Impacts to Section 4(f) Resource

- 38 All lands within the NPS are considered nationally significant for 4(f) purposes. The NPS will not grant any
- 39 request to route a state or local road through park land, or to increase the size of a ROW for an existing
- 40 road, unless the NPS first agrees with UDOT's determination that 1) there is no feasible and prudent
- alternative, and 2) all possible planning has taken place to minimize and mitigate harm to the park.

- 1 The Section 4(f) use of the BRCA is a permanent incorporation through a perpetual easement. The
- 2 evaluation of potential impacts from Phases II and III does not indicate an adverse effect to the features,
- 3 attributes, or activities of the 4(f) resource; therefore, the proposed project impact to the BRCA is a de
- 4 minimis impact. The NPS as the OWJ over BRCA has concurred with UDOT's evaluation that this project
- 5 qualifies as a *de minimis* impact.

6

20

31

4.5 Measures to Minimize Harm

- 7 In order to avoid the use of the Section 4(f) resources for the proposed project, the designers evaluated
- 8 options to minimize the need for any additional ROW by providing only adequate width within the
- 9 roadway footprint for additional passing lanes and bike lanes. The proposed improvements between MPs
- 10 14.6 and 17.5 are to increase the safety of motorists, because the current design does not meet the safety
- 11 purpose and need of the project.

12 4.6 Discussion of Coordination Activities

- 13 The public is being offered the opportunity to comment on this Section 4(f) de minimis finding. A public
- 14 notice will be published in conjunction with the public hearing notice. It will be published on May 21,
- 15 2019, to begin the 30-day comment period.
- 16 After the comment period is complete, UDOT would make a final decision based on the evaluation and
- 17 public comments as to whether the de minimis Section 4(f) impact is appropriate and the requirements
- 18 of 23 USC 138 have been satisfied. The concurrence documents are provided in Appendix C (placeholder
- 19 until letter is provided).

4.7 Conclusion

- 21 There is no other prudent and feasible alternative to improve the existing roadway to accommodate the
- 22 increasing traffic demands along SR-12. A small amount of park property would be required to accommodate
- the proposed improvements. This action would not adversely affect the activities, features, or attributes of
- the BRCA and associated recreational activities. The new passing and bike lanes would increase safety for
- 25 park users. Overall, the BRCA would benefit from a safer, more efficient thoroughfare with no loss to
- 26 recreational capacity. Based upon consultation with the design engineer, all prudent and feasible
- 27 alternatives have been considered to avoid impacts to BRCA. UDOT believes that the transportation use
- would not adversely affect the activities or features of BRCA and does not diminish the function of the Section 4(f) resource. NPS officials have concurred with the use of these properties for public transportation
- purposes or to the construction of public transportation facilities within the said ROW.

CHAPTER 5. PUBLIC COMMENTS AND AGENCY COORDINATION

32 Utah Department of Transportation and National Park Service Coordination

- 33 The NPS and UDOT entered into a co-lead agreement through an MOU, signed by the NPS on July 2, 2018,
- and UDOT on September 17, 2018. This MOU is for the purposes of carrying out the responsibilities of the
- 35 National Environmental Policy Act (NEPA) and developing this EA.
- 36 National Park Service and Garfield County Coordination:
- 37 An MOU between the NPS and Garfield County was signed by both parties on December 11, 2018, and
- 38 December 17, 2018, respectively. A copy of this MOU is available upon request from the park
- 39 superintendent.

1 Tribal Coordination

- 2 Native American consultation was initiated through letters sent to the Uintah and Ouray Ute Tribes,
- 3 Southern Ute Indian Tribe, Ute Mountain Ute Tribe, White Mesa Band of the Ute Mountain Ute, Paiute
- 4 Indian Tribe of Utah, Cedar Band of Paiute, Indian Peaks Band of Paiute, Kanosh Band of Paiute,
- 5 Koosharem Band of Paiute, Shivwits Band of Paiute, Kaibab Band of Paiute, Las Vegas Band of Paiute,
- 6 Moapa Band of Paiute, San Juan Southern Paiute, Navajo Nation, Hopi Tribe, Chemehuevi Tribe, Zuni
- 7 Tribe, Confederated Tribe of the Goshute, Skull Valley Band of Goshute, Northwestern Band of Shoshone
- 8 (sent October 9, 2018). Responses were received from the Hopi Tribe, Navajo Nation, and Paiute Indian
- 9 Tribe of Utah. UDOT is addressing any concerns expressed by these tribes. An open house was held, and
- the public was notified of the impacts to cultural resources.
- 11 A paleontological review of the project area was conducted by the UGS on June 12, 2017. The UGS noted
- that this project qualifies for treatment under the UDOT/UGS executed MOU (2010).
- 13 A determination of no effect under Section 7 of the ESA was made based on the IPaC report and field visit
- 14 (See Table 1-2).
- 15 Coordination between UDOT and the State Historic Preservation Officer is underway to meet the
- 16 requirements of Section 106 of the National Historic Preservation Act.

CHAPTER 6. REFERENCES

1

2 Gerhart Cole. 2017. Draft Report SR-12 Roadway Widening and Preliminary Landslide Assessment. 3 Millennium Science & Engineering, Inc. and Pocket Water Inc. n.d. [2004]. Paria River Watershed. Water 4 Quality Management Plan. Available at: https://documents.deq.utah.gov/water-5 quality/watershed-protection/DWQ-2004-002461.pdf. Accessed December 5, 2018. 6 National Park Service (NPS). 2000. Director's Order #87D: Non-NPS Roads. Available at: 7 https://www.nps.gov/policy/DOrders/DOrder87D.html. Accessed September 21, 2018. 8 ———. 2010. Vegetation Management Plan and Environmental Assessment. April 2010. Available at: 9 https://www.nps.gov/brca/learn/management/upload/VegetationManagementPlanEA041310. 10 pdf. Accessed March 8, 2019. 11 ———. 2011a. Director's Order #12: Conservation Planning and Environmental Impact Analysis, and 12 Decision-Making. Available at: https://www.nps.gov/applications/npspolicy/DOrders.cfm. 13 Accessed September 21, 2018. ———. 2011b. Wilderness Designation Map. Dated August 5, 2011. 14 ———. 2014. Foundation Document Bryce Canyon National Park. Available at: https://www.nps.gov/ 15 brca/learn/management/upload/BRCA FD SP.pdf. Accessed November 15, 2018. 16 17 ———. 2015. National Park Service NEPA Handbook. Available at: https://www.nps.gov/applications/ 18 npspolicy/DOrders.cfm. Accessed September 21, 2018. 19 ———. 2018. Utah SR-12 Rehabilitation and Construction Project. FAQs. May 2, 2018. Received via email 20 on October 1, 2018. 21 ———. 2019a. Bryce Canyon National Park Annual Park Visitation. Available at: https://irma.nps.gov/ 22 Stats/SSRSReports/Park%20Specific%20Reports/Annual%20Park%20Recreation%20Visitation% 23 20(1904%20-%20Last%20Calendar%20Year)?Park=BRCA. Accessed January 10, 2019. 24 ———. 2019b. Bryce Canyon National Park Traffic Counts. Available at: https://irma.nps.gov/ 25 Stats/SSRSReports/Park%20Specific%20Reports/Traffic%20Counts?Park=BRCA. Accessed 26 January 10, 2019. 27 ———. 2019c. Bryce Canyon. History & Culture. Available at: https://www.nps.gov/brca/learn/history culture/index.htm. Accessed April 15, 2019. 28 29 Prior-Magee, J.S., K.G. Boykin, D.F. Bradford, W.G. Kepner, J.H. Lowry, D.L. Schrupp, K.A. Thomas, and 30 B.C. Thompson (eds.). 2007. Southwest Regional Gap Analysis Project Final Report. Moscow, 31 Idaho: U.S. Geological Survey, Gap Analysis Program. Available at: http://swregap.nmsu.edu/ 32 report/SWReGAP%20Final%20Report.pdf. Accessed March 26, 2019. 33 State Road Commission of Utah. 1960. Quitclaim Deed. July 20, 1960.

1 2	Transcon Environmental. 2018a. Cultural Resources Inventory Report. Bryce Canyon National Park's State Route 12 Emergency Slope Stabilization, Phase 2 Project. Garfield County, Utah.
3 4	———. 2018b. Biological Summary Report. State Route 12 Emergency Slope Stabilization, Phase II. Garfield County, Utah. UDOT Project No.: S-0012(43)15. PIN 15632.
5 6	———. 2018c. Preliminary Aquatic Resource Delineation Report. SR-12; Emergency Slope Stabilization; Phase 2 Project. Garfield County, Utah. UDOT Project No.: S-0012(43)15. PIN 15632.
7 8 9	U.S. Department of Agriculture, Natural Resources Conservation Service. 2018. Soil Survey Geographic (SSURGO) Database. Available at: https://www.nrcs.usda.gov/wps/portal/nrcs/detail/soils/survey/geo/?cid=nrcs142p2_053627. Accessed December 5, 2018.
10 11 12	U.S. Environmental Protection Agency (EPA). 2018a. Green Book. Utah Nonattainment/Maintenance Status for Each County by Year for All Criteria Pollutants. Available at: https://www3.epa.gov/airquality/greenbook/anayo_ut.html. Accessed November 6, 2018.
13 14	———. 2018b. EJSCREEN Report (Version 2018). Blockgroup: 490170004002, Utah, EPA Region 8. Available at: https://ejscreen.epa.gov/mapper/. Accessed January 7, 2019.
15 16 17	U.S. Fish and Wildlife Service (USFWS) 2013. Final Programmatic Biological Opinion for the Utah Department of Transportation (UDOT) Highway Preservation and Improvement Program. U.S. Fish and Wildlife Service, Utah Ecological Services.
18 19	Utah Clean Water Partnership (UCWP) 2015. Sevier River Watershed. Available at: https://www.utah cleanwater.org/sevier-river-watershed.html. Accessed November 29, 2018.
20 21	Utah Department of Environmental Quality. 2018. Utah Environmental Interactive Map. Available at: https://enviro.deq.utah.gov/. Accessed November 6, 2018.
22 23	Utah Department of Transportation (UDOT). 2013. <i>UDOT Utah Prairie Dog Surveying, Monitoring, and Reporting Protocol</i> , July 2013.
24 25	———. 2016. AADT Traffic Map. Available at: https://www.udot.utah.gov/main/f?p=100:pg:0::::V,T:, 528. Accessed November 28, 2018.
26 27 28	——. 2017a. Standard Specifications for Road and Bridge Construction. Available at: https://www.udot.utah.gov/main/uconowner.gf?n=31730316757114651. Accessed November 28, 2018.
29 30	——. 2017b. Traffic study data collected on July 21, 2017 and on August 1 and 2, 2017. Available inhouse at SWCA Environmental Consultants.
31 32 33	——. 2018a. 15643 SR-12; Emergency Slope Stabilization, Phase 2. Story Map. Project Overview. Available at: https://uplan.maps.arcgis.com/apps/MapSeries/index.html?appid= 89d5ca2d801a467fa0cd740daf33e9ee. Accessed November 28, 2018.
34 35 36 37 38	——. 2018b. Final Statewide Transportation Improvement Program 2019 - 2014. Available at: https://app.udot.utah.gov/reports/rwservlet?epm+report=epm345_stip_report.rdf+p_region= A+p_county=17+p_incld_transit=NO+p_include_sel=NO+p_draft_rept=NO+p_only_lg=NO+p_o nly_ac=NO+p_inc_subs=NO+p_tip=+p_all_status=NO+p_break_type=C+p_stip_year=2019+p_st ip_year_dft=0. Accessed January 7, 2019.

1	APPENDIX A
2	Mitigation Measures
3	

This page intentionally	left blank.		

MITIGATION MEASURES FOR UTAH STATE ROUTE 12 PROPOSED ACTION

Mitigation Measures for Historic, Archaeological, and Paleontological Resources

Because no adverse effects would occur to historic properties (that is, resources included in or eligible for the National Register of Historic Places [NRHP]), it was not necessary to consider mitigation measures under the National Historic Preservation Act. Although unidentified cultural resources could be encountered during construction, these resources might not be intact and likely would have been affected by the initial creation of State Route 12 (SR-12).

In accordance with the Utah Department of Transportation's (UDOT) Standard Specifications for Environmental Protection, if cultural resources are discovered during construction, activities in the area of the discovery will immediately stop. The construction contractor will notify UDOT of the nature and exact location of the finding and will not damage or remove the resource. Work in the area of the discovery will be delayed until UDOT evaluates the extent and cultural significance of the site in consultation with the SHPO. The course of action and the construction delay will vary depending on the nature and location of the discovery. If any previously undetected or unreported cultural features or deposits are encountered during project-related activities, these activities will be discontinued in the immediate area of the discovery and a UDOT or National Park Service (NPS) archaeologist will be consulted to evaluate their nature and significance. Construction will not resume until the contractor receives written authorization from UDOT to continue.

In accordance with the 2010 Memorandum of Understanding (MOU) between the UDOT and the Utah Geological Survey (UGS), paleontological survey or monitoring will be conducted of the Wahweap Formation between milepost 14.8 to 15.5 of SR-12 prior to construction. If it's determined there is potential to impact significant paleontological specimens, UDOT will consult with UGS to seek ways to avoid, minimize, or mitigate the impacts as described in the MOU. This could include mitigation by collection or excavation if determined appropriate.

Mitigation Measures for Vegetation Impacts

Constructing the SR-12 Phase II improvements would remove vegetation and could also introduce invasive species into the surrounding areas. To prevent further, permanent effects, temporary impacts to vegetation will be mitigated once construction is complete and no further disturbance is anticipated. Mitigation will include the following measures:

- Vegetation management plan: The park-wide vegetation management plan, completed in July 2010, directs efforts to protect and restore native plant communities while controlling the spread of invasive vegetation within the park. Specific actions in the vegetation management plan include integrated techniques (fire, mechanical, chemical, and biological control) to manage invasive plants; implementation of a sensitive species monitoring/protection program; and implementation of a restoration program.
- All fill materials brought onto the project site will be required to be clean of any chemical contamination as per Section 02056 (Embankment, Borrow, and Backfill) of UDOT's 2017 Standard Specifications For Road and Bridge Construction (UDOT 2017a). Topsoil for landscaping must also be free of weed seeds as per Section 02912 (Topsoil) of UDOT's 2017 Standard Specifications For Road and Bridge Construction (UDOT 2017a). Native topsoil that is displaced during construction will be conserved and replaced when construction is completed. Replacing native topsoil will act as a natural seed source for revegetation. Soil excavated from areas with known populations of invasive species within the project area will not be transferred and used as

- backfill in other project locations. Bryce Canyon National Park (BRCA) resource management (RM) staff will provide a species list and known locations.
- Compacted soils will be ripped, stabilized, and reseeded with seed mixes genetically native to BRCA or adjacent areas. Seed mixes must be approved by BRCA RM staff.
- Erosion-control features, such as landscape logs, wattles, and hydromulching, will be used to prevent the loss of topsoil and plant materials on steep, revegetated cut slopes or disturbed areas. Materials will be weed free and approved by the park.
- The contractor will be required to follow noxious weed mitigation and control measures
 identified in the most recent version of UDOT Special Provision Section 02924S, Invasive Weed
 Control (UDOT 2017b). All weed control will comply with the BRCA Vegetation Management Plan
 and Environmental Assessment (NPS 2010).
- Reseeding with native plants, followed by monitoring seedlings and invasive species until the
 vegetation has re-established, will mitigate direct-disturbance impacts and reduce the potential
 for weed invasions. UDOT will be responsible for monitoring and determining when vegetation
 becomes re-established.
- Removal of riparian vegetation will be minimized to the greatest extent practicable. UDOT will
 revegetate temporarily affected riparian areas with native riparian plant mixes that include
 willows and cottonwoods from native BRCA stock.
- UDOT will consider Federal Highway Administration's (FHWA) roadside best management practices that benefit pollinators as part of revegetating and long-term maintenance of the clear zone.

Mitigation Measures for Bats and Compliance with the Migratory Bird Treaty Act

- The avoidance period for removal of nesting/maternity roost substrate for all species is April 1 to August 31; therefore, tree and shrub removal will be timed to occur during the nonnesting/maternity season (September 1 to March 31). If this is not possible, the contractor will arrange for preconstruction surveys for both migratory bird and bat species to be conducted no more than 10 days before ground-disturbing activities. These surveys will be conducted by a qualified wildlife biologist of the area that will be disturbed to determine whether active bird nests are present within the project limits. Bat surveys will include an acoustic survey.
- If cutting during the specified period is not possible, a qualified wildlife biologist will need to verify the area to be cleared is without bats. Tools the biologist could use will be to 1) protect all snags and any trees that are likely by their characteristics to act as roosts until the cutting season, and 2) use acoustic surveys to supplement the biologist's assessment.
- If a nest/maternity roost is discovered during surveys, the NPS and UDOT biologist will be contacted to provide further direction.
- All lights will be directional lights pointed toward the ground (night skies lighting).
- UDOT correspondence with UDWR resulted in a recommendation that if work within sage-grouse suitable habitat needs to occur between March 1 and May 15, excessive noise would be avoided between 6 a.m. and 9 a.m. and at sundown.

Mitigation Measures for Visual Impacts

All aesthetic treatments will be completed in accordance with UDOT Policy 08C-03, Project Aesthetics and Landscaping Plan Development and Review (UDOT 2014a), and UDOT's Aesthetics Guidelines (UDOT

2014b). UDOT's policy is to set a budget for aesthetics and landscape enhancements based on the aesthetics guidelines. The aesthetic features considered during the final design phase of the project could include lighting; vegetation and plantings; the color of bridges, structures, and retaining walls; and other architectural features such as railings.

Aesthetic treatments are typically evaluated during the final design phase of the project after an alternative is selected in the project's Finding of No Significance and funding has been allocated for the project. UDOT will coordinate with the local municipalities to determine whether the desired aesthetics can be implemented within the project budget.

Best Practices for Night Skies

Incorporated by reference the Bryce Canyon National Park International Dark Sky Park Application and Lighting Management Plan (NPS 2019). Best practices include the following:

- · Light only where it is needed
- Light only when it is needed
- Shield lights and direct them downward
- Select lamps with warmer colors
- Use less light
- Select most energy efficient lamps and fixtures (pg. 34)

Mitigation Measures for Noise Impacts

To reduce temporary noise impacts associated with construction, the contractor will comply with all state and local regulations relating to construction noise. Construction noise impacts will be minimized in accordance to Part 3.6 of Section 01355 (Environmental Compliance) of UDOT's 2017 Standard Specifications For Road and Bridge Construction (UDOT 2017a), which requires avoidance of activities that exceed specified noise levels and avoiding work on Sundays or holidays.

Mitigation Measures for Water Quality and Water Quantity

A Utah Pollutant Discharge Elimination System General Stormwater Discharge Permit would be required. As part of the requirements of the permit, the contractor would be required to develop and implement a stormwater pollution prevention plan. The plan would identify measures to prevent impacts to receiving waters from construction activities including site grading, materials handling and storage, fueling, and equipment maintenance.

Literature Cited

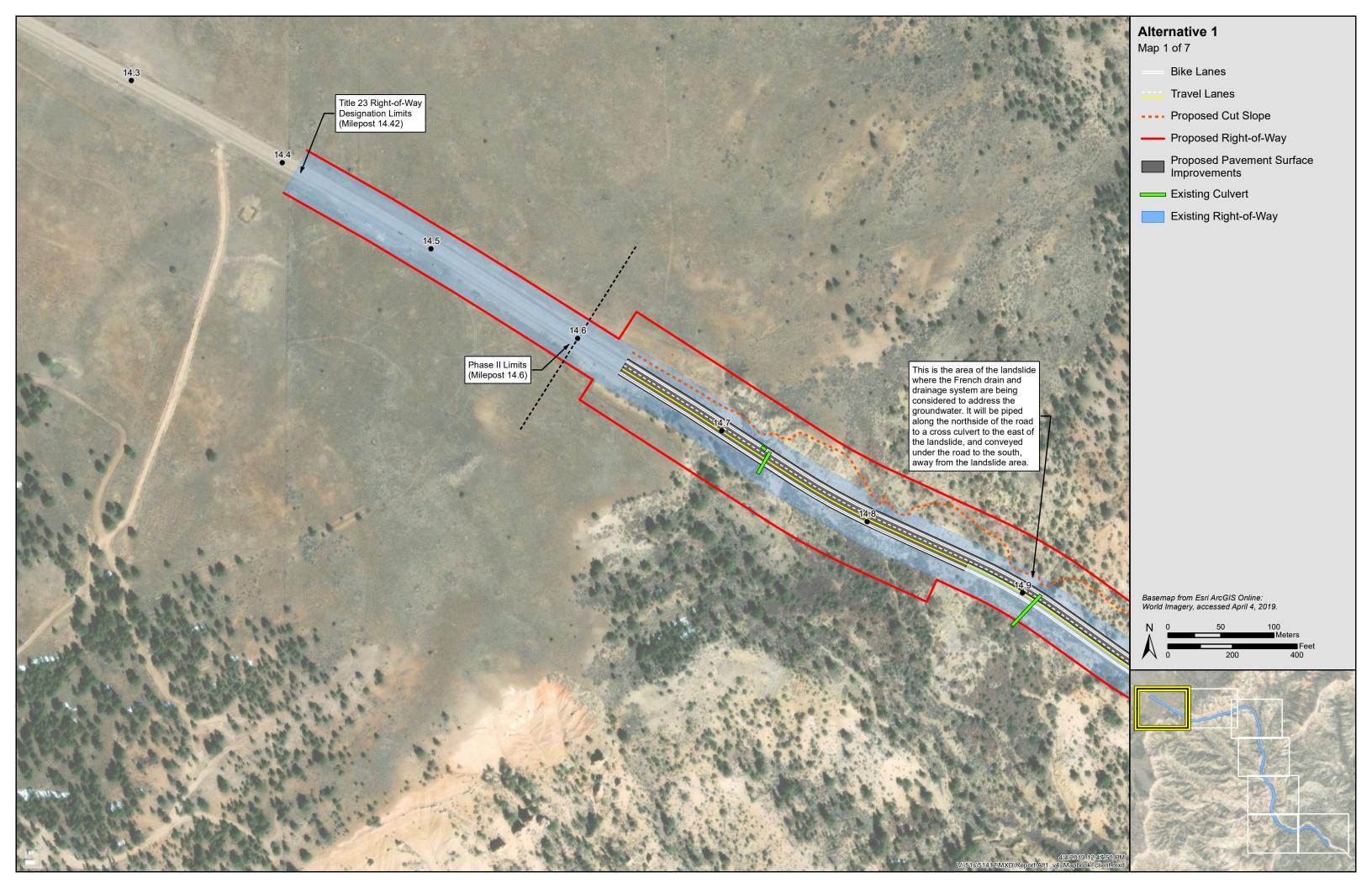
- Fertig, W., R. Black, and P. Wolken. 2005. *Range-wide Status Review of Ute Ladies'-Tresses* (Spiranthes diluvialis). Prepared for the United States Fish and Wildlife Service and Central Utah Water Conservancy District. 21 pp.
- National Park Service. 2010. Vegetation Management Plan and Environmental Assessment. April 2010.

 Available at:

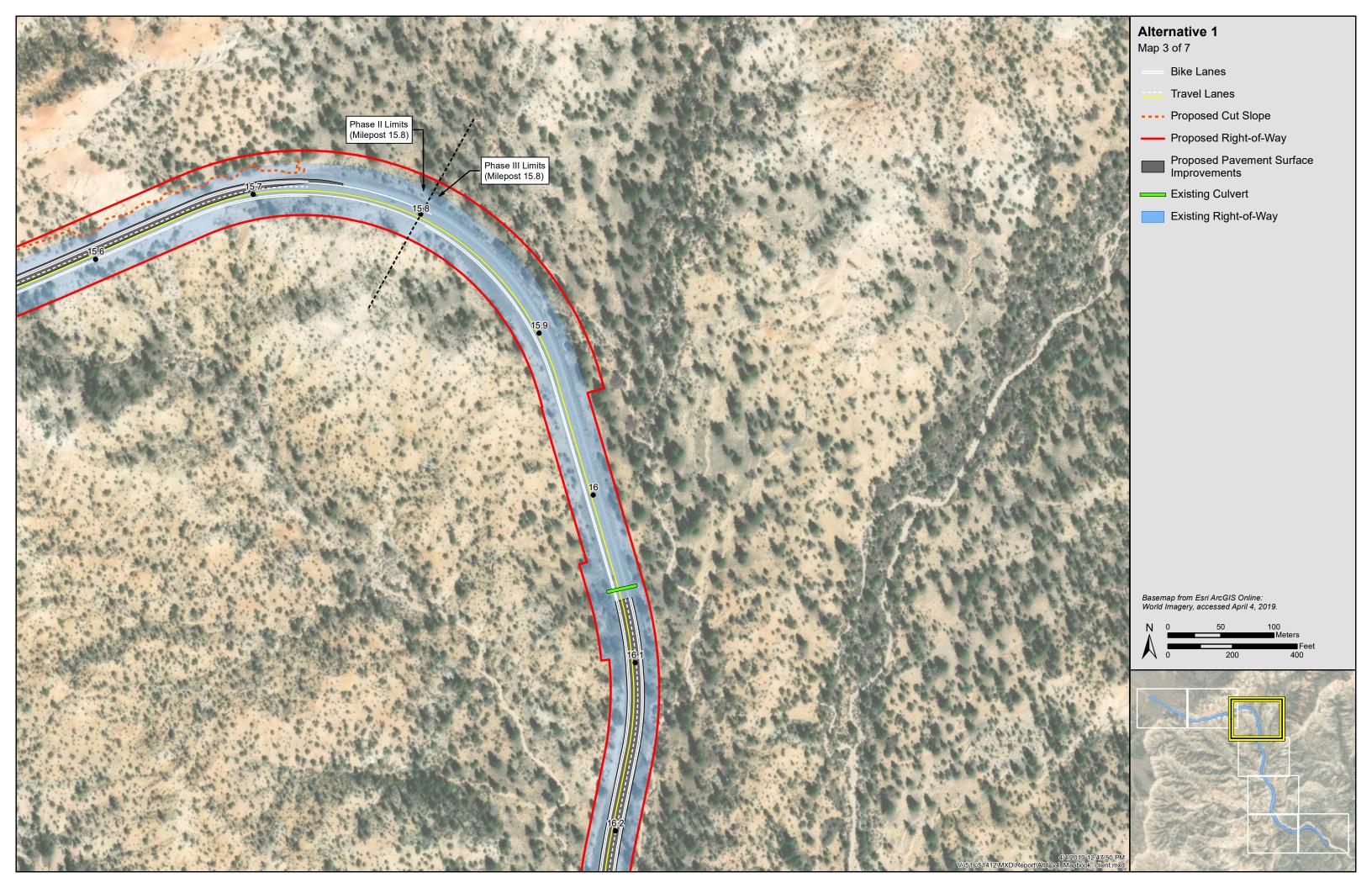
 https://www.nps.gov/brca/learn/management/upload/VegetationManagementPlanEA041310.
 pdf. Accessed March 8, 2019.
- ———. 2019. Bryce Canyon National Park International Dark Sky Park Application and Lighting Management Plan.
- Romin, L.A., and J.A. Muck. 2002. *Utah Field Office Guidelines for Raptor Protection from Human and Land Use Disturbances*. Available at: https://www.fws.gov/utahfieldoffice/Documents/MigBirds/Raptor%20Guidelines%20(v%20March%2020,%202002).pdf. Accessed April 15, 2019.
- Transcon Environmental. 2018. *Biological Summary Report. State Route 12 Emergency Slope Stabilization, Phase II. Garfield County, Utah.* UDOT Project No.: S-0012(43)15. PIN 15632.
- U.S. Fish and Wildlife Service (USFWS). 2015. 2015 Ute ladies'-tresses Survey Protocol Overview. PowerPoint. Available at: https://www.fws.gov/utahfieldoffice/Documents/Plants/2015/2015%20Ute%20ladies%27-tresses%20Survey%20Protocol%20Overview%20(1).pptx. Accessed April 15, 2019.
- Utah Department of Transportation (UDOT). 2014a. Project Aesthetics and Landscaping Plan Development and Review. Available at: https://www.udot.utah.gov/main/uconowner.gf?n=12186127831950248. Accessed April 15, 2019.
- ———. 2014b. *UDOT Aesthetics Guidelines*. Available at: https://www.udot.utah.gov/main/uconowner.gf?n=5361113714159942. Accessed April 15, 2019.
- ———. 2017a. 2017 Standard Specifications For Road and Bridge Construction. Available at: https://www.udot.utah.gov/main/uconowner.gf?n=31730316757114651. Accessed April 12, 2019.
- ———. 2017b. 2017 Special Provisions. 02924S Invasive Weed Control Department Special Provision. Available at: https://www.udot.utah.gov/main/f?p=100:pg:0:::1:T,V:4732. Accessed April 12, 2019.

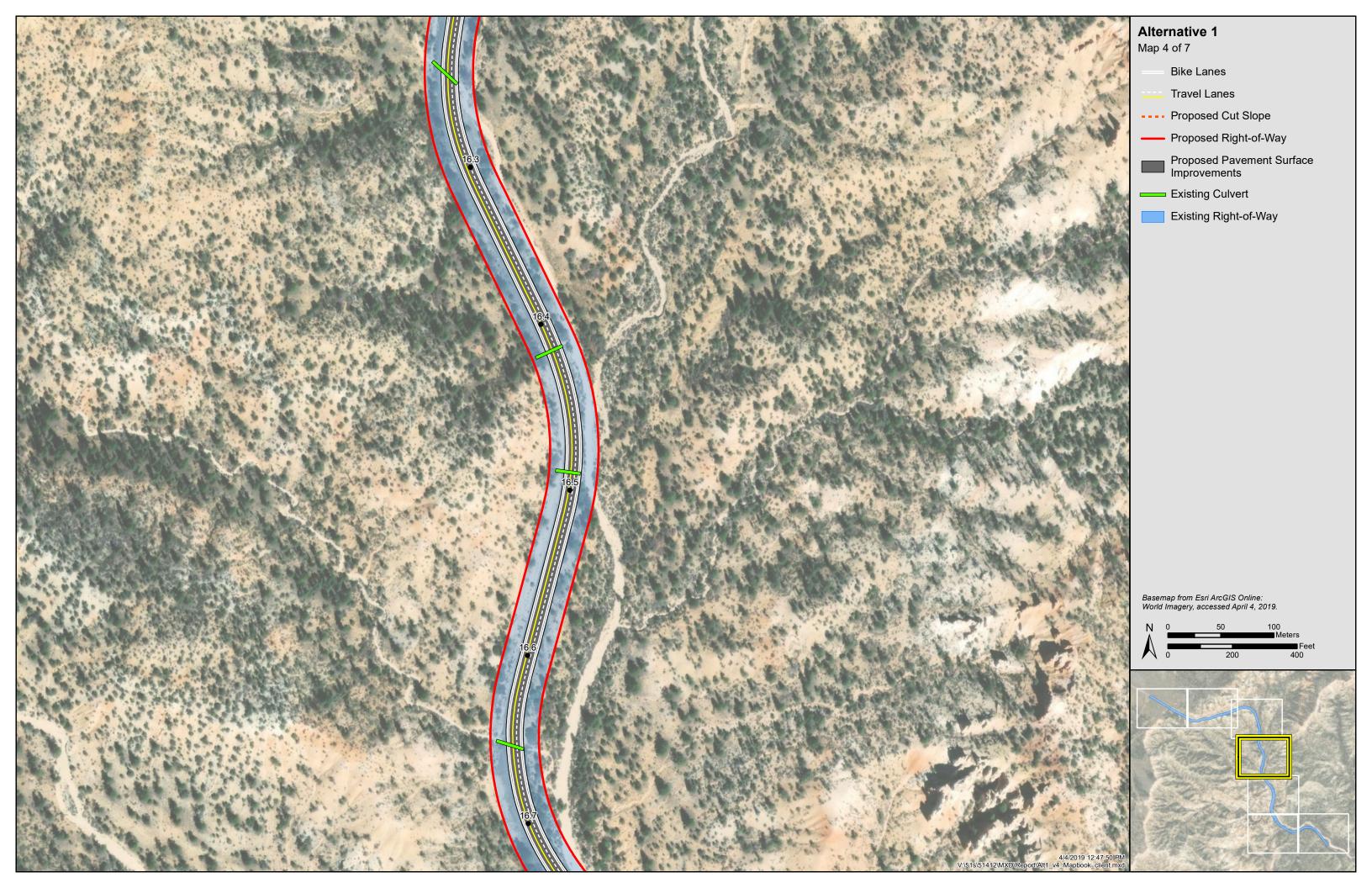
1	APPENDIX B
2	Alternatives Maps
3	

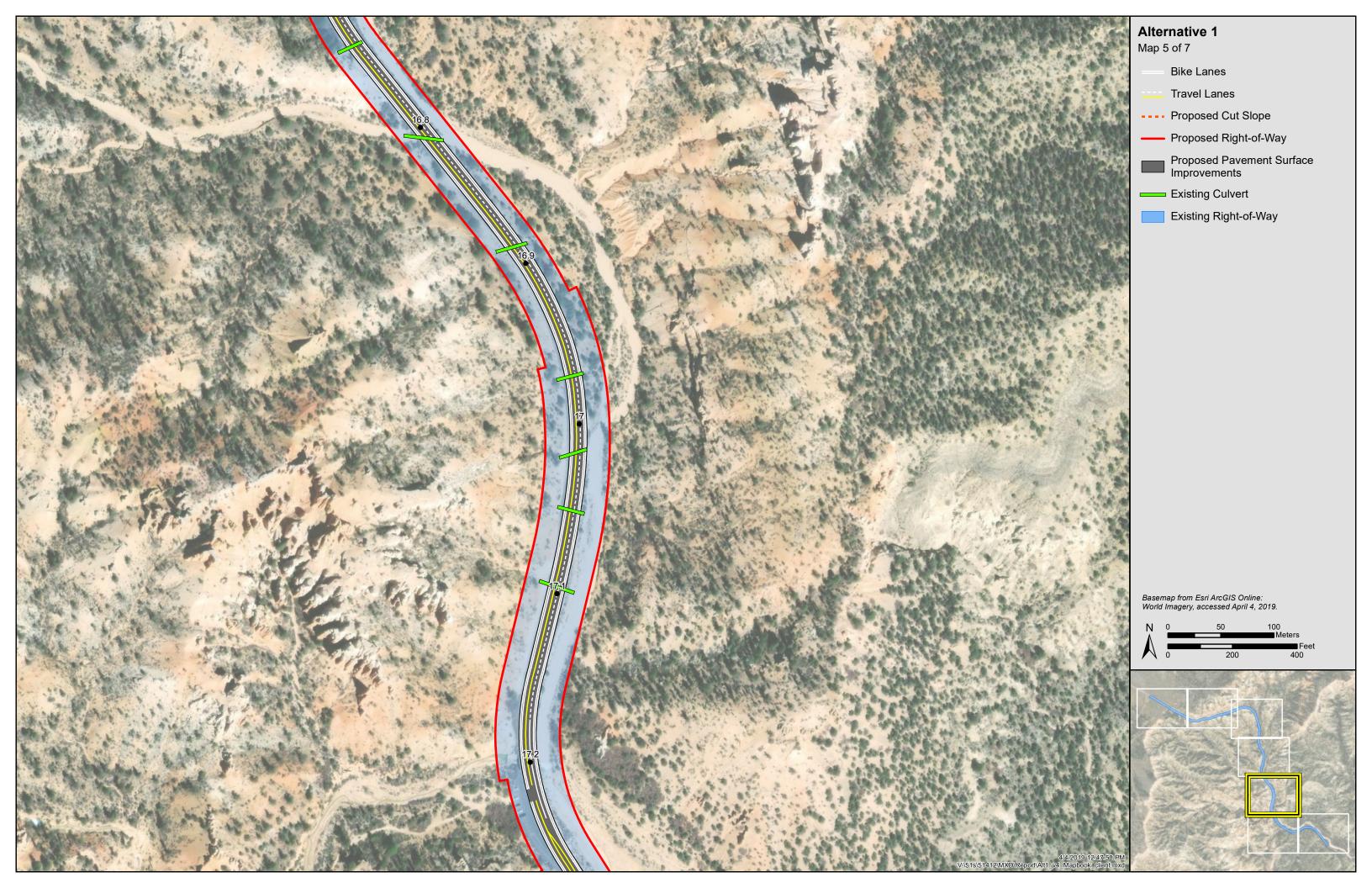
This page intentionally le	eft blank.		

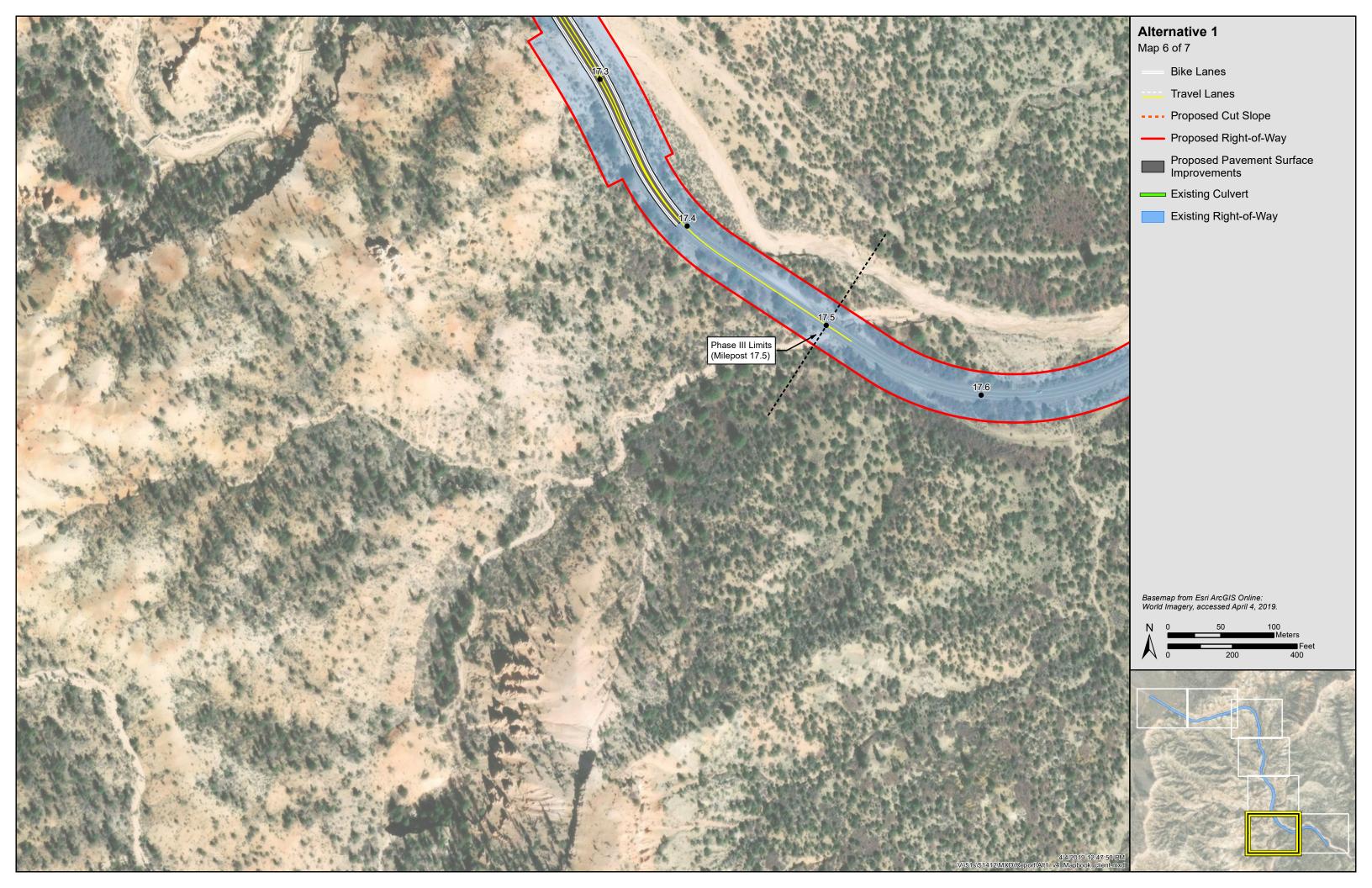




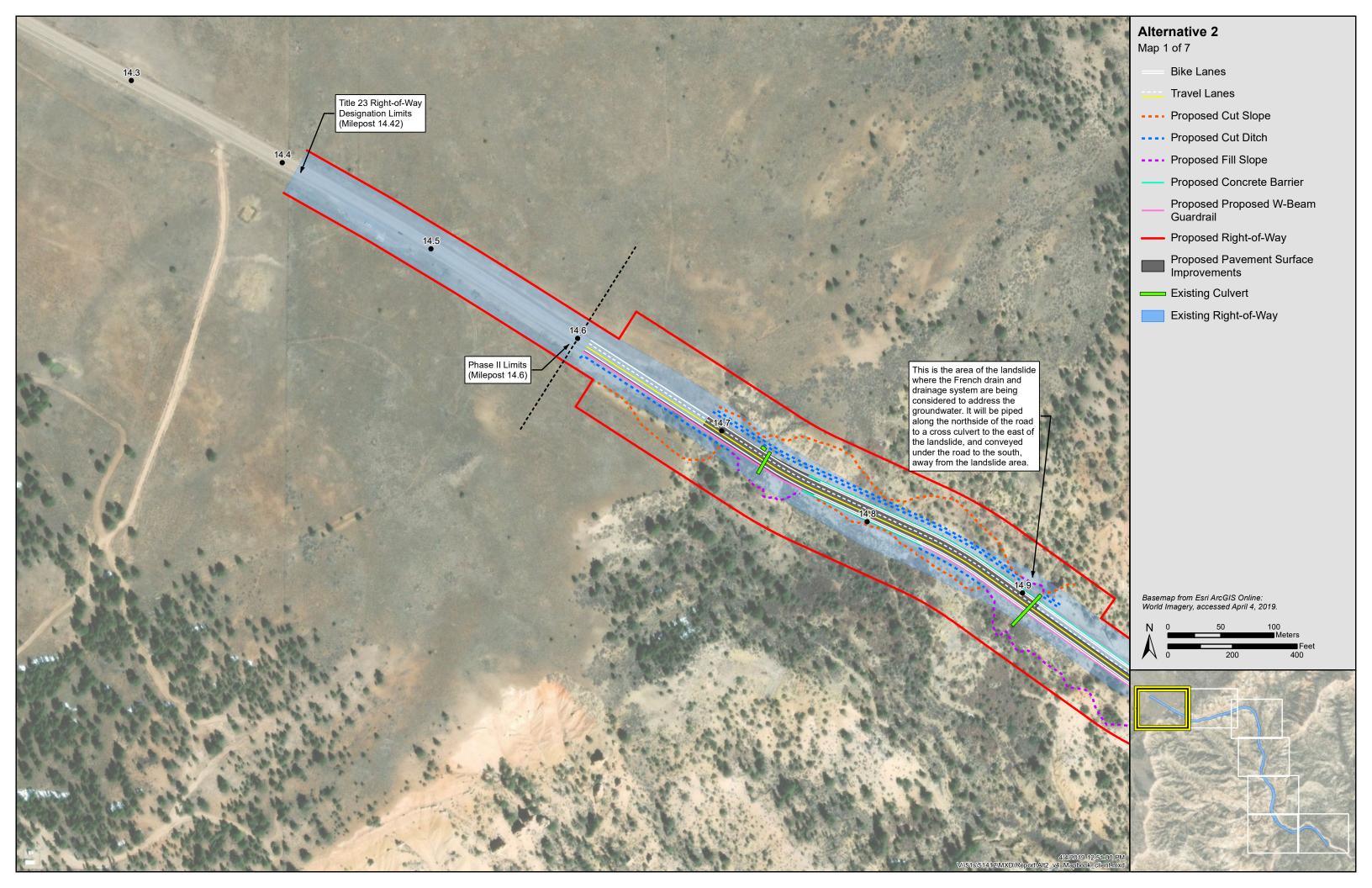


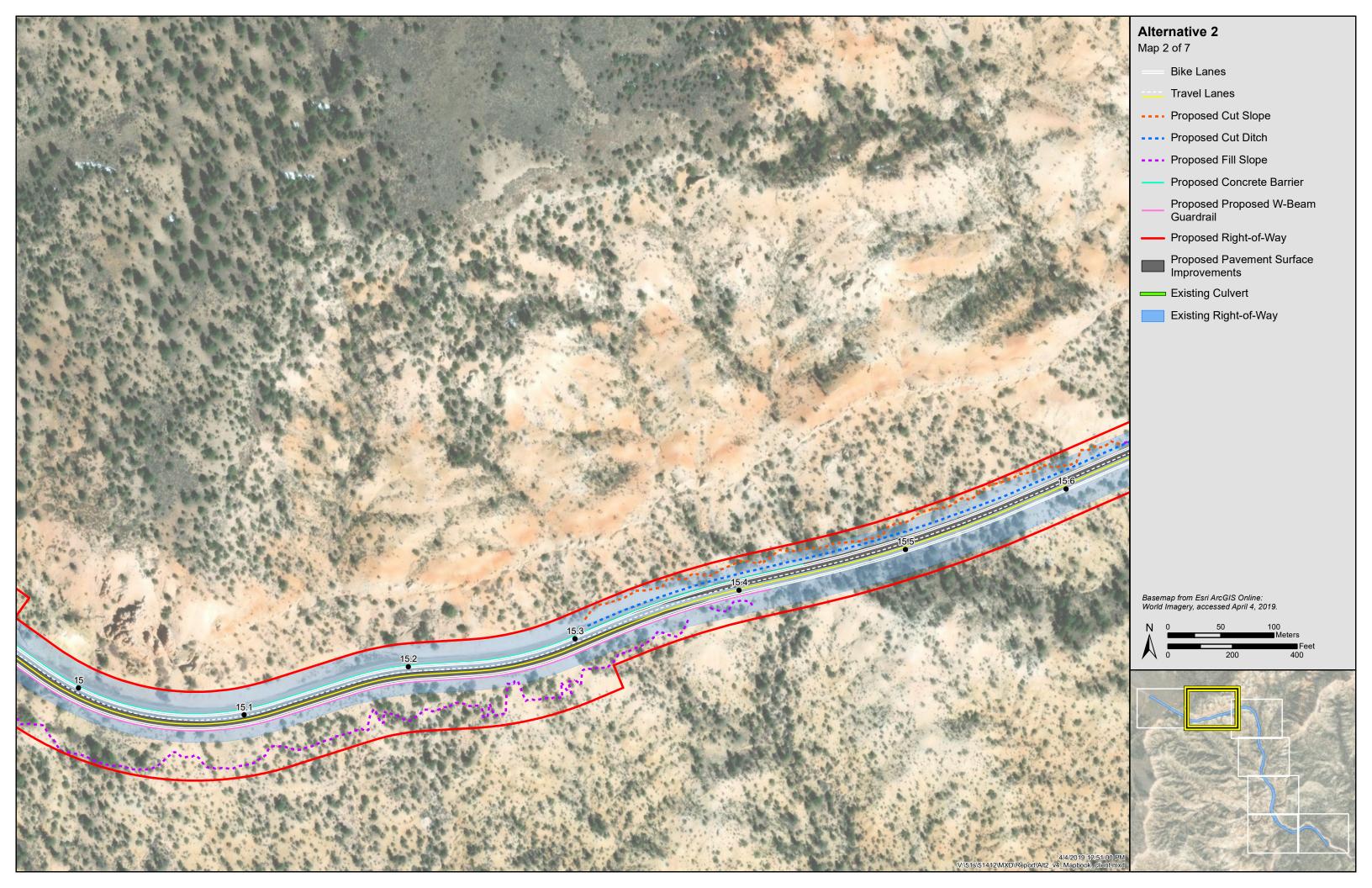


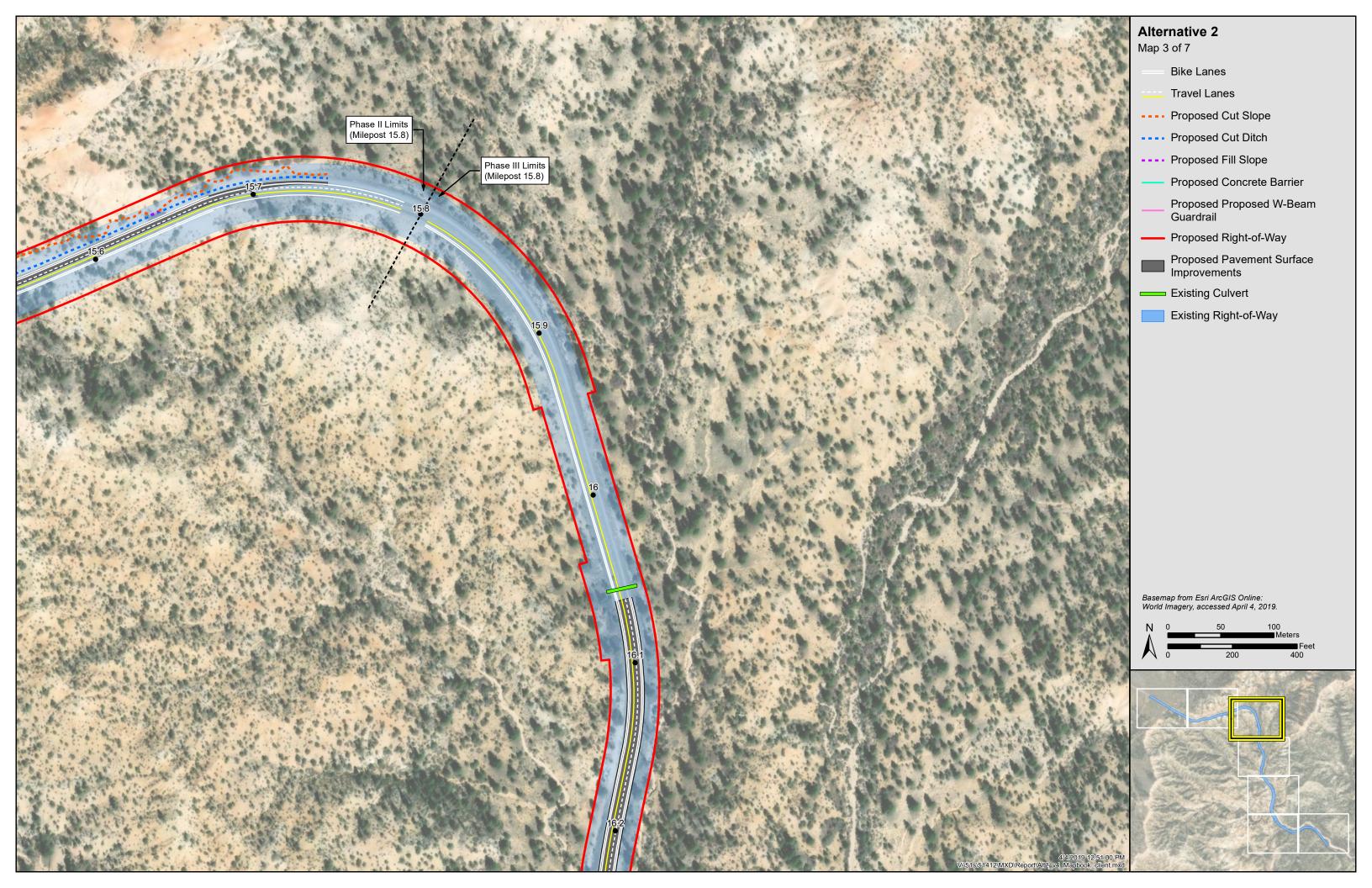


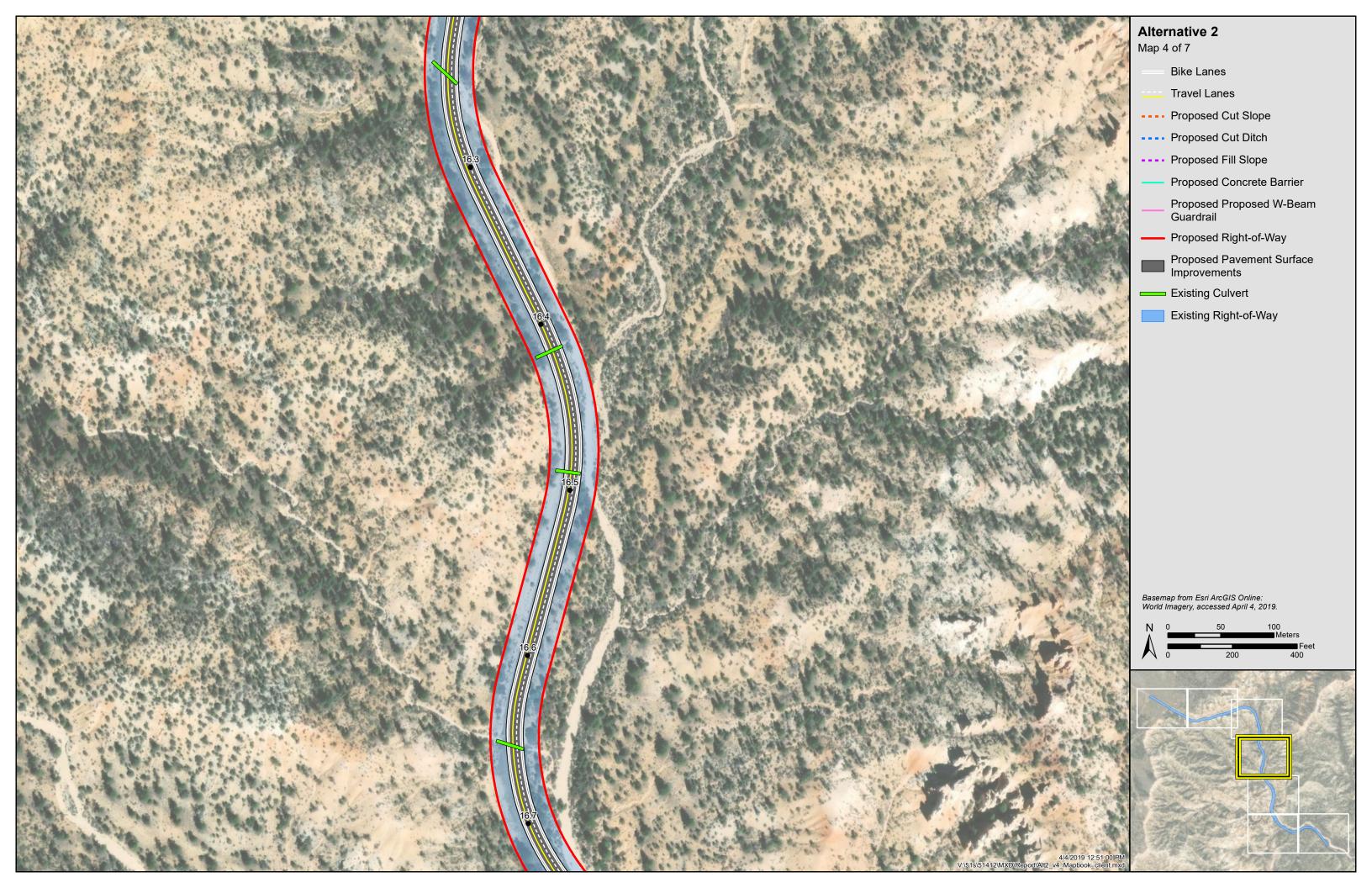


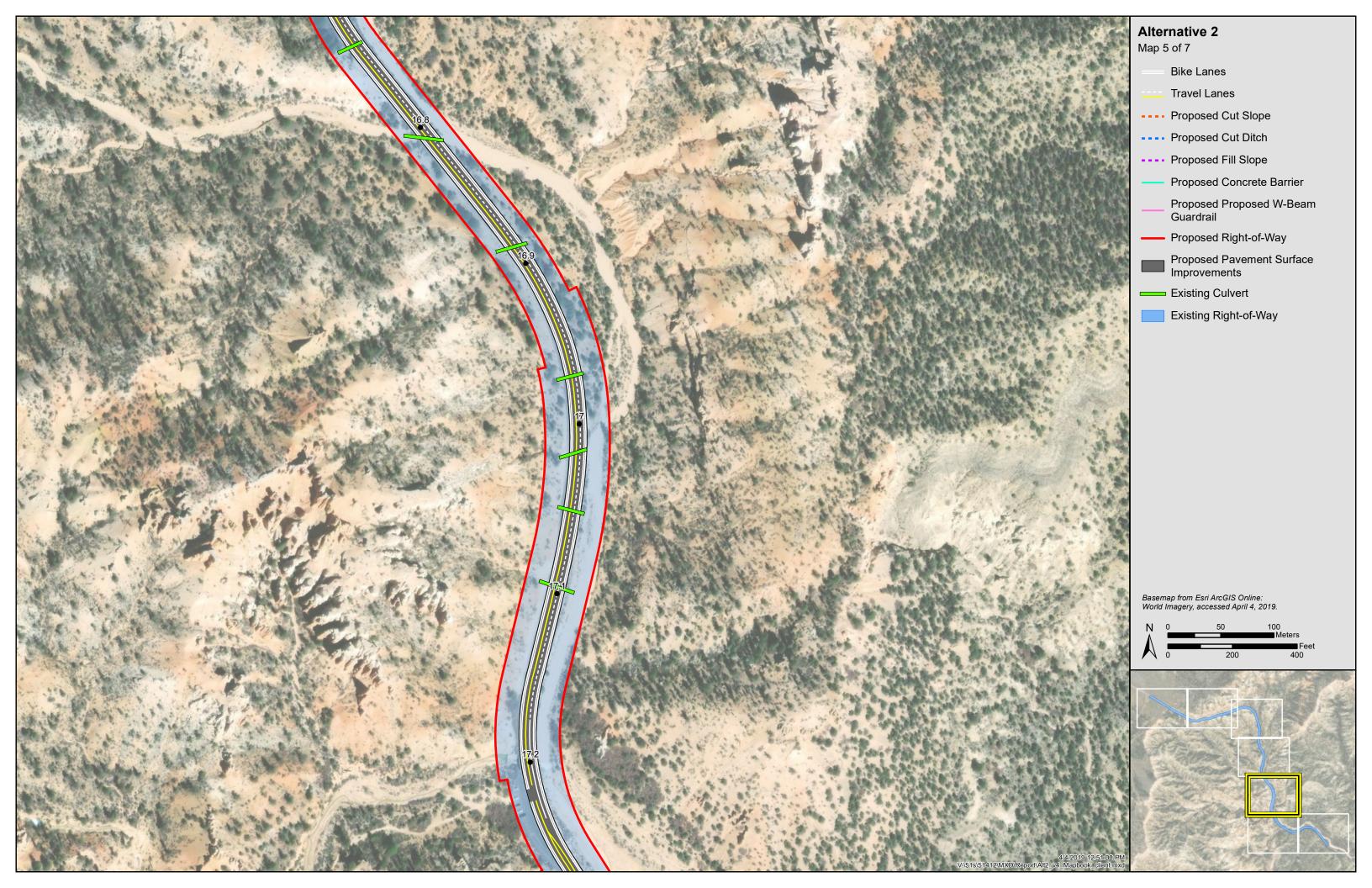






























State Route 12 Road Stabilization and Improvements

1	APPENDIX C
2	Agency Coordination
3	

State Route 12 Road Stabilization and Improvements

This page intentionally left blank.							



Memorandum

Environmental Services

DATE: February 14, 2019

FROM: Matt Howard, Natural Resources Manager

SUBJECT: State Route 12 Emergency Slope Stabilization, Phase II, PIN 15632

I have reviewed the biological summary for State Route 12 Emergency Slope Stabilization Phase II in Garfield County, Utah concerning potential impacts to species protected by the Endangered Species Act (ESA) and concur with its findings. Based on the summary's findings, the stabilization project would have a No Effect determination on species protected under the ESA. If any tree removal is necessary, it should take place outside of the nesting season for most migratory birds (April 15-August 31). If removal is to take place within that period, a nest survey conducted by a UDOT-approved biologist would be required and any nests would need to be avoided until a biologist has determined that all nesting birds have fledged. If these measures are followed, the project would not result in take under the MBTA or BGEPA.

I have also evaluated the project for impacts to greater sage-grouse. The project takes place within the Parker Mountain/Emery SGMA, though only one tenth of a mile (14.6 to 14.7) of the project takes place within suitable habitat for sage-grouse. After corresponding with UDWR, it was recommended that if work within the suitable habitat identified above needs to occur between March 1 and May 15, excessive noise be avoided between 6 AM and 9 AM and at sundown.

Sincerely,

Matt Howard

Natural Resource Manager



DEPARTMENT OF NATURAL RESOURCES

MICHAEL R. STYLER Executive Director

Utah Geological Survey
RICHARD G. ALLIS
State Geologist Division Director

June 12, 2017

Everett Bassett
Transcon Environmental
579 West Galena Park Place, Unit 102
Draper UT 84020

RE:

Paleontological file search and recommendations for the UDOT SR-12 Landslide Road Improvement Project, Garfield County, Utah

U.C.A. 79-3-508 (Paleontological) Compliance; Request for Confirmation of Literature Search according to the UDOT/UGS Memorandum of Understanding.

Dear Everett:

I have conducted a paleontological file search for the SR-12 Landslide Road Improvement Project in response to your request of June 12, 2017. This project qualifies for treatment under the UDOT/UGS executed Memorandum of Understanding.

There are numerous paleontological localities recorded in our files in or near this project area, consisting vertebrate and invertebrate fossils from the Cretaceous Wahweap Formation. The Wahweap Formation that is exposed here has a high potential for yielding significant fossil localities (PFYC 4). We therefore recommend a paleontological evaluation to determine and mitigate any potential impacts to paleontological resources that may occur as a result of this road improvement project.

If you have any questions, please call me at (801) 537-3311.

Sincerely,

Martha Hayden

Paleontological Assistant





GARY R. HERBERT Governor

SPENCER J. COX Lieutenant Governor

DEPARTMENT OF TRANSPORTATION

CARLOS M. BRACERAS, P.E. Executive Director

SHANE M. MARSHALL, P.E. Deputy Director of Engineering and Operations

TERIANNE S. NEWELL, P.E.
Deputy Director of Planning and Investment

October 9, 2018

Mr. Luke Dunkin Ute Indian Tribe of the Uintah & Ouray Reservation P.O. Box 190 Fort Duchesne, UT 84026

RE: UDOT Project No. F-0012(43)15; SR-12 Emergency Stabilization Phase 2, Garfield County, Utah (PIN

15632).

Notification of Project and Invitation to be a Section 106 Consulting Party

Dear Mr. Dunkin,

The Utah Department of Transportation (UDOT) is preparing to undertake the subject project. The Utah Department of Transportation (UDOT) is preparing to undertake the subject federally-funded project, which includes lands within the Bryce Canyon National Park (BRCA). UDOT intends to prepare a state environmental assessment (SES) and conduct necessary environmental studies to evaluate potential transportation solutions for the proposed project. The UDOT and BRCA have agreed to be joint lead agencies in relation to the EA process under the National Environmental Policy Act, but as specified in Section 36 CFR 800.2(a)(2), have agreed that UDOT be designated the lead federal agency for compliance with 36CFR Part 800.

In accordance with Parts 3.1.1 and 3.2 of the Memorandum of Understanding Between the Federal Highway Administration and the Utah Department of Transportation Concerning State of Utah's Participation in the Surface Transportation Project Delivery Program Pursuant to 23 USC §327 (executed January 17, 2017), the UDOT assumes responsibility, assigned by the Federal Highway Administration (FHWA), for ensuring compliance with Section 106 of the NHPA and with Section 4(f) of the DOT Act of 1966, as amended. FHWA retains the responsibility for government-to-government consultation with Indian Tribes and this notification is sent on behalf of FHWA. Direct government-to-government consultation with FHWA is available upon request.

In compliance with Section 106 of the National Historic Preservation Act, we request that you review the information in this letter and enclosed project information to determine if there are any historic properties of traditional religious and/or cultural importance that may be affected by the proposed undertaking. If you feel that there are any historic properties that may be impacted, we request your notification as such and your participation as a consulting party during the development of the environmental document. Please be assured that, in accordance with confidentiality and disclosure stipulations in Section 304 of the NHPA, the UDOT will maintain strict confidentiality about certain types of information regarding traditional religious and/or cultural places that may be affected by this proposed undertaking.

The area of potential effects (APE) for the Project is best illustrated in the enclosed Project APE Map. The APE for cultural resources will include the proposed footprint of all active project alternatives as well as the land transfer (see attached map). The APE for the roadway is approximately 3.5 miles long will be an average of 200 feet wide, with additional APE to include areas to the north and south of the roadway necessary for cuts/fills. This APE will accommodate any grading, cutting, or filling needed to install project components and blend improvements with the existing environment.

An intensive-level archaeological inventory was conducted for the entire APE in October 2017 during a previous phase of the project. This survey was completed by Transcon Environmental Inc. under UDSH project number U17TN0780 but was not previously submitted for consultation. Considering this recent survey additional identification efforts are not anticipated to complete the current project. The survey report will be submitted to the SHPO with the Determination of Eligibility document. A copy of the cultural resources inventory results report will be kept on file at the UDOT Region Four Headquarters as well as BRCA and will be available for your review upon request.

At your request, the FHWA and the UDOT staff will be available to meet with you to discuss any concerns you might have about the project. Should you have any questions or concerns about this project and/or wish to be a consulting party, feel free to contact me at 801-910-2035 or lizrobinson@utah.gov. We would also appreciate any suggestions you might have about other groups or individuals that we should contact regarding this project or ways that we may more effectively consult with your Tribe/Band.

To facilitate our consultation with you regarding this project, we would greatly appreciate a response to this letter within 30 days of receipt.

Thank you for your attention to this project notification and any comments you may have.

Sincerely,

Liz Robinson

Cultural Resources Program Manager

UDOT Central Environmental

Elijat min

Enclosures

cc: Ms. Betsy Chapoose, Director, Cultural Rights & Protection



GARY R. HERBERT Governor

SPENCER J. COX Lieutenant Governor

DEPARTMENT OF TRANSPORTATION

CARLOS M. BRACERAS, P.E. Executive Director

SHANE M. MARSHALL, P.E. Deputy Director of Engineering and Operations

TERIANNE S. NEWELL, P.E.
Deputy Director of Planning and Investment

October 9, 2018

Ms. Betsy Chapoose Ute Indian Tribe of the Uintah & Ouray Reservation P.O. Box 190 Fort Duchesne, UT 84026

RE: UDOT Project No. F-0012(43)15; SR-12 Emergency Stabilization Phase 2, Garfield County, Utah (PIN

15632).

Notification of Project and Invitation to be a Section 106 Consulting Party

Dear Ms. Chapoose,

The Utah Department of Transportation (UDOT) is preparing to undertake the subject project. The Utah Department of Transportation (UDOT) is preparing to undertake the subject federally-funded project, which includes lands within the Bryce Canyon National Park (BRCA). UDOT intends to prepare a state environmental assessment (SES) and conduct necessary environmental studies to evaluate potential transportation solutions for the proposed project. The UDOT and BRCA have agreed to be joint lead agencies in relation to the EA process under the National Environmental Policy Act, but as specified in Section 36 CFR 800.2(a)(2), have agreed that UDOT be designated the lead federal agency for compliance with 36CFR Part 800.

In accordance with Parts 3.1.1 and 3.2 of the Memorandum of Understanding Between the Federal Highway Administration and the Utah Department of Transportation Concerning State of Utah's Participation in the Surface Transportation Project Delivery Program Pursuant to 23 USC §327 (executed January 17, 2017), the UDOT assumes responsibility, assigned by the Federal Highway Administration (FHWA), for ensuring compliance with Section 106 of the NHPA and with Section 4(f) of the DOT Act of 1966, as amended. FHWA retains the responsibility for government-to-government consultation with Indian Tribes and this notification is sent on behalf of FHWA. Direct government-to-government consultation with FHWA is available upon request.

In compliance with Section 106 of the National Historic Preservation Act, we request that you review the information in this letter and enclosed project information to determine if there are any historic properties of traditional religious and/or cultural importance that may be affected by the proposed undertaking. If you feel that there are any historic properties that may be impacted, we request your notification as such and your participation as a consulting party during the development of the environmental document. Please be assured that, in accordance with confidentiality and disclosure stipulations in Section 304 of the NHPA, the UDOT will maintain strict confidentiality about certain types of information regarding traditional religious and/or cultural places that may be affected by this proposed undertaking.

The area of potential effects (APE) for the Project is best illustrated in the enclosed Project APE Map. The APE for cultural resources will include the proposed footprint of all active project alternatives as well as the land transfer (see attached map). The APE for the roadway is approximately 3.5 miles long will be an average of 200 feet wide, with additional APE to include areas to the north and south of the roadway necessary for cuts/fills. This APE will accommodate any grading, cutting, or filling needed to install project components and blend improvements with the existing environment.

An intensive-level archaeological inventory was conducted for the entire APE in October 2017 during a previous phase of the project. This survey was completed by Transcon Environmental Inc. under UDSH project number U17TN0780 but was not previously submitted for consultation. Considering this recent survey additional identification efforts are not anticipated to complete the current project. The survey report will be submitted to the SHPO with the Determination of Eligibility document. A copy of the cultural resources inventory results report will be kept on file at the UDOT Region Four Headquarters as well as BRCA and will be available for your review upon request.

At your request, the FHWA and the UDOT staff will be available to meet with you to discuss any concerns you might have about the project. Should you have any questions or concerns about this project and/or wish to be a consulting party, feel free to contact me at 801-910-2035 or lizrobinson@utah.gov. We would also appreciate any suggestions you might have about other groups or individuals that we should contact regarding this project or ways that we may more effectively consult with your Tribe/Band.

To facilitate our consultation with you regarding this project, we would greatly appreciate a response to this letter within 30 days of receipt.

Thank you for your attention to this project notification and any comments you may have.

Sincerely,

Liz Robinson

Cultural Resources Program Manager

UDOT Central Environmental

Elijat min

Enclosures

cc: Mr. Luke Dunkin, Chairperson



GARY R. HERBERT Governor

SPENCER J. COX Lieutenant Governor

DEPARTMENT OF TRANSPORTATION

CARLOS M. BRACERAS, P.E. Executive Director

SHANE M. MARSHALL, P.E. Deputy Director of Engineering and Operations

TERIANNE S. NEWELL, P.E.
Deputy Director of Planning and Investment

October 9, 2018

Mr. Clement Frost Southern Ute Indian Tribe P.O. Box 737 Ignacio, CO 81137

RE: UDOT Project No. F-0012(43)15; SR-12 Emergency Stabilization Phase 2, Garfield County, Utah (PIN

15632).

Notification of Project and Invitation to be a Section 106 Consulting Party

Dear Mr. Frost,

The Utah Department of Transportation (UDOT) is preparing to undertake the subject project. The Utah Department of Transportation (UDOT) is preparing to undertake the subject federally-funded project, which includes lands within the Bryce Canyon National Park (BRCA). UDOT intends to prepare a state environmental assessment (SES) and conduct necessary environmental studies to evaluate potential transportation solutions for the proposed project. The UDOT and BRCA have agreed to be joint lead agencies in relation to the EA process under the National Environmental Policy Act, but as specified in Section 36 CFR 800.2(a)(2), have agreed that UDOT be designated the lead federal agency for compliance with 36CFR Part 800.

In accordance with Parts 3.1.1 and 3.2 of the Memorandum of Understanding Between the Federal Highway Administration and the Utah Department of Transportation Concerning State of Utah's Participation in the Surface Transportation Project Delivery Program Pursuant to 23 USC §327 (executed January 17, 2017), the UDOT assumes responsibility, assigned by the Federal Highway Administration (FHWA), for ensuring compliance with Section 106 of the NHPA and with Section 4(f) of the DOT Act of 1966, as amended. FHWA retains the responsibility for government-to-government consultation with Indian Tribes and this notification is sent on behalf of FHWA. Direct government-to-government consultation with FHWA is available upon request.

In compliance with Section 106 of the National Historic Preservation Act, we request that you review the information in this letter and enclosed project information to determine if there are any historic properties of traditional religious and/or cultural importance that may be affected by the proposed undertaking. If you feel that there are any historic properties that may be impacted, we request your notification as such and your participation as a consulting party during the development of the environmental document. Please be assured that, in accordance with confidentiality and disclosure stipulations in Section 304 of the NHPA, the UDOT will maintain strict confidentiality about certain types of information regarding traditional religious and/or cultural places that may be affected by this proposed undertaking.

The area of potential effects (APE) for the Project is best illustrated in the enclosed Project APE Map. The APE for cultural resources will include the proposed footprint of all active project alternatives as well as the land transfer (see attached map). The APE for the roadway is approximately 3.5 miles long will be an average of 200 feet wide, with additional APE to include areas to the north and south of the roadway necessary for cuts/fills. This APE will accommodate any grading, cutting, or filling needed to install project components and blend improvements with the existing environment.

An intensive-level archaeological inventory was conducted for the entire APE in October 2017 during a previous phase of the project. This survey was completed by Transcon Environmental Inc. under UDSH project number U17TN0780 but was not previously submitted for consultation. Considering this recent survey additional identification efforts are not anticipated to complete the current project. The survey report will be submitted to the SHPO with the Determination of Eligibility document. A copy of the cultural resources inventory results report will be kept on file at the UDOT Region Four Headquarters as well as BRCA and will be available for your review upon request.

At your request, the FHWA and the UDOT staff will be available to meet with you to discuss any concerns you might have about the project. Should you have any questions or concerns about this project and/or wish to be a consulting party, feel free to contact me at 801-910-2035 or lizrobinson@utah.gov. We would also appreciate any suggestions you might have about other groups or individuals that we should contact regarding this project or ways that we may more effectively consult with your Tribe/Band.

To facilitate our consultation with you regarding this project, we would greatly appreciate a response to this letter within 30 days of receipt.

Thank you for your attention to this project notification and any comments you may have.

Sincerely,

Liz Robinson

Cultural Resources Program Manager

UDOT Central Environmental

Elijah Min

Enclosures

cc: Ms. Elise Redd



GARY R. HERBERT Governor

SPENCER J. COX Lieutenant Governor

DEPARTMENT OF TRANSPORTATION

CARLOS M. BRACERAS, P.E. Executive Director

SHANE M. MARSHALL, P.E. Deputy Director of Engineering and Operations

TERIANNE S. NEWELL, P.E.
Deputy Director of Planning and Investment

October 9, 2018

Ms. Elise Redd Southern Ute Indian Tribe P.O. Box 737 Ignacio, CO 81137

RE: UDOT Project No. F-0012(43)15; SR-12 Emergency Stabilization Phase 2, Garfield County, Utah (PIN

15632).

Notification of Project and Invitation to be a Section 106 Consulting Party

Dear Ms. Redd,

The Utah Department of Transportation (UDOT) is preparing to undertake the subject project. The Utah Department of Transportation (UDOT) is preparing to undertake the subject federally-funded project, which includes lands within the Bryce Canyon National Park (BRCA). UDOT intends to prepare a state environmental assessment (SES) and conduct necessary environmental studies to evaluate potential transportation solutions for the proposed project. The UDOT and BRCA have agreed to be joint lead agencies in relation to the EA process under the National Environmental Policy Act, but as specified in Section 36 CFR 800.2(a)(2), have agreed that UDOT be designated the lead federal agency for compliance with 36CFR Part 800.

In accordance with Parts 3.1.1 and 3.2 of the Memorandum of Understanding Between the Federal Highway Administration and the Utah Department of Transportation Concerning State of Utah's Participation in the Surface Transportation Project Delivery Program Pursuant to 23 USC §327 (executed January 17, 2017), the UDOT assumes responsibility, assigned by the Federal Highway Administration (FHWA), for ensuring compliance with Section 106 of the NHPA and with Section 4(f) of the DOT Act of 1966, as amended. FHWA retains the responsibility for government-to-government consultation with Indian Tribes and this notification is sent on behalf of FHWA. Direct government-to-government consultation with FHWA is available upon request.

In compliance with Section 106 of the National Historic Preservation Act, we request that you review the information in this letter and enclosed project information to determine if there are any historic properties of traditional religious and/or cultural importance that may be affected by the proposed undertaking. If you feel that there are any historic properties that may be impacted, we request your notification as such and your participation as a consulting party during the development of the environmental document. Please be assured that, in accordance with confidentiality and disclosure stipulations in Section 304 of the NHPA, the UDOT will maintain strict confidentiality about certain types of information regarding traditional religious and/or cultural places that may be affected by this proposed undertaking.

The area of potential effects (APE) for the Project is best illustrated in the enclosed Project APE Map. The APE for cultural resources will include the proposed footprint of all active project alternatives as well as the land transfer (see attached map). The APE for the roadway is approximately 3.5 miles long will be an average of 200 feet wide, with additional APE to include areas to the north and south of the roadway necessary for cuts/fills. This APE will accommodate any grading, cutting, or filling needed to install project components and blend improvements with the existing environment.

An intensive-level archaeological inventory was conducted for the entire APE in October 2017 during a previous phase of the project. This survey was completed by Transcon Environmental Inc. under UDSH project number U17TN0780 but was not previously submitted for consultation. Considering this recent survey additional identification efforts are not anticipated to complete the current project. The survey report will be submitted to the SHPO with the Determination of Eligibility document. A copy of the cultural resources inventory results report will be kept on file at the UDOT Region Four Headquarters as well as BRCA and will be available for your review upon request.

At your request, the FHWA and the UDOT staff will be available to meet with you to discuss any concerns you might have about the project. Should you have any questions or concerns about this project and/or wish to be a consulting party, feel free to contact me at 801-910-2035 or lizrobinson@utah.gov. We would also appreciate any suggestions you might have about other groups or individuals that we should contact regarding this project or ways that we may more effectively consult with your Tribe/Band.

To facilitate our consultation with you regarding this project, we would greatly appreciate a response to this letter within 30 days of receipt.

Thank you for your attention to this project notification and any comments you may have.

Sincerely,

Liz Robinson

Cultural Resources Program Manager

UDOT Central Environmental

Elijat min

Enclosures

cc: Mr. Clement Frost, Chairman



GARY R. HERBERT Governor

SPENCER J. COX Lieutenant Governor

DEPARTMENT OF TRANSPORTATION

CARLOS M. BRACERAS, P.E. Executive Director

SHANE M. MARSHALL, P.E. Deputy Director of Engineering and Operations

TERIANNE S. NEWELL, P.E.
Deputy Director of Planning and Investment

October 9, 2018

Ms. Elayne Cantsee White Mesa Band of the Ute Mountain Ute Tribe P.O. Box 434 White Mesa, UT 84511

RE: UDOT Project No. F-0012(43)15; SR-12 Emergency Stabilization Phase 2, Garfield County, Utah (PIN

15632).

Notification of Project and Invitation to be a Section 106 Consulting Party

Dear Ms. Cantsee,

The Utah Department of Transportation (UDOT) is preparing to undertake the subject project. The Utah Department of Transportation (UDOT) is preparing to undertake the subject federally-funded project, which includes lands within the Bryce Canyon National Park (BRCA). UDOT intends to prepare a state environmental assessment (SES) and conduct necessary environmental studies to evaluate potential transportation solutions for the proposed project. The UDOT and BRCA have agreed to be joint lead agencies in relation to the EA process under the National Environmental Policy Act, but as specified in Section 36 CFR 800.2(a)(2), have agreed that UDOT be designated the lead federal agency for compliance with 36CFR Part 800.

In accordance with Parts 3.1.1 and 3.2 of the Memorandum of Understanding Between the Federal Highway Administration and the Utah Department of Transportation Concerning State of Utah's Participation in the Surface Transportation Project Delivery Program Pursuant to 23 USC §327 (executed January 17, 2017), the UDOT assumes responsibility, assigned by the Federal Highway Administration (FHWA), for ensuring compliance with Section 106 of the NHPA and with Section 4(f) of the DOT Act of 1966, as amended. FHWA retains the responsibility for government-to-government consultation with Indian Tribes and this notification is sent on behalf of FHWA. Direct government-to-government consultation with FHWA is available upon request.

In compliance with Section 106 of the National Historic Preservation Act, we request that you review the information in this letter and enclosed project information to determine if there are any historic properties of traditional religious and/or cultural importance that may be affected by the proposed undertaking. If you feel that there are any historic properties that may be impacted, we request your notification as such and your participation as a consulting party during the development of the environmental document. Please be assured that, in accordance with confidentiality and disclosure stipulations in Section 304 of the NHPA, the UDOT will maintain strict confidentiality about certain types of information regarding traditional religious and/or cultural places that may be affected by this proposed undertaking.

The area of potential effects (APE) for the Project is best illustrated in the enclosed Project APE Map. The APE for cultural resources will include the proposed footprint of all active project alternatives as well as the land transfer (see attached map). The APE for the roadway is approximately 3.5 miles long will be an average of 200 feet wide, with additional APE to include areas to the north and south of the roadway necessary for cuts/fills. This APE will accommodate any grading, cutting, or filling needed to install project components and blend improvements with the existing environment.

An intensive-level archaeological inventory was conducted for the entire APE in October 2017 during a previous phase of the project. This survey was completed by Transcon Environmental Inc. under UDSH project number U17TN0780 but was not previously submitted for consultation. Considering this recent survey additional identification efforts are not anticipated to complete the current project. The survey report will be submitted to the SHPO with the Determination of Eligibility document. A copy of the cultural resources inventory results report will be kept on file at the UDOT Region Four Headquarters as well as BRCA and will be available for your review upon request.

At your request, the FHWA and the UDOT staff will be available to meet with you to discuss any concerns you might have about the project. Should you have any questions or concerns about this project and/or wish to be a consulting party, feel free to contact me at 801-910-2035 or lizrobinson@utah.gov. We would also appreciate any suggestions you might have about other groups or individuals that we should contact regarding this project or ways that we may more effectively consult with your Tribe/Band.

To facilitate our consultation with you regarding this project, we would greatly appreciate a response to this letter within 30 days of receipt.

Thank you for your attention to this project notification and any comments you may have.

Sincerely,

Liz Robinson

Elijah Min

Cultural Resources Program Manager UDOT Central Environmental

Enclosures

cc:



GARY R. HERBERT Governor

SPENCER J. COX Lieutenant Governor

DEPARTMENT OF TRANSPORTATION

CARLOS M. BRACERAS, P.E. Executive Director

SHANE M. MARSHALL, P.E. Deputy Director of Engineering and Operations

TERIANNE S. NEWELL, P.E.
Deputy Director of Planning and Investment

October 9, 2018

Ms. Tami Slayton Paiute Indian Tribe of Utah 440 North Paiute Drive Cedar City, UT 84721

RE: UDOT Project No. F-0012(43)15; SR-12 Emergency Stabilization Phase 2, Garfield County, Utah (PIN

15632).

Notification of Project and Invitation to be a Section 106 Consulting Party

Dear Ms. Slayton,

The Utah Department of Transportation (UDOT) is preparing to undertake the subject project. The Utah Department of Transportation (UDOT) is preparing to undertake the subject federally-funded project, which includes lands within the Bryce Canyon National Park (BRCA). UDOT intends to prepare a state environmental assessment (SES) and conduct necessary environmental studies to evaluate potential transportation solutions for the proposed project. The UDOT and BRCA have agreed to be joint lead agencies in relation to the EA process under the National Environmental Policy Act, but as specified in Section 36 CFR 800.2(a)(2), have agreed that UDOT be designated the lead federal agency for compliance with 36CFR Part 800.

In accordance with Parts 3.1.1 and 3.2 of the Memorandum of Understanding Between the Federal Highway Administration and the Utah Department of Transportation Concerning State of Utah's Participation in the Surface Transportation Project Delivery Program Pursuant to 23 USC §327 (executed January 17, 2017), the UDOT assumes responsibility, assigned by the Federal Highway Administration (FHWA), for ensuring compliance with Section 106 of the NHPA and with Section 4(f) of the DOT Act of 1966, as amended. FHWA retains the responsibility for government-to-government consultation with Indian Tribes and this notification is sent on behalf of FHWA. Direct government-to-government consultation with FHWA is available upon request.

In compliance with Section 106 of the National Historic Preservation Act, we request that you review the information in this letter and enclosed project information to determine if there are any historic properties of traditional religious and/or cultural importance that may be affected by the proposed undertaking. If you feel that there are any historic properties that may be impacted, we request your notification as such and your participation as a consulting party during the development of the environmental document. Please be assured that, in accordance with confidentiality and disclosure stipulations in Section 304 of the NHPA, the UDOT will maintain strict confidentiality about certain types of information regarding traditional religious and/or cultural places that may be affected by this proposed undertaking.

The area of potential effects (APE) for the Project is best illustrated in the enclosed Project APE Map. The APE for cultural resources will include the proposed footprint of all active project alternatives as well as the land transfer (see attached map). The APE for the roadway is approximately 3.5 miles long will be an average of 200 feet wide, with additional APE to include areas to the north and south of the roadway necessary for cuts/fills. This APE will accommodate any grading, cutting, or filling needed to install project components and blend improvements with the existing environment.

An intensive-level archaeological inventory was conducted for the entire APE in October 2017 during a previous phase of the project. This survey was completed by Transcon Environmental Inc. under UDSH project number U17TN0780 but was not previously submitted for consultation. Considering this recent survey additional identification efforts are not anticipated to complete the current project. The survey report will be submitted to the SHPO with the Determination of Eligibility document. A copy of the cultural resources inventory results report will be kept on file at the UDOT Region Four Headquarters as well as BRCA and will be available for your review upon request.

At your request, the FHWA and the UDOT staff will be available to meet with you to discuss any concerns you might have about the project. Should you have any questions or concerns about this project and/or wish to be a consulting party, feel free to contact me at 801-910-2035 or lizrobinson@utah.gov. We would also appreciate any suggestions you might have about other groups or individuals that we should contact regarding this project or ways that we may more effectively consult with your Tribe/Band.

To facilitate our consultation with you regarding this project, we would greatly appreciate a response to this letter within 30 days of receipt.

Thank you for your attention to this project notification and any comments you may have.

Sincerely,

Liz Robinson

Cultural Resources Program Manager

UDOT Central Environmental

Elijah Min

Enclosures

cc: Ms. Dorena Martineau, Cultural Resources Manager



GARY R. HERBERT Governor

SPENCER J. COX Lieutenant Governor

DEPARTMENT OF TRANSPORTATION

CARLOS M. BRACERAS, P.E. Executive Director

SHANE M. MARSHALL, P.E. Deputy Director of Engineering and Operations

TERIANNE S. NEWELL, P.E.
Deputy Director of Planning and Investment

October 9, 2018

Ms. Dorena Martineau Paiute Indian Tribe of Utah 440 North Paiute Drive Cedar City, UT 84721

RE: UDOT Project No. F-0012(43)15; SR-12 Emergency Stabilization Phase 2, Garfield County, Utah (PIN

15632).

Notification of Project and Invitation to be a Section 106 Consulting Party

Dear Ms. Martineau,

The Utah Department of Transportation (UDOT) is preparing to undertake the subject project. The Utah Department of Transportation (UDOT) is preparing to undertake the subject federally-funded project, which includes lands within the Bryce Canyon National Park (BRCA). UDOT intends to prepare a state environmental assessment (SES) and conduct necessary environmental studies to evaluate potential transportation solutions for the proposed project. The UDOT and BRCA have agreed to be joint lead agencies in relation to the EA process under the National Environmental Policy Act, but as specified in Section 36 CFR 800.2(a)(2), have agreed that UDOT be designated the lead federal agency for compliance with 36CFR Part 800.

In accordance with Parts 3.1.1 and 3.2 of the Memorandum of Understanding Between the Federal Highway Administration and the Utah Department of Transportation Concerning State of Utah's Participation in the Surface Transportation Project Delivery Program Pursuant to 23 USC §327 (executed January 17, 2017), the UDOT assumes responsibility, assigned by the Federal Highway Administration (FHWA), for ensuring compliance with Section 106 of the NHPA and with Section 4(f) of the DOT Act of 1966, as amended. FHWA retains the responsibility for government-to-government consultation with Indian Tribes and this notification is sent on behalf of FHWA. Direct government-to-government consultation with FHWA is available upon request.

In compliance with Section 106 of the National Historic Preservation Act, we request that you review the information in this letter and enclosed project information to determine if there are any historic properties of traditional religious and/or cultural importance that may be affected by the proposed undertaking. If you feel that there are any historic properties that may be impacted, we request your notification as such and your participation as a consulting party during the development of the environmental document. Please be assured that, in accordance with confidentiality and disclosure stipulations in Section 304 of the NHPA, the UDOT will maintain strict confidentiality about certain types of information regarding traditional religious and/or cultural places that may be affected by this proposed undertaking.

The area of potential effects (APE) for the Project is best illustrated in the enclosed Project APE Map. The APE for cultural resources will include the proposed footprint of all active project alternatives as well as the land transfer (see attached map). The APE for the roadway is approximately 3.5 miles long will be an average of 200 feet wide, with additional APE to include areas to the north and south of the roadway necessary for cuts/fills. This APE will accommodate any grading, cutting, or filling needed to install project components and blend improvements with the existing environment.

An intensive-level archaeological inventory was conducted for the entire APE in October 2017 during a previous phase of the project. This survey was completed by Transcon Environmental Inc. under UDSH project number U17TN0780 but was not previously submitted for consultation. Considering this recent survey additional identification efforts are not anticipated to complete the current project. The survey report will be submitted to the SHPO with the Determination of Eligibility document. A copy of the cultural resources inventory results report will be kept on file at the UDOT Region Four Headquarters as well as BRCA and will be available for your review upon request.

At your request, the FHWA and the UDOT staff will be available to meet with you to discuss any concerns you might have about the project. Should you have any questions or concerns about this project and/or wish to be a consulting party, feel free to contact me at 801-910-2035 or lizrobinson@utah.gov. We would also appreciate any suggestions you might have about other groups or individuals that we should contact regarding this project or ways that we may more effectively consult with your Tribe/Band.

To facilitate our consultation with you regarding this project, we would greatly appreciate a response to this letter within 30 days of receipt.

Thank you for your attention to this project notification and any comments you may have.

Sincerely,

Liz Robinson

Cultural Resources Program Manager

UDOT Central Environmental

Elijat min

Enclosures

cc: Ms. Tami Slayton, Chairwoman



THE PAIUTE INDIAN TRIBE OF UTAH

440 North Paiute Drive • Cedar City, Utah 84721 • (435) 586-1112 • Fax (435) 867-2659

November 14, 2018

Liz Robinson/Cultural Resource Program Manager UDOT Central Environment

Ms. Robinson,

SUBJECT: UDOT Project No. F-0012(43)15; SR-12 Emergency Stabilization Phase 2, Garfield County, Utah (PIN 15632)

The Paiute Indian Tribe of Utah is in receipt of your letter dated October 9, 2018 and has reviewed the material and do not have any objections pertaining to the above name project. At this time we are not aware of cultural resource sites, practices, or locations of importance in the tribe's traditional religions or culture. As you are aware the tribe supports the identification and avoidance of prehistoric archaeological sites and traditional cultural properties.

The Paiute Indian Tribe of Utah sincerely appreciates your accomplishments and consideration you and your staff have made to consult with the tribes.

Thank You,

Dorena Martineau/ Cultural Resource Director Paiute Indian Tribe of Utah 440 North Paiute Drive Cedar City, Utah 84721 dmartineau@utahpaiutes.org 435-586-1112 ext. 107



GARY R. HERBERT Governor

SPENCER J. COX Lieutenant Governor

DEPARTMENT OF TRANSPORTATION

CARLOS M. BRACERAS, P.E. Executive Director

SHANE M. MARSHALL, P.E. Deputy Director of Engineering and Operations

TERIANNE S. NEWELL, P.E.
Deputy Director of Planning and Investment

October 9, 2018

Mr. Travis Parashonts Cedar Band of Paiute Indians 600 North 100 East Cedar City, UT 84721

RE: UDOT Project No. F-0012(43)15; SR-12 Emergency Stabilization Phase 2, Garfield County, Utah (PIN

15632).

Notification of Project and Invitation to be a Section 106 Consulting Party

Dear Mr. Parashonts,

The Utah Department of Transportation (UDOT) is preparing to undertake the subject project. The Utah Department of Transportation (UDOT) is preparing to undertake the subject federally-funded project, which includes lands within the Bryce Canyon National Park (BRCA). UDOT intends to prepare a state environmental assessment (SES) and conduct necessary environmental studies to evaluate potential transportation solutions for the proposed project. The UDOT and BRCA have agreed to be joint lead agencies in relation to the EA process under the National Environmental Policy Act, but as specified in Section 36 CFR 800.2(a)(2), have agreed that UDOT be designated the lead federal agency for compliance with 36CFR Part 800.

In accordance with Parts 3.1.1 and 3.2 of the Memorandum of Understanding Between the Federal Highway Administration and the Utah Department of Transportation Concerning State of Utah's Participation in the Surface Transportation Project Delivery Program Pursuant to 23 USC §327 (executed January 17, 2017), the UDOT assumes responsibility, assigned by the Federal Highway Administration (FHWA), for ensuring compliance with Section 106 of the NHPA and with Section 4(f) of the DOT Act of 1966, as amended. FHWA retains the responsibility for government-to-government consultation with Indian Tribes and this notification is sent on behalf of FHWA. Direct government-to-government consultation with FHWA is available upon request.

In compliance with Section 106 of the National Historic Preservation Act, we request that you review the information in this letter and enclosed project information to determine if there are any historic properties of traditional religious and/or cultural importance that may be affected by the proposed undertaking. If you feel that there are any historic properties that may be impacted, we request your notification as such and your participation as a consulting party during the development of the environmental document. Please be assured that, in accordance with confidentiality and disclosure stipulations in Section 304 of the NHPA, the UDOT will maintain strict confidentiality about certain types of information regarding traditional religious and/or cultural places that may be affected by this proposed undertaking.

The area of potential effects (APE) for the Project is best illustrated in the enclosed Project APE Map. The APE for cultural resources will include the proposed footprint of all active project alternatives as well as the land transfer (see attached map). The APE for the roadway is approximately 3.5 miles long will be an average of 200 feet wide, with additional APE to include areas to the north and south of the roadway necessary for cuts/fills. This APE will accommodate any grading, cutting, or filling needed to install project components and blend improvements with the existing environment.

An intensive-level archaeological inventory was conducted for the entire APE in October 2017 during a previous phase of the project. This survey was completed by Transcon Environmental Inc. under UDSH project number U17TN0780 but was not previously submitted for consultation. Considering this recent survey additional identification efforts are not anticipated to complete the current project. The survey report will be submitted to the SHPO with the Determination of Eligibility document. A copy of the cultural resources inventory results report will be kept on file at the UDOT Region Four Headquarters as well as BRCA and will be available for your review upon request.

At your request, the FHWA and the UDOT staff will be available to meet with you to discuss any concerns you might have about the project. Should you have any questions or concerns about this project and/or wish to be a consulting party, feel free to contact me at 801-910-2035 or lizrobinson@utah.gov. We would also appreciate any suggestions you might have about other groups or individuals that we should contact regarding this project or ways that we may more effectively consult with your Tribe/Band.

To facilitate our consultation with you regarding this project, we would greatly appreciate a response to this letter within 30 days of receipt.

Thank you for your attention to this project notification and any comments you may have.

Sincerely,

Liz Robinson

Cultural Resources Program Manager

UDOT Central Environmental

Elijah Min

Enclosures

cc: Ms. Vala Parashonts, Cultural Resources Representative



GARY R. HERBERT Governor

SPENCER J. COX Lieutenant Governor

DEPARTMENT OF TRANSPORTATION

CARLOS M. BRACERAS, P.E. Executive Director

SHANE M. MARSHALL, P.E. Deputy Director of Engineering and Operations

TERIANNE S. NEWELL, P.E.
Deputy Director of Planning and Investment

October 9, 2018

Ms. Vala Parashonts Cedar Band of Paiute Indians 533 South 640 West Cedar City, UT 84721

RE: UDOT Project No. F-0012(43)15; SR-12 Emergency Stabilization Phase 2, Garfield County, Utah (PIN

15632).

Notification of Project and Invitation to be a Section 106 Consulting Party

Dear Ms. Parashonts,

The Utah Department of Transportation (UDOT) is preparing to undertake the subject project. The Utah Department of Transportation (UDOT) is preparing to undertake the subject federally-funded project, which includes lands within the Bryce Canyon National Park (BRCA). UDOT intends to prepare a state environmental assessment (SES) and conduct necessary environmental studies to evaluate potential transportation solutions for the proposed project. The UDOT and BRCA have agreed to be joint lead agencies in relation to the EA process under the National Environmental Policy Act, but as specified in Section 36 CFR 800.2(a)(2), have agreed that UDOT be designated the lead federal agency for compliance with 36CFR Part 800.

In accordance with Parts 3.1.1 and 3.2 of the Memorandum of Understanding Between the Federal Highway Administration and the Utah Department of Transportation Concerning State of Utah's Participation in the Surface Transportation Project Delivery Program Pursuant to 23 USC §327 (executed January 17, 2017), the UDOT assumes responsibility, assigned by the Federal Highway Administration (FHWA), for ensuring compliance with Section 106 of the NHPA and with Section 4(f) of the DOT Act of 1966, as amended. FHWA retains the responsibility for government-to-government consultation with Indian Tribes and this notification is sent on behalf of FHWA. Direct government-to-government consultation with FHWA is available upon request.

In compliance with Section 106 of the National Historic Preservation Act, we request that you review the information in this letter and enclosed project information to determine if there are any historic properties of traditional religious and/or cultural importance that may be affected by the proposed undertaking. If you feel that there are any historic properties that may be impacted, we request your notification as such and your participation as a consulting party during the development of the environmental document. Please be assured that, in accordance with confidentiality and disclosure stipulations in Section 304 of the NHPA, the UDOT will maintain strict confidentiality about certain types of information regarding traditional religious and/or cultural places that may be affected by this proposed undertaking.

The area of potential effects (APE) for the Project is best illustrated in the enclosed Project APE Map. The APE for cultural resources will include the proposed footprint of all active project alternatives as well as the land transfer (see attached map). The APE for the roadway is approximately 3.5 miles long will be an average of 200 feet wide, with additional APE to include areas to the north and south of the roadway necessary for cuts/fills. This APE will accommodate any grading, cutting, or filling needed to install project components and blend improvements with the existing environment.

An intensive-level archaeological inventory was conducted for the entire APE in October 2017 during a previous phase of the project. This survey was completed by Transcon Environmental Inc. under UDSH project number U17TN0780 but was not previously submitted for consultation. Considering this recent survey additional identification efforts are not anticipated to complete the current project. The survey report will be submitted to the SHPO with the Determination of Eligibility document. A copy of the cultural resources inventory results report will be kept on file at the UDOT Region Four Headquarters as well as BRCA and will be available for your review upon request.

At your request, the FHWA and the UDOT staff will be available to meet with you to discuss any concerns you might have about the project. Should you have any questions or concerns about this project and/or wish to be a consulting party, feel free to contact me at 801-910-2035 or lizrobinson@utah.gov. We would also appreciate any suggestions you might have about other groups or individuals that we should contact regarding this project or ways that we may more effectively consult with your Tribe/Band.

To facilitate our consultation with you regarding this project, we would greatly appreciate a response to this letter within 30 days of receipt.

Thank you for your attention to this project notification and any comments you may have.

Sincerely,

Liz Robinson

Cultural Resources Program Manager

UDOT Central Environmental

Elijat min

Enclosures

cc: Mr. Travis Parashonts, Chairman



GARY R. HERBERT Governor

SPENCER J. COX Lieutenant Governor

DEPARTMENT OF TRANSPORTATION

CARLOS M. BRACERAS, P.E. Executive Director

SHANE M. MARSHALL, P.E. Deputy Director of Engineering and Operations

TERIANNE S. NEWELL, P.E.
Deputy Director of Planning and Investment

October 9, 2018

Ms. Jeanine Borchardt Indian Peaks Band of Paiute Indians 940 West 526 South Cedar City, UT 84721

RE: UDOT Project No. F-0012(43)15; SR-12 Emergency Stabilization Phase 2, Garfield County, Utah (PIN

15632).

Notification of Project and Invitation to be a Section 106 Consulting Party

Dear Ms. Borchardt,

The Utah Department of Transportation (UDOT) is preparing to undertake the subject project. The Utah Department of Transportation (UDOT) is preparing to undertake the subject federally-funded project, which includes lands within the Bryce Canyon National Park (BRCA). UDOT intends to prepare a state environmental assessment (SES) and conduct necessary environmental studies to evaluate potential transportation solutions for the proposed project. The UDOT and BRCA have agreed to be joint lead agencies in relation to the EA process under the National Environmental Policy Act, but as specified in Section 36 CFR 800.2(a)(2), have agreed that UDOT be designated the lead federal agency for compliance with 36CFR Part 800.

In accordance with Parts 3.1.1 and 3.2 of the Memorandum of Understanding Between the Federal Highway Administration and the Utah Department of Transportation Concerning State of Utah's Participation in the Surface Transportation Project Delivery Program Pursuant to 23 USC §327 (executed January 17, 2017), the UDOT assumes responsibility, assigned by the Federal Highway Administration (FHWA), for ensuring compliance with Section 106 of the NHPA and with Section 4(f) of the DOT Act of 1966, as amended. FHWA retains the responsibility for government-to-government consultation with Indian Tribes and this notification is sent on behalf of FHWA. Direct government-to-government consultation with FHWA is available upon request.

In compliance with Section 106 of the National Historic Preservation Act, we request that you review the information in this letter and enclosed project information to determine if there are any historic properties of traditional religious and/or cultural importance that may be affected by the proposed undertaking. If you feel that there are any historic properties that may be impacted, we request your notification as such and your participation as a consulting party during the development of the environmental document. Please be assured that, in accordance with confidentiality and disclosure stipulations in Section 304 of the NHPA, the UDOT will maintain strict confidentiality about certain types of information regarding traditional religious and/or cultural places that may be affected by this proposed undertaking.

The area of potential effects (APE) for the Project is best illustrated in the enclosed Project APE Map. The APE for cultural resources will include the proposed footprint of all active project alternatives as well as the land transfer (see attached map). The APE for the roadway is approximately 3.5 miles long will be an average of 200 feet wide, with additional APE to include areas to the north and south of the roadway necessary for cuts/fills. This APE will accommodate any grading, cutting, or filling needed to install project components and blend improvements with the existing environment.

An intensive-level archaeological inventory was conducted for the entire APE in October 2017 during a previous phase of the project. This survey was completed by Transcon Environmental Inc. under UDSH project number U17TN0780 but was not previously submitted for consultation. Considering this recent survey additional identification efforts are not anticipated to complete the current project. The survey report will be submitted to the SHPO with the Determination of Eligibility document. A copy of the cultural resources inventory results report will be kept on file at the UDOT Region Four Headquarters as well as BRCA and will be available for your review upon request.

At your request, the FHWA and the UDOT staff will be available to meet with you to discuss any concerns you might have about the project. Should you have any questions or concerns about this project and/or wish to be a consulting party, feel free to contact me at 801-910-2035 or lizrobinson@utah.gov. We would also appreciate any suggestions you might have about other groups or individuals that we should contact regarding this project or ways that we may more effectively consult with your Tribe/Band.

To facilitate our consultation with you regarding this project, we would greatly appreciate a response to this letter within 30 days of receipt.

Thank you for your attention to this project notification and any comments you may have.

Sincerely,

Liz Robinson

Elijah Min

Cultural Resources Program Manager UDOT Central Environmental

Enclosures

cc:



GARY R. HERBERT Governor

SPENCER J. COX Lieutenant Governor

DEPARTMENT OF TRANSPORTATION

CARLOS M. BRACERAS, P.E. Executive Director

SHANE M. MARSHALL, P.E. Deputy Director of Engineering and Operations

TERIANNE S. NEWELL, P.E.
Deputy Director of Planning and Investment

October 9, 2018

Ms. Corrina Bow Kanosh Band of Paiute Indians P.O. Box 116 Kanosh, UT 84637

RE: UDOT Project No. F-0012(43)15; SR-12 Emergency Stabilization Phase 2, Garfield County, Utah (PIN

15632).

Notification of Project and Invitation to be a Section 106 Consulting Party

Dear Ms. Bow,

The Utah Department of Transportation (UDOT) is preparing to undertake the subject project. The Utah Department of Transportation (UDOT) is preparing to undertake the subject federally-funded project, which includes lands within the Bryce Canyon National Park (BRCA). UDOT intends to prepare a state environmental assessment (SES) and conduct necessary environmental studies to evaluate potential transportation solutions for the proposed project. The UDOT and BRCA have agreed to be joint lead agencies in relation to the EA process under the National Environmental Policy Act, but as specified in Section 36 CFR 800.2(a)(2), have agreed that UDOT be designated the lead federal agency for compliance with 36CFR Part 800.

In accordance with Parts 3.1.1 and 3.2 of the Memorandum of Understanding Between the Federal Highway Administration and the Utah Department of Transportation Concerning State of Utah's Participation in the Surface Transportation Project Delivery Program Pursuant to 23 USC §327 (executed January 17, 2017), the UDOT assumes responsibility, assigned by the Federal Highway Administration (FHWA), for ensuring compliance with Section 106 of the NHPA and with Section 4(f) of the DOT Act of 1966, as amended. FHWA retains the responsibility for government-to-government consultation with Indian Tribes and this notification is sent on behalf of FHWA. Direct government-to-government consultation with FHWA is available upon request.

In compliance with Section 106 of the National Historic Preservation Act, we request that you review the information in this letter and enclosed project information to determine if there are any historic properties of traditional religious and/or cultural importance that may be affected by the proposed undertaking. If you feel that there are any historic properties that may be impacted, we request your notification as such and your participation as a consulting party during the development of the environmental document. Please be assured that, in accordance with confidentiality and disclosure stipulations in Section 304 of the NHPA, the UDOT will maintain strict confidentiality about certain types of information regarding traditional religious and/or cultural places that may be affected by this proposed undertaking.

The area of potential effects (APE) for the Project is best illustrated in the enclosed Project APE Map. The APE for cultural resources will include the proposed footprint of all active project alternatives as well as the land transfer (see attached map). The APE for the roadway is approximately 3.5 miles long will be an average of 200 feet wide, with additional APE to include areas to the north and south of the roadway necessary for cuts/fills. This APE will accommodate any grading, cutting, or filling needed to install project components and blend improvements with the existing environment.

An intensive-level archaeological inventory was conducted for the entire APE in October 2017 during a previous phase of the project. This survey was completed by Transcon Environmental Inc. under UDSH project number U17TN0780 but was not previously submitted for consultation. Considering this recent survey additional identification efforts are not anticipated to complete the current project. The survey report will be submitted to the SHPO with the Determination of Eligibility document. A copy of the cultural resources inventory results report will be kept on file at the UDOT Region Four Headquarters as well as BRCA and will be available for your review upon request.

At your request, the FHWA and the UDOT staff will be available to meet with you to discuss any concerns you might have about the project. Should you have any questions or concerns about this project and/or wish to be a consulting party, feel free to contact me at 801-910-2035 or lizrobinson@utah.gov. We would also appreciate any suggestions you might have about other groups or individuals that we should contact regarding this project or ways that we may more effectively consult with your Tribe/Band.

To facilitate our consultation with you regarding this project, we would greatly appreciate a response to this letter within 30 days of receipt.

Thank you for your attention to this project notification and any comments you may have.

Sincerely,

Liz Robinson

Elijah Min

Cultural Resources Program Manager UDOT Central Environmental

Enclosures

cc:



GARY R. HERBERT Governor

SPENCER J. COX Lieutenant Governor

DEPARTMENT OF TRANSPORTATION

CARLOS M. BRACERAS, P.E. Executive Director

SHANE M. MARSHALL, P.E. Deputy Director of Engineering and Operations

TERIANNE S. NEWELL, P.E.
Deputy Director of Planning and Investment

October 9, 2018

Ms. LaTosha Mayo Koosharem Band of Paiute Indians P.O. Box 205 Richfield, UT 84701

RE: UDOT Project No. F-0012(43)15; SR-12 Emergency Stabilization Phase 2, Garfield County, Utah (PIN

15632).

Notification of Project and Invitation to be a Section 106 Consulting Party

Dear Ms. Mayo,

The Utah Department of Transportation (UDOT) is preparing to undertake the subject project. The Utah Department of Transportation (UDOT) is preparing to undertake the subject federally-funded project, which includes lands within the Bryce Canyon National Park (BRCA). UDOT intends to prepare a state environmental assessment (SES) and conduct necessary environmental studies to evaluate potential transportation solutions for the proposed project. The UDOT and BRCA have agreed to be joint lead agencies in relation to the EA process under the National Environmental Policy Act, but as specified in Section 36 CFR 800.2(a)(2), have agreed that UDOT be designated the lead federal agency for compliance with 36CFR Part 800.

In accordance with Parts 3.1.1 and 3.2 of the Memorandum of Understanding Between the Federal Highway Administration and the Utah Department of Transportation Concerning State of Utah's Participation in the Surface Transportation Project Delivery Program Pursuant to 23 USC §327 (executed January 17, 2017), the UDOT assumes responsibility, assigned by the Federal Highway Administration (FHWA), for ensuring compliance with Section 106 of the NHPA and with Section 4(f) of the DOT Act of 1966, as amended. FHWA retains the responsibility for government-to-government consultation with Indian Tribes and this notification is sent on behalf of FHWA. Direct government-to-government consultation with FHWA is available upon request.

In compliance with Section 106 of the National Historic Preservation Act, we request that you review the information in this letter and enclosed project information to determine if there are any historic properties of traditional religious and/or cultural importance that may be affected by the proposed undertaking. If you feel that there are any historic properties that may be impacted, we request your notification as such and your participation as a consulting party during the development of the environmental document. Please be assured that, in accordance with confidentiality and disclosure stipulations in Section 304 of the NHPA, the UDOT will maintain strict confidentiality about certain types of information regarding traditional religious and/or cultural places that may be affected by this proposed undertaking.

The area of potential effects (APE) for the Project is best illustrated in the enclosed Project APE Map. The APE for cultural resources will include the proposed footprint of all active project alternatives as well as the land transfer (see attached map). The APE for the roadway is approximately 3.5 miles long will be an average of 200 feet wide, with additional APE to include areas to the north and south of the roadway necessary for cuts/fills. This APE will accommodate any grading, cutting, or filling needed to install project components and blend improvements with the existing environment.

An intensive-level archaeological inventory was conducted for the entire APE in October 2017 during a previous phase of the project. This survey was completed by Transcon Environmental Inc. under UDSH project number U17TN0780 but was not previously submitted for consultation. Considering this recent survey additional identification efforts are not anticipated to complete the current project. The survey report will be submitted to the SHPO with the Determination of Eligibility document. A copy of the cultural resources inventory results report will be kept on file at the UDOT Region Four Headquarters as well as BRCA and will be available for your review upon request.

At your request, the FHWA and the UDOT staff will be available to meet with you to discuss any concerns you might have about the project. Should you have any questions or concerns about this project and/or wish to be a consulting party, feel free to contact me at 801-910-2035 or lizrobinson@utah.gov. We would also appreciate any suggestions you might have about other groups or individuals that we should contact regarding this project or ways that we may more effectively consult with your Tribe/Band.

To facilitate our consultation with you regarding this project, we would greatly appreciate a response to this letter within 30 days of receipt.

Thank you for your attention to this project notification and any comments you may have.

Sincerely,

Liz Robinson

Elijah Min

Cultural Resources Program Manager

UDOT Central Environmental

Enclosures

cc:



GARY R. HERBERT Governor

SPENCER J. COX Lieutenant Governor

DEPARTMENT OF TRANSPORTATION

CARLOS M. BRACERAS, P.E. Executive Director

SHANE M. MARSHALL, P.E. Deputy Director of Engineering and Operations

TERIANNE S. NEWELL, P.E.
Deputy Director of Planning and Investment

October 9, 2018

Mr. Patrick Charles Shivwits Band of Paiute Indians 6060 West 3650 North Ivins, UT 84738

RE: UDOT Project No. F-0012(43)15; SR-12 Emergency Stabilization Phase 2, Garfield County, Utah (PIN

15632).

Notification of Project and Invitation to be a Section 106 Consulting Party

Dear Mr. Charles,

The Utah Department of Transportation (UDOT) is preparing to undertake the subject project. The Utah Department of Transportation (UDOT) is preparing to undertake the subject federally-funded project, which includes lands within the Bryce Canyon National Park (BRCA). UDOT intends to prepare a state environmental assessment (SES) and conduct necessary environmental studies to evaluate potential transportation solutions for the proposed project. The UDOT and BRCA have agreed to be joint lead agencies in relation to the EA process under the National Environmental Policy Act, but as specified in Section 36 CFR 800.2(a)(2), have agreed that UDOT be designated the lead federal agency for compliance with 36CFR Part 800.

In accordance with Parts 3.1.1 and 3.2 of the Memorandum of Understanding Between the Federal Highway Administration and the Utah Department of Transportation Concerning State of Utah's Participation in the Surface Transportation Project Delivery Program Pursuant to 23 USC §327 (executed January 17, 2017), the UDOT assumes responsibility, assigned by the Federal Highway Administration (FHWA), for ensuring compliance with Section 106 of the NHPA and with Section 4(f) of the DOT Act of 1966, as amended. FHWA retains the responsibility for government-to-government consultation with Indian Tribes and this notification is sent on behalf of FHWA. Direct government-to-government consultation with FHWA is available upon request.

In compliance with Section 106 of the National Historic Preservation Act, we request that you review the information in this letter and enclosed project information to determine if there are any historic properties of traditional religious and/or cultural importance that may be affected by the proposed undertaking. If you feel that there are any historic properties that may be impacted, we request your notification as such and your participation as a consulting party during the development of the environmental document. Please be assured that, in accordance with confidentiality and disclosure stipulations in Section 304 of the NHPA, the UDOT will maintain strict confidentiality about certain types of information regarding traditional religious and/or cultural places that may be affected by this proposed undertaking.

The area of potential effects (APE) for the Project is best illustrated in the enclosed Project APE Map. The APE for cultural resources will include the proposed footprint of all active project alternatives as well as the land transfer (see attached map). The APE for the roadway is approximately 3.5 miles long will be an average of 200 feet wide, with additional APE to include areas to the north and south of the roadway necessary for cuts/fills. This APE will accommodate any grading, cutting, or filling needed to install project components and blend improvements with the existing environment.

An intensive-level archaeological inventory was conducted for the entire APE in October 2017 during a previous phase of the project. This survey was completed by Transcon Environmental Inc. under UDSH project number U17TN0780 but was not previously submitted for consultation. Considering this recent survey additional identification efforts are not anticipated to complete the current project. The survey report will be submitted to the SHPO with the Determination of Eligibility document. A copy of the cultural resources inventory results report will be kept on file at the UDOT Region Four Headquarters as well as BRCA and will be available for your review upon request.

At your request, the FHWA and the UDOT staff will be available to meet with you to discuss any concerns you might have about the project. Should you have any questions or concerns about this project and/or wish to be a consulting party, feel free to contact me at 801-910-2035 or lizrobinson@utah.gov. We would also appreciate any suggestions you might have about other groups or individuals that we should contact regarding this project or ways that we may more effectively consult with your Tribe/Band.

To facilitate our consultation with you regarding this project, we would greatly appreciate a response to this letter within 30 days of receipt.

Thank you for your attention to this project notification and any comments you may have.

Sincerely,

Liz Robinson

Cultural Resources Program Manager

UDOT Central Environmental

Elijat min

Enclosures

cc: Ms. Sabrina Redfoot, Cultural Resource Director



GARY R. HERBERT Governor

SPENCER J. COX Lieutenant Governor

DEPARTMENT OF TRANSPORTATION

CARLOS M. BRACERAS, P.E. Executive Director

SHANE M. MARSHALL, P.E. Deputy Director of Engineering and Operations

TERIANNE S. NEWELL, P.E.
Deputy Director of Planning and Investment

October 9, 2018

Ms. Sabrina Redfoot Shivwits Band of Paiute Indians 6060 West 3650 North Ivins, UT 84738

RE: UDOT Project No. F-0012(43)15; SR-12 Emergency Stabilization Phase 2, Garfield County, Utah (PIN

15632).

Notification of Project and Invitation to be a Section 106 Consulting Party

Dear Ms. Redfoot,

The Utah Department of Transportation (UDOT) is preparing to undertake the subject project. The Utah Department of Transportation (UDOT) is preparing to undertake the subject federally-funded project, which includes lands within the Bryce Canyon National Park (BRCA). UDOT intends to prepare a state environmental assessment (SES) and conduct necessary environmental studies to evaluate potential transportation solutions for the proposed project. The UDOT and BRCA have agreed to be joint lead agencies in relation to the EA process under the National Environmental Policy Act, but as specified in Section 36 CFR 800.2(a)(2), have agreed that UDOT be designated the lead federal agency for compliance with 36CFR Part 800.

In accordance with Parts 3.1.1 and 3.2 of the Memorandum of Understanding Between the Federal Highway Administration and the Utah Department of Transportation Concerning State of Utah's Participation in the Surface Transportation Project Delivery Program Pursuant to 23 USC §327 (executed January 17, 2017), the UDOT assumes responsibility, assigned by the Federal Highway Administration (FHWA), for ensuring compliance with Section 106 of the NHPA and with Section 4(f) of the DOT Act of 1966, as amended. FHWA retains the responsibility for government-to-government consultation with Indian Tribes and this notification is sent on behalf of FHWA. Direct government-to-government consultation with FHWA is available upon request.

In compliance with Section 106 of the National Historic Preservation Act, we request that you review the information in this letter and enclosed project information to determine if there are any historic properties of traditional religious and/or cultural importance that may be affected by the proposed undertaking. If you feel that there are any historic properties that may be impacted, we request your notification as such and your participation as a consulting party during the development of the environmental document. Please be assured that, in accordance with confidentiality and disclosure stipulations in Section 304 of the NHPA, the UDOT will maintain strict confidentiality about certain types of information regarding traditional religious and/or cultural places that may be affected by this proposed undertaking.

The area of potential effects (APE) for the Project is best illustrated in the enclosed Project APE Map. The APE for cultural resources will include the proposed footprint of all active project alternatives as well as the land transfer (see attached map). The APE for the roadway is approximately 3.5 miles long will be an average of 200 feet wide, with additional APE to include areas to the north and south of the roadway necessary for cuts/fills. This APE will accommodate any grading, cutting, or filling needed to install project components and blend improvements with the existing environment.

An intensive-level archaeological inventory was conducted for the entire APE in October 2017 during a previous phase of the project. This survey was completed by Transcon Environmental Inc. under UDSH project number U17TN0780 but was not previously submitted for consultation. Considering this recent survey additional identification efforts are not anticipated to complete the current project. The survey report will be submitted to the SHPO with the Determination of Eligibility document. A copy of the cultural resources inventory results report will be kept on file at the UDOT Region Four Headquarters as well as BRCA and will be available for your review upon request.

At your request, the FHWA and the UDOT staff will be available to meet with you to discuss any concerns you might have about the project. Should you have any questions or concerns about this project and/or wish to be a consulting party, feel free to contact me at 801-910-2035 or lizrobinson@utah.gov. We would also appreciate any suggestions you might have about other groups or individuals that we should contact regarding this project or ways that we may more effectively consult with your Tribe/Band.

To facilitate our consultation with you regarding this project, we would greatly appreciate a response to this letter within 30 days of receipt.

Thank you for your attention to this project notification and any comments you may have.

Sincerely,

Liz Robinson

Cultural Resources Program Manager

UDOT Central Environmental

Elijat min

Enclosures

cc: Mr. Partrick Charles, Chairman



GARY R. HERBERT Governor

SPENCER J. COX Lieutenant Governor

DEPARTMENT OF TRANSPORTATION

CARLOS M. BRACERAS, P.E. Executive Director

SHANE M. MARSHALL, P.E. Deputy Director of Engineering and Operations

TERIANNE S. NEWELL, P.E.
Deputy Director of Planning and Investment

October 9, 2018

Ms. Carlene Yellowhair San Juan Southern Paiute Indian Tribe P.O. Box 2950 Tuba City, AZ 86045

RE: UDOT Project No. F-0012(43)15; SR-12 Emergency Stabilization Phase 2, Garfield County, Utah (PIN

15632).

Notification of Project and Invitation to be a Section 106 Consulting Party

Dear Ms. Yellowhair,

The Utah Department of Transportation (UDOT) is preparing to undertake the subject project. The Utah Department of Transportation (UDOT) is preparing to undertake the subject federally-funded project, which includes lands within the Bryce Canyon National Park (BRCA). UDOT intends to prepare a state environmental assessment (SES) and conduct necessary environmental studies to evaluate potential transportation solutions for the proposed project. The UDOT and BRCA have agreed to be joint lead agencies in relation to the EA process under the National Environmental Policy Act, but as specified in Section 36 CFR 800.2(a)(2), have agreed that UDOT be designated the lead federal agency for compliance with 36CFR Part 800.

In accordance with Parts 3.1.1 and 3.2 of the Memorandum of Understanding Between the Federal Highway Administration and the Utah Department of Transportation Concerning State of Utah's Participation in the Surface Transportation Project Delivery Program Pursuant to 23 USC §327 (executed January 17, 2017), the UDOT assumes responsibility, assigned by the Federal Highway Administration (FHWA), for ensuring compliance with Section 106 of the NHPA and with Section 4(f) of the DOT Act of 1966, as amended. FHWA retains the responsibility for government-to-government consultation with Indian Tribes and this notification is sent on behalf of FHWA. Direct government-to-government consultation with FHWA is available upon request.

In compliance with Section 106 of the National Historic Preservation Act, we request that you review the information in this letter and enclosed project information to determine if there are any historic properties of traditional religious and/or cultural importance that may be affected by the proposed undertaking. If you feel that there are any historic properties that may be impacted, we request your notification as such and your participation as a consulting party during the development of the environmental document. Please be assured that, in accordance with confidentiality and disclosure stipulations in Section 304 of the NHPA, the UDOT will maintain strict confidentiality about certain types of information regarding traditional religious and/or cultural places that may be affected by this proposed undertaking.

The area of potential effects (APE) for the Project is best illustrated in the enclosed Project APE Map. The APE for cultural resources will include the proposed footprint of all active project alternatives as well as the land transfer (see attached map). The APE for the roadway is approximately 3.5 miles long will be an average of 200 feet wide, with additional APE to include areas to the north and south of the roadway necessary for cuts/fills. This APE will accommodate any grading, cutting, or filling needed to install project components and blend improvements with the existing environment.

An intensive-level archaeological inventory was conducted for the entire APE in October 2017 during a previous phase of the project. This survey was completed by Transcon Environmental Inc. under UDSH project number U17TN0780 but was not previously submitted for consultation. Considering this recent survey additional identification efforts are not anticipated to complete the current project. The survey report will be submitted to the SHPO with the Determination of Eligibility document. A copy of the cultural resources inventory results report will be kept on file at the UDOT Region Four Headquarters as well as BRCA and will be available for your review upon request.

At your request, the FHWA and the UDOT staff will be available to meet with you to discuss any concerns you might have about the project. Should you have any questions or concerns about this project and/or wish to be a consulting party, feel free to contact me at 801-910-2035 or lizrobinson@utah.gov. We would also appreciate any suggestions you might have about other groups or individuals that we should contact regarding this project or ways that we may more effectively consult with your Tribe/Band.

To facilitate our consultation with you regarding this project, we would greatly appreciate a response to this letter within 30 days of receipt.

Thank you for your attention to this project notification and any comments you may have.

Sincerely,

Liz Robinson

Elijah Min

Cultural Resources Program Manager

UDOT Central Environmental

Enclosures

cc:



GARY R. HERBERT Governor

SPENCER J. COX Lieutenant Governor

DEPARTMENT OF TRANSPORTATION

CARLOS M. BRACERAS, P.E. Executive Director

SHANE M. MARSHALL, P.E. Deputy Director of Engineering and Operations

TERIANNE S. NEWELL, P.E.
Deputy Director of Planning and Investment

October 9, 2018

Mr. Russell Begaye Navajo Nation P.O. Box 7440 / 2000 Tribal Hill Drive Window Rock, AZ 86515

RE: UDOT Project No. F-0012(43)15; SR-12 Emergency Stabilization Phase 2, Garfield County, Utah (PIN

15632).

Notification of Project and Invitation to be a Section 106 Consulting Party

Dear Mr. Begaye,

The Utah Department of Transportation (UDOT) is preparing to undertake the subject project. The Utah Department of Transportation (UDOT) is preparing to undertake the subject federally-funded project, which includes lands within the Bryce Canyon National Park (BRCA). UDOT intends to prepare a state environmental assessment (SES) and conduct necessary environmental studies to evaluate potential transportation solutions for the proposed project. The UDOT and BRCA have agreed to be joint lead agencies in relation to the EA process under the National Environmental Policy Act, but as specified in Section 36 CFR 800.2(a)(2), have agreed that UDOT be designated the lead federal agency for compliance with 36CFR Part 800.

In accordance with Parts 3.1.1 and 3.2 of the Memorandum of Understanding Between the Federal Highway Administration and the Utah Department of Transportation Concerning State of Utah's Participation in the Surface Transportation Project Delivery Program Pursuant to 23 USC §327 (executed January 17, 2017), the UDOT assumes responsibility, assigned by the Federal Highway Administration (FHWA), for ensuring compliance with Section 106 of the NHPA and with Section 4(f) of the DOT Act of 1966, as amended. FHWA retains the responsibility for government-to-government consultation with Indian Tribes and this notification is sent on behalf of FHWA. Direct government-to-government consultation with FHWA is available upon request.

In compliance with Section 106 of the National Historic Preservation Act, we request that you review the information in this letter and enclosed project information to determine if there are any historic properties of traditional religious and/or cultural importance that may be affected by the proposed undertaking. If you feel that there are any historic properties that may be impacted, we request your notification as such and your participation as a consulting party during the development of the environmental document. Please be assured that, in accordance with confidentiality and disclosure stipulations in Section 304 of the NHPA, the UDOT will maintain strict confidentiality about certain types of information regarding traditional religious and/or cultural places that may be affected by this proposed undertaking.

The area of potential effects (APE) for the Project is best illustrated in the enclosed Project APE Map. The APE for cultural resources will include the proposed footprint of all active project alternatives as well as the land transfer (see attached map). The APE for the roadway is approximately 3.5 miles long will be an average of 200 feet wide, with additional APE to include areas to the north and south of the roadway necessary for cuts/fills. This APE will accommodate any grading, cutting, or filling needed to install project components and blend improvements with the existing environment.

An intensive-level archaeological inventory was conducted for the entire APE in October 2017 during a previous phase of the project. This survey was completed by Transcon Environmental Inc. under UDSH project number U17TN0780 but was not previously submitted for consultation. Considering this recent survey additional identification efforts are not anticipated to complete the current project. The survey report will be submitted to the SHPO with the Determination of Eligibility document. A copy of the cultural resources inventory results report will be kept on file at the UDOT Region Four Headquarters as well as BRCA and will be available for your review upon request.

At your request, the FHWA and the UDOT staff will be available to meet with you to discuss any concerns you might have about the project. Should you have any questions or concerns about this project and/or wish to be a consulting party, feel free to contact me at 801-910-2035 or lizrobinson@utah.gov. We would also appreciate any suggestions you might have about other groups or individuals that we should contact regarding this project or ways that we may more effectively consult with your Tribe/Band.

To facilitate our consultation with you regarding this project, we would greatly appreciate a response to this letter within 30 days of receipt.

Thank you for your attention to this project notification and any comments you may have.

Sincerely,

Liz Robinson

Elijat min

Cultural Resources Program Manager UDOT Central Environmental

Enclosures

cc: Mr. Jonathan Nez, Vice-President

Ms. Ora Marek-Martinez, Historical Preservation Department Manager/THPO

Ms. Tamara Billie, Cultural Resources Compliance Section

Mr. Tim Begaye, Traditional Culture Program



GARY R. HERBERT Governor

SPENCER J. COX Lieutenant Governor

DEPARTMENT OF TRANSPORTATION

CARLOS M. BRACERAS, P.E. Executive Director

SHANE M. MARSHALL, P.E. Deputy Director of Engineering and Operations

TERIANNE S. NEWELL, P.E.
Deputy Director of Planning and Investment

October 9, 2018

Mr. Jonathan Nez Navajo Nation P.O. Box 7440 / 2000 Tribal Hill Drive Window Rock, AZ 86515

RE: UDOT Project No. F-0012(43)15; SR-12 Emergency Stabilization Phase 2, Garfield County, Utah (PIN

15632).

Notification of Project and Invitation to be a Section 106 Consulting Party

Dear Mr. Nez,

The Utah Department of Transportation (UDOT) is preparing to undertake the subject project. The Utah Department of Transportation (UDOT) is preparing to undertake the subject federally-funded project, which includes lands within the Bryce Canyon National Park (BRCA). UDOT intends to prepare a state environmental assessment (SES) and conduct necessary environmental studies to evaluate potential transportation solutions for the proposed project. The UDOT and BRCA have agreed to be joint lead agencies in relation to the EA process under the National Environmental Policy Act, but as specified in Section 36 CFR 800.2(a)(2), have agreed that UDOT be designated the lead federal agency for compliance with 36CFR Part 800.

In accordance with Parts 3.1.1 and 3.2 of the Memorandum of Understanding Between the Federal Highway Administration and the Utah Department of Transportation Concerning State of Utah's Participation in the Surface Transportation Project Delivery Program Pursuant to 23 USC §327 (executed January 17, 2017), the UDOT assumes responsibility, assigned by the Federal Highway Administration (FHWA), for ensuring compliance with Section 106 of the NHPA and with Section 4(f) of the DOT Act of 1966, as amended. FHWA retains the responsibility for government-to-government consultation with Indian Tribes and this notification is sent on behalf of FHWA. Direct government-to-government consultation with FHWA is available upon request.

In compliance with Section 106 of the National Historic Preservation Act, we request that you review the information in this letter and enclosed project information to determine if there are any historic properties of traditional religious and/or cultural importance that may be affected by the proposed undertaking. If you feel that there are any historic properties that may be impacted, we request your notification as such and your participation as a consulting party during the development of the environmental document. Please be assured that, in accordance with confidentiality and disclosure stipulations in Section 304 of the NHPA, the UDOT will maintain strict confidentiality about certain types of information regarding traditional religious and/or cultural places that may be affected by this proposed undertaking.

The area of potential effects (APE) for the Project is best illustrated in the enclosed Project APE Map. The APE for cultural resources will include the proposed footprint of all active project alternatives as well as the land transfer (see attached map). The APE for the roadway is approximately 3.5 miles long will be an average of 200 feet wide, with additional APE to include areas to the north and south of the roadway necessary for cuts/fills. This APE will accommodate any grading, cutting, or filling needed to install project components and blend improvements with the existing environment.

An intensive-level archaeological inventory was conducted for the entire APE in October 2017 during a previous phase of the project. This survey was completed by Transcon Environmental Inc. under UDSH project number U17TN0780 but was not previously submitted for consultation. Considering this recent survey additional identification efforts are not anticipated to complete the current project. The survey report will be submitted to the SHPO with the Determination of Eligibility document. A copy of the cultural resources inventory results report will be kept on file at the UDOT Region Four Headquarters as well as BRCA and will be available for your review upon request.

At your request, the FHWA and the UDOT staff will be available to meet with you to discuss any concerns you might have about the project. Should you have any questions or concerns about this project and/or wish to be a consulting party, feel free to contact me at 801-910-2035 or lizrobinson@utah.gov. We would also appreciate any suggestions you might have about other groups or individuals that we should contact regarding this project or ways that we may more effectively consult with your Tribe/Band.

To facilitate our consultation with you regarding this project, we would greatly appreciate a response to this letter within 30 days of receipt.

Thank you for your attention to this project notification and any comments you may have.

Sincerely,

Liz Robinson

Elijat min

Cultural Resources Program Manager UDOT Central Environmental

Enclosures

cc: Mr. Russell Begave, President

Ms. Ora Marek-Martinez, Historical Preservation Department Manager/THPO

Ms. Tamara Billie, Cultural Resources Compliance Section

Mr. Tim Begaye, Traditional Culture Program



GARY R. HERBERT Governor

SPENCER J. COX Lieutenant Governor

DEPARTMENT OF TRANSPORTATION

CARLOS M. BRACERAS, P.E. Executive Director

SHANE M. MARSHALL, P.E. Deputy Director of Engineering and Operations

TERIANNE S. NEWELL, P.E.
Deputy Director of Planning and Investment

October 9, 2018

Ms. Ora Marek-Martinez Navajo Nation P.O. Box 4950 Window Rock, AZ 86515

RE: UDOT Project No. F-0012(43)15; SR-12 Emergency Stabilization Phase 2, Garfield County, Utah (PIN

15632).

Notification of Project and Invitation to be a Section 106 Consulting Party

Dear Ms. Marek-Martinez,

The Utah Department of Transportation (UDOT) is preparing to undertake the subject project. The Utah Department of Transportation (UDOT) is preparing to undertake the subject federally-funded project, which includes lands within the Bryce Canyon National Park (BRCA). UDOT intends to prepare a state environmental assessment (SES) and conduct necessary environmental studies to evaluate potential transportation solutions for the proposed project. The UDOT and BRCA have agreed to be joint lead agencies in relation to the EA process under the National Environmental Policy Act, but as specified in Section 36 CFR 800.2(a)(2), have agreed that UDOT be designated the lead federal agency for compliance with 36CFR Part 800.

In accordance with Parts 3.1.1 and 3.2 of the Memorandum of Understanding Between the Federal Highway Administration and the Utah Department of Transportation Concerning State of Utah's Participation in the Surface Transportation Project Delivery Program Pursuant to 23 USC §327 (executed January 17, 2017), the UDOT assumes responsibility, assigned by the Federal Highway Administration (FHWA), for ensuring compliance with Section 106 of the NHPA and with Section 4(f) of the DOT Act of 1966, as amended. FHWA retains the responsibility for government-to-government consultation with Indian Tribes and this notification is sent on behalf of FHWA. Direct government-to-government consultation with FHWA is available upon request.

In compliance with Section 106 of the National Historic Preservation Act, we request that you review the information in this letter and enclosed project information to determine if there are any historic properties of traditional religious and/or cultural importance that may be affected by the proposed undertaking. If you feel that there are any historic properties that may be impacted, we request your notification as such and your participation as a consulting party during the development of the environmental document. Please be assured that, in accordance with confidentiality and disclosure stipulations in Section 304 of the NHPA, the UDOT will maintain strict confidentiality about certain types of information regarding traditional religious and/or cultural places that may be affected by this proposed undertaking.

The area of potential effects (APE) for the Project is best illustrated in the enclosed Project APE Map. The APE for cultural resources will include the proposed footprint of all active project alternatives as well as the land transfer (see attached map). The APE for the roadway is approximately 3.5 miles long will be an average of 200 feet wide, with additional APE to include areas to the north and south of the roadway necessary for cuts/fills. This APE will accommodate any grading, cutting, or filling needed to install project components and blend improvements with the existing environment.

An intensive-level archaeological inventory was conducted for the entire APE in October 2017 during a previous phase of the project. This survey was completed by Transcon Environmental Inc. under UDSH project number U17TN0780 but was not previously submitted for consultation. Considering this recent survey additional identification efforts are not anticipated to complete the current project. The survey report will be submitted to the SHPO with the Determination of Eligibility document. A copy of the cultural resources inventory results report will be kept on file at the UDOT Region Four Headquarters as well as BRCA and will be available for your review upon request.

At your request, the FHWA and the UDOT staff will be available to meet with you to discuss any concerns you might have about the project. Should you have any questions or concerns about this project and/or wish to be a consulting party, feel free to contact me at 801-910-2035 or lizrobinson@utah.gov. We would also appreciate any suggestions you might have about other groups or individuals that we should contact regarding this project or ways that we may more effectively consult with your Tribe/Band.

To facilitate our consultation with you regarding this project, we would greatly appreciate a response to this letter within 30 days of receipt.

Thank you for your attention to this project notification and any comments you may have.

Sincerely,

Liz Robinson

Elijat min

Cultural Resources Program Manager UDOT Central Environmental

Enclosures

cc: Mr. Russell Begave, President

Mr. Jonathan Nez, Vice-President

Ms. Tamara Billie, Cultural Resources Compliance Section

Mr. Tim Begaye, Traditional Culture Program



GARY R. HERBERT Governor

SPENCER J. COX Lieutenant Governor

DEPARTMENT OF TRANSPORTATION

CARLOS M. BRACERAS, P.E. Executive Director

SHANE M. MARSHALL, P.E. Deputy Director of Engineering and Operations

TERIANNE S. NEWELL, P.E.
Deputy Director of Planning and Investment

October 9, 2018

Ms. Tamara Billie Navajo Nation P.O. Box 4950 Window Rock, AZ 86515

RE: UDOT Project No. F-0012(43)15; SR-12 Emergency Stabilization Phase 2, Garfield County, Utah (PIN

15632).

Notification of Project and Invitation to be a Section 106 Consulting Party

Dear Ms. Billie,

The Utah Department of Transportation (UDOT) is preparing to undertake the subject project. The Utah Department of Transportation (UDOT) is preparing to undertake the subject federally-funded project, which includes lands within the Bryce Canyon National Park (BRCA). UDOT intends to prepare a state environmental assessment (SES) and conduct necessary environmental studies to evaluate potential transportation solutions for the proposed project. The UDOT and BRCA have agreed to be joint lead agencies in relation to the EA process under the National Environmental Policy Act, but as specified in Section 36 CFR 800.2(a)(2), have agreed that UDOT be designated the lead federal agency for compliance with 36CFR Part 800.

In accordance with Parts 3.1.1 and 3.2 of the Memorandum of Understanding Between the Federal Highway Administration and the Utah Department of Transportation Concerning State of Utah's Participation in the Surface Transportation Project Delivery Program Pursuant to 23 USC §327 (executed January 17, 2017), the UDOT assumes responsibility, assigned by the Federal Highway Administration (FHWA), for ensuring compliance with Section 106 of the NHPA and with Section 4(f) of the DOT Act of 1966, as amended. FHWA retains the responsibility for government-to-government consultation with Indian Tribes and this notification is sent on behalf of FHWA. Direct government-to-government consultation with FHWA is available upon request.

In compliance with Section 106 of the National Historic Preservation Act, we request that you review the information in this letter and enclosed project information to determine if there are any historic properties of traditional religious and/or cultural importance that may be affected by the proposed undertaking. If you feel that there are any historic properties that may be impacted, we request your notification as such and your participation as a consulting party during the development of the environmental document. Please be assured that, in accordance with confidentiality and disclosure stipulations in Section 304 of the NHPA, the UDOT will maintain strict confidentiality about certain types of information regarding traditional religious and/or cultural places that may be affected by this proposed undertaking.

The area of potential effects (APE) for the Project is best illustrated in the enclosed Project APE Map. The APE for cultural resources will include the proposed footprint of all active project alternatives as well as the land transfer (see attached map). The APE for the roadway is approximately 3.5 miles long will be an average of 200 feet wide, with additional APE to include areas to the north and south of the roadway necessary for cuts/fills. This APE will accommodate any grading, cutting, or filling needed to install project components and blend improvements with the existing environment.

An intensive-level archaeological inventory was conducted for the entire APE in October 2017 during a previous phase of the project. This survey was completed by Transcon Environmental Inc. under UDSH project number U17TN0780 but was not previously submitted for consultation. Considering this recent survey additional identification efforts are not anticipated to complete the current project. The survey report will be submitted to the SHPO with the Determination of Eligibility document. A copy of the cultural resources inventory results report will be kept on file at the UDOT Region Four Headquarters as well as BRCA and will be available for your review upon request.

At your request, the FHWA and the UDOT staff will be available to meet with you to discuss any concerns you might have about the project. Should you have any questions or concerns about this project and/or wish to be a consulting party, feel free to contact me at 801-910-2035 or lizrobinson@utah.gov. We would also appreciate any suggestions you might have about other groups or individuals that we should contact regarding this project or ways that we may more effectively consult with your Tribe/Band.

To facilitate our consultation with you regarding this project, we would greatly appreciate a response to this letter within 30 days of receipt.

Thank you for your attention to this project notification and any comments you may have.

Sincerely,

Liz Robinson

Elijat min

Cultural Resources Program Manager UDOT Central Environmental

Enclosures

cc: Mr. Russell Begaye, President

Mr. Jonathan Nez, Vice-President

Ms. Ora Marek-Martinez, Historical Preservation Department Manager/THPO

Mr. Tim Begaye, Traditional Culture Program



GARY R. HERBERT Governor

SPENCER J. COX Lieutenant Governor

DEPARTMENT OF TRANSPORTATION

CARLOS M. BRACERAS, P.E. Executive Director

SHANE M. MARSHALL, P.E. Deputy Director of Engineering and Operations

TERIANNE S. NEWELL, P.E.
Deputy Director of Planning and Investment

October 9, 2018

Mr. Tim Begaye Navajo Nation P.O. Box 4950 Window Rock, AZ 86515

RE: UDOT Project No. F-0012(43)15; SR-12 Emergency Stabilization Phase 2, Garfield County, Utah (PIN

15632).

Notification of Project and Invitation to be a Section 106 Consulting Party

Dear Mr. Begaye,

The Utah Department of Transportation (UDOT) is preparing to undertake the subject project. The Utah Department of Transportation (UDOT) is preparing to undertake the subject federally-funded project, which includes lands within the Bryce Canyon National Park (BRCA). UDOT intends to prepare a state environmental assessment (SES) and conduct necessary environmental studies to evaluate potential transportation solutions for the proposed project. The UDOT and BRCA have agreed to be joint lead agencies in relation to the EA process under the National Environmental Policy Act, but as specified in Section 36 CFR 800.2(a)(2), have agreed that UDOT be designated the lead federal agency for compliance with 36CFR Part 800.

In accordance with Parts 3.1.1 and 3.2 of the Memorandum of Understanding Between the Federal Highway Administration and the Utah Department of Transportation Concerning State of Utah's Participation in the Surface Transportation Project Delivery Program Pursuant to 23 USC §327 (executed January 17, 2017), the UDOT assumes responsibility, assigned by the Federal Highway Administration (FHWA), for ensuring compliance with Section 106 of the NHPA and with Section 4(f) of the DOT Act of 1966, as amended. FHWA retains the responsibility for government-to-government consultation with Indian Tribes and this notification is sent on behalf of FHWA. Direct government-to-government consultation with FHWA is available upon request.

In compliance with Section 106 of the National Historic Preservation Act, we request that you review the information in this letter and enclosed project information to determine if there are any historic properties of traditional religious and/or cultural importance that may be affected by the proposed undertaking. If you feel that there are any historic properties that may be impacted, we request your notification as such and your participation as a consulting party during the development of the environmental document. Please be assured that, in accordance with confidentiality and disclosure stipulations in Section 304 of the NHPA, the UDOT will maintain strict confidentiality about certain types of information regarding traditional religious and/or cultural places that may be affected by this proposed undertaking.

The area of potential effects (APE) for the Project is best illustrated in the enclosed Project APE Map. The APE for cultural resources will include the proposed footprint of all active project alternatives as well as the land transfer (see attached map). The APE for the roadway is approximately 3.5 miles long will be an average of 200 feet wide, with additional APE to include areas to the north and south of the roadway necessary for cuts/fills. This APE will accommodate any grading, cutting, or filling needed to install project components and blend improvements with the existing environment.

An intensive-level archaeological inventory was conducted for the entire APE in October 2017 during a previous phase of the project. This survey was completed by Transcon Environmental Inc. under UDSH project number U17TN0780 but was not previously submitted for consultation. Considering this recent survey additional identification efforts are not anticipated to complete the current project. The survey report will be submitted to the SHPO with the Determination of Eligibility document. A copy of the cultural resources inventory results report will be kept on file at the UDOT Region Four Headquarters as well as BRCA and will be available for your review upon request.

At your request, the FHWA and the UDOT staff will be available to meet with you to discuss any concerns you might have about the project. Should you have any questions or concerns about this project and/or wish to be a consulting party, feel free to contact me at 801-910-2035 or lizrobinson@utah.gov. We would also appreciate any suggestions you might have about other groups or individuals that we should contact regarding this project or ways that we may more effectively consult with your Tribe/Band.

To facilitate our consultation with you regarding this project, we would greatly appreciate a response to this letter within 30 days of receipt.

Thank you for your attention to this project notification and any comments you may have.

Sincerely,

Liz Robinson

Elijat min

Cultural Resources Program Manager UDOT Central Environmental

Enclosures

cc: Mr. Russell Begaye, President

Mr. Jonathan Nez, Vice-President

Ms. Ora Marek-Martinez, Historical Preservation Department Manager/THPO

Ms. Tamara Billie, Cultural Resources Compliance Section



Liz Robinson < lizrobinson@utah.gov>

UDOT Project No. F-0012 (43) 15;SR-12 Emergency Stabilization Phase 2

1 message

Timothy Begay <tbegay@navajo-nsn.gov>
To: "lizrobinson@utah.gov" <lizrobinson@utah.gov>

Tue, Nov 13, 2018 at 11:26 AM

Dear Ms. Robinson:

The Navajo Nation Heritage and Historic Preservation Department has reviewed your letter dated October 15, 2018 regarding Utah Department of transportation proposed project area to extends along SR-12 within Bryce Canyon Nation Park from MP 14.42 to 18. 16, include full-depth pavement recostruction within the 2017 lands slide area, in Garfield County, Ut.

The Navajo Nation has no concerns with the project and no further consultation is need with the Navajo Nation. Thank you for consulting the Navajo Naton.

Timothy C. Begay, Navajo Cultural Specialist NN Heritage & Historic Preservation Dep't PO Box 4950 Window Rock, AZ 86515

Office: 928-871-7152



GARY R. HERBERT Governor

SPENCER J. COX Lieutenant Governor

DEPARTMENT OF TRANSPORTATION

CARLOS M. BRACERAS, P.E. Executive Director

SHANE M. MARSHALL, P.E. Deputy Director of Engineering and Operations

TERIANNE S. NEWELL, P.E.
Deputy Director of Planning and Investment

October 9, 2018

Mr. Herman G. Honanie Hopi Tribe P.O. Box 123 Kykotsmovi, AZ 86039

RE: UDOT Project No. F-0012(43)15; SR-12 Emergency Stabilization Phase 2, Garfield County, Utah (PIN

15632).

Notification of Project and Invitation to be a Section 106 Consulting Party

Dear Mr. Honanie,

The Utah Department of Transportation (UDOT) is preparing to undertake the subject project. The Utah Department of Transportation (UDOT) is preparing to undertake the subject federally-funded project, which includes lands within the Bryce Canyon National Park (BRCA). UDOT intends to prepare a state environmental assessment (SES) and conduct necessary environmental studies to evaluate potential transportation solutions for the proposed project. The UDOT and BRCA have agreed to be joint lead agencies in relation to the EA process under the National Environmental Policy Act, but as specified in Section 36 CFR 800.2(a)(2), have agreed that UDOT be designated the lead federal agency for compliance with 36CFR Part 800.

In accordance with Parts 3.1.1 and 3.2 of the Memorandum of Understanding Between the Federal Highway Administration and the Utah Department of Transportation Concerning State of Utah's Participation in the Surface Transportation Project Delivery Program Pursuant to 23 USC §327 (executed January 17, 2017), the UDOT assumes responsibility, assigned by the Federal Highway Administration (FHWA), for ensuring compliance with Section 106 of the NHPA and with Section 4(f) of the DOT Act of 1966, as amended. FHWA retains the responsibility for government-to-government consultation with Indian Tribes and this notification is sent on behalf of FHWA. Direct government-to-government consultation with FHWA is available upon request.

In compliance with Section 106 of the National Historic Preservation Act, we request that you review the information in this letter and enclosed project information to determine if there are any historic properties of traditional religious and/or cultural importance that may be affected by the proposed undertaking. If you feel that there are any historic properties that may be impacted, we request your notification as such and your participation as a consulting party during the development of the environmental document. Please be assured that, in accordance with confidentiality and disclosure stipulations in Section 304 of the NHPA, the UDOT will maintain strict confidentiality about certain types of information regarding traditional religious and/or cultural places that may be affected by this proposed undertaking.

The area of potential effects (APE) for the Project is best illustrated in the enclosed Project APE Map. The APE for cultural resources will include the proposed footprint of all active project alternatives as well as the land transfer (see attached map). The APE for the roadway is approximately 3.5 miles long will be an average of 200 feet wide, with additional APE to include areas to the north and south of the roadway necessary for cuts/fills. This APE will accommodate any grading, cutting, or filling needed to install project components and blend improvements with the existing environment.

An intensive-level archaeological inventory was conducted for the entire APE in October 2017 during a previous phase of the project. This survey was completed by Transcon Environmental Inc. under UDSH project number U17TN0780 but was not previously submitted for consultation. Considering this recent survey additional identification efforts are not anticipated to complete the current project. The survey report will be submitted to the SHPO with the Determination of Eligibility document. A copy of the cultural resources inventory results report will be kept on file at the UDOT Region Four Headquarters as well as BRCA and will be available for your review upon request.

At your request, the FHWA and the UDOT staff will be available to meet with you to discuss any concerns you might have about the project. Should you have any questions or concerns about this project and/or wish to be a consulting party, feel free to contact me at 801-910-2035 or lizrobinson@utah.gov. We would also appreciate any suggestions you might have about other groups or individuals that we should contact regarding this project or ways that we may more effectively consult with your Tribe/Band.

To facilitate our consultation with you regarding this project, we would greatly appreciate a response to this letter within 30 days of receipt.

Thank you for your attention to this project notification and any comments you may have.

Sincerely,

Liz Robinson

Cultural Resources Program Manager

UDOT Central Environmental

Elijat min

Enclosures

cc: Mr. Leigh Kuwanwisiwma, Director, Cultural Preservation Office



GARY R. HERBERT Governor

SPENCER J. COX Lieutenant Governor

DEPARTMENT OF TRANSPORTATION

CARLOS M. BRACERAS, P.E. Executive Director

SHANE M. MARSHALL, P.E. Deputy Director of Engineering and Operations

TERIANNE S. NEWELL, P.E.
Deputy Director of Planning and Investment

October 9, 2018

Mr. Leigh Kuwanwisiwma Hopi Tribe P.O. Box 123 Kykotsmovi, AZ 86039

RE: UDOT Project No. F-0012(43)15; SR-12 Emergency Stabilization Phase 2, Garfield County, Utah (PIN

15632).

Notification of Project and Invitation to be a Section 106 Consulting Party

Dear Mr. Kuwanwisiwma,

The Utah Department of Transportation (UDOT) is preparing to undertake the subject project. The Utah Department of Transportation (UDOT) is preparing to undertake the subject federally-funded project, which includes lands within the Bryce Canyon National Park (BRCA). UDOT intends to prepare a state environmental assessment (SES) and conduct necessary environmental studies to evaluate potential transportation solutions for the proposed project. The UDOT and BRCA have agreed to be joint lead agencies in relation to the EA process under the National Environmental Policy Act, but as specified in Section 36 CFR 800.2(a)(2), have agreed that UDOT be designated the lead federal agency for compliance with 36CFR Part 800.

In accordance with Parts 3.1.1 and 3.2 of the Memorandum of Understanding Between the Federal Highway Administration and the Utah Department of Transportation Concerning State of Utah's Participation in the Surface Transportation Project Delivery Program Pursuant to 23 USC §327 (executed January 17, 2017), the UDOT assumes responsibility, assigned by the Federal Highway Administration (FHWA), for ensuring compliance with Section 106 of the NHPA and with Section 4(f) of the DOT Act of 1966, as amended. FHWA retains the responsibility for government-to-government consultation with Indian Tribes and this notification is sent on behalf of FHWA. Direct government-to-government consultation with FHWA is available upon request.

In compliance with Section 106 of the National Historic Preservation Act, we request that you review the information in this letter and enclosed project information to determine if there are any historic properties of traditional religious and/or cultural importance that may be affected by the proposed undertaking. If you feel that there are any historic properties that may be impacted, we request your notification as such and your participation as a consulting party during the development of the environmental document. Please be assured that, in accordance with confidentiality and disclosure stipulations in Section 304 of the NHPA, the UDOT will maintain strict confidentiality about certain types of information regarding traditional religious and/or cultural places that may be affected by this proposed undertaking.

The area of potential effects (APE) for the Project is best illustrated in the enclosed Project APE Map. The APE for cultural resources will include the proposed footprint of all active project alternatives as well as the land transfer (see attached map). The APE for the roadway is approximately 3.5 miles long will be an average of 200 feet wide, with additional APE to include areas to the north and south of the roadway necessary for cuts/fills. This APE will accommodate any grading, cutting, or filling needed to install project components and blend improvements with the existing environment.

An intensive-level archaeological inventory was conducted for the entire APE in October 2017 during a previous phase of the project. This survey was completed by Transcon Environmental Inc. under UDSH project number U17TN0780 but was not previously submitted for consultation. Considering this recent survey additional identification efforts are not anticipated to complete the current project. The survey report will be submitted to the SHPO with the Determination of Eligibility document. A copy of the cultural resources inventory results report will be kept on file at the UDOT Region Four Headquarters as well as BRCA and will be available for your review upon request.

At your request, the FHWA and the UDOT staff will be available to meet with you to discuss any concerns you might have about the project. Should you have any questions or concerns about this project and/or wish to be a consulting party, feel free to contact me at 801-910-2035 or lizrobinson@utah.gov. We would also appreciate any suggestions you might have about other groups or individuals that we should contact regarding this project or ways that we may more effectively consult with your Tribe/Band.

To facilitate our consultation with you regarding this project, we would greatly appreciate a response to this letter within 30 days of receipt.

Thank you for your attention to this project notification and any comments you may have.

Sincerely,

Liz Robinson

Cultural Resources Program Manager

UDOT Central Environmental

Elijat min

Enclosures

cc: Mr. Herman Honanie, Chairman



Timothy L. Nuvangyaoma
CHAIRMAN

Clark W. Tenakhongva VICE-CHAIRMAN

October 18, 2018

Liz Robinson, Cultural Resources Program Manager Utah Department of Transportation 4501 South 2700 West P.O. Box 148450 Salt Lake City, Utah 84114

Re: SR-12 Emergency Stabilization Phase 2, Garfield County

Dear Ms. Robinson,

Thank you for your correspondence dated October 9, 2018, on behalf of the Federal Highway Administration, regarding the Utah Department of Transportation and National Park Service undertaking SR-12 Emergency Stabilization Phase 2 in Garfield County and Bryce Canyon National Park.

The Hopi Tribe claims cultural affiliation to earlier identifiable cultural groups in Utah. The Hopi Cultural Preservation Office supports the identification and avoidance of our ancestral sites, and we consider the prehistoric archaeological sites of our ancestors to be Traditional Cultural Properties. Therefore, we appreciate the Utah Department of Transportation's (UDOT) continuing solicitation of our input and your efforts to address our concerns.

The Hopi Cultural Preservation Office understands an archaeological survey of the project area has been conducted and a Determination of Eligibility will be prepared. Therefore, to enable us to determine if this undertaking may affect cultural resources significant to the Hopi Tribe, please provide us with copies of the survey report and Determination of Eligibility for review and comment.

For your information and future correspondences, Timothy L. Nuvangyaoma is now Chairman of the Hopi Tribe. If you have any questions or need additional information, please contact Terry Morgart at the Hopi Cultural Preservation Office at 928-734-3619 or tmorgart@hopi.nsn.us. Thank you for your consideration.

Respectfully

Stewart B. Koyiyumptewa, Program Manager

Hopi Cultural Preservation Office

xc: Utah State Historic Preservation Office



GARY R. HERBERT Governor

SPENCER J. COX Lieutenant Governor

DEPARTMENT OF TRANSPORTATION

CARLOS M. BRACERAS, P.E. Executive Director

SHANE M. MARSHALL, P.E. Deputy Director of Engineering and Operations

TERIANNE S. NEWELL, P.E.
Deputy Director of Planning and Investment

October 9, 2018

Mr. Charles F. Wood, Chairman Chemehuevi Indian Tribe P.O. Box 1976 Havasu Lake, CA 92363

RE: UDOT Project No. F-0012(43)15; SR-12 Emergency Stabilization Phase 2, Garfield County, Utah (PIN

15632).

Notification of Project and Invitation to be a Section 106 Consulting Party

Dear Mr. Wood.

The Utah Department of Transportation (UDOT) is preparing to undertake the subject project. The Utah Department of Transportation (UDOT) is preparing to undertake the subject federally-funded project, which includes lands within the Bryce Canyon National Park (BRCA). UDOT intends to prepare a state environmental assessment (SES) and conduct necessary environmental studies to evaluate potential transportation solutions for the proposed project. The UDOT and BRCA have agreed to be joint lead agencies in relation to the EA process under the National Environmental Policy Act, but as specified in Section 36 CFR 800.2(a)(2), have agreed that UDOT be designated the lead federal agency for compliance with 36CFR Part 800.

In accordance with Parts 3.1.1 and 3.2 of the Memorandum of Understanding Between the Federal Highway Administration and the Utah Department of Transportation Concerning State of Utah's Participation in the Surface Transportation Project Delivery Program Pursuant to 23 USC §327 (executed January 17, 2017), the UDOT assumes responsibility, assigned by the Federal Highway Administration (FHWA), for ensuring compliance with Section 106 of the NHPA and with Section 4(f) of the DOT Act of 1966, as amended. FHWA retains the responsibility for government-to-government consultation with Indian Tribes and this notification is sent on behalf of FHWA. Direct government-to-government consultation with FHWA is available upon request.

In compliance with Section 106 of the National Historic Preservation Act, we request that you review the information in this letter and enclosed project information to determine if there are any historic properties of traditional religious and/or cultural importance that may be affected by the proposed undertaking. If you feel that there are any historic properties that may be impacted, we request your notification as such and your participation as a consulting party during the development of the environmental document. Please be assured that, in accordance with confidentiality and disclosure stipulations in Section 304 of the NHPA, the UDOT will maintain strict confidentiality about certain types of information regarding traditional religious and/or cultural places that may be affected by this proposed undertaking.

for highway easement deed purposes. To prioritize the safety items, this project may be constructed with a phased approach. Some of the proposed construction work (e.g., additional road cuts) would include work below or beyond the existing imported roadbase materials in original (or native) ground.

The area of potential effects (APE) for the Project is best illustrated in the enclosed Project APE Map. The APE for cultural resources will include the proposed footprint of all active project alternatives as well as the land transfer (see attached map). The APE for the roadway is approximately 3.5 miles long will be an average of 200 feet wide, with additional APE to include areas to the north and south of the roadway necessary for cuts/fills. This APE will accommodate any grading, cutting, or filling needed to install project components and blend improvements with the existing environment.

An intensive-level archaeological inventory was conducted for the entire APE in October 2017 during a previous phase of the project. This survey was completed by Transcon Environmental Inc. under UDSH project number U17TN0780 but was not previously submitted for consultation. Considering this recent survey additional identification efforts are not anticipated to complete the current project. The survey report will be submitted to the SHPO with the Determination of Eligibility document. A copy of the cultural resources inventory results report will be kept on file at the UDOT Region Four Headquarters as well as BRCA and will be available for your review upon request.

At your request, the FHWA and the UDOT staff will be available to meet with you to discuss any concerns you might have about the project. Should you have any questions or concerns about this project and/or wish to be a consulting party, feel free to contact me at 801-910-2035 or lizrobinson@utah.gov. We would also appreciate any suggestions you might have about other groups or individuals that we should contact regarding this project or ways that we may more effectively consult with your Tribe/Band.

To facilitate our consultation with you regarding this project, we would greatly appreciate a response to this letter within 30 days of receipt.

Thank you for your attention to this project notification and any comments you may have.

Sincerely,

Liz Robinson

Cultural Resources Program Manager

UDOT Central Environmental

Elijah Min

Enclosures



GARY R. HERBERT Governor

SPENCER J. COX Lieutenant Governor

DEPARTMENT OF TRANSPORTATION

CARLOS M. BRACERAS, P.E. Executive Director

SHANE M. MARSHALL, P.E. Deputy Director of Engineering and Operations

TERIANNE S. NEWELL, P.E.
Deputy Director of Planning and Investment

October 9, 2018

Mr. Charley Buckets, Chairman Kaibab Band of Paiute Indians 1 North Pipe Spring Road Fredonia, AZ 86022

RE: UDOT Project No. F-0012(43)15; SR-12 Emergency Stabilization Phase 2, Garfield County, Utah (PIN

15632).

Notification of Project and Invitation to be a Section 106 Consulting Party

Dear Mr. Buckets,

The Utah Department of Transportation (UDOT) is preparing to undertake the subject project. The Utah Department of Transportation (UDOT) is preparing to undertake the subject federally-funded project, which includes lands within the Bryce Canyon National Park (BRCA). UDOT intends to prepare a state environmental assessment (SES) and conduct necessary environmental studies to evaluate potential transportation solutions for the proposed project. The UDOT and BRCA have agreed to be joint lead agencies in relation to the EA process under the National Environmental Policy Act, but as specified in Section 36 CFR 800.2(a)(2), have agreed that UDOT be designated the lead federal agency for compliance with 36CFR Part 800.

In accordance with Parts 3.1.1 and 3.2 of the Memorandum of Understanding Between the Federal Highway Administration and the Utah Department of Transportation Concerning State of Utah's Participation in the Surface Transportation Project Delivery Program Pursuant to 23 USC §327 (executed January 17, 2017), the UDOT assumes responsibility, assigned by the Federal Highway Administration (FHWA), for ensuring compliance with Section 106 of the NHPA and with Section 4(f) of the DOT Act of 1966, as amended. FHWA retains the responsibility for government-to-government consultation with Indian Tribes and this notification is sent on behalf of FHWA. Direct government-to-government consultation with FHWA is available upon request.

In compliance with Section 106 of the National Historic Preservation Act, we request that you review the information in this letter and enclosed project information to determine if there are any historic properties of traditional religious and/or cultural importance that may be affected by the proposed undertaking. If you feel that there are any historic properties that may be impacted, we request your notification as such and your participation as a consulting party during the development of the environmental document. Please be assured that, in accordance with confidentiality and disclosure stipulations in Section 304 of the NHPA, the UDOT will maintain strict confidentiality about certain types of information regarding traditional religious and/or cultural places that may be affected by this proposed undertaking.

The area of potential effects (APE) for the Project is best illustrated in the enclosed Project APE Map. The APE for cultural resources will include the proposed footprint of all active project alternatives as well as the land transfer (see attached map). The APE for the roadway is approximately 3.5 miles long will be an average of 200 feet wide, with additional APE to include areas to the north and south of the roadway necessary for cuts/fills. This APE will accommodate any grading, cutting, or filling needed to install project components and blend improvements with the existing environment.

An intensive-level archaeological inventory was conducted for the entire APE in October 2017 during a previous phase of the project. This survey was completed by Transcon Environmental Inc. under UDSH project number U17TN0780 but was not previously submitted for consultation. Considering this recent survey additional identification efforts are not anticipated to complete the current project. The survey report will be submitted to the SHPO with the Determination of Eligibility document. A copy of the cultural resources inventory results report will be kept on file at the UDOT Region Four Headquarters as well as BRCA and will be available for your review upon request.

At your request, the FHWA and the UDOT staff will be available to meet with you to discuss any concerns you might have about the project. Should you have any questions or concerns about this project and/or wish to be a consulting party, feel free to contact me at 801-910-2035 or lizrobinson@utah.gov. We would also appreciate any suggestions you might have about other groups or individuals that we should contact regarding this project or ways that we may more effectively consult with your Tribe/Band.

To facilitate our consultation with you regarding this project, we would greatly appreciate a response to this letter within 30 days of receipt.

Thank you for your attention to this project notification and any comments you may have.

Sincerely,

Liz Robinson

Elijah Min

Cultural Resources Program Manager UDOT Central Environmental

Enclosures



GARY R. HERBERT Governor

SPENCER J. COX Lieutenant Governor

DEPARTMENT OF TRANSPORTATION

CARLOS M. BRACERAS, P.E. Executive Director

SHANE M. MARSHALL, P.E. Deputy Director of Engineering and Operations

TERIANNE S. NEWELL, P.E.
Deputy Director of Planning and Investment

October 9, 2018

Mr. Benny Tso, Chairperson Las Vegas Tribe of Paiute Indians 1 Paiute Drive Las Vegas, NV 89106

RE: UDOT Project No. F-0012(43)15; SR-12 Emergency Stabilization Phase 2, Garfield County, Utah (PIN

15632).

Notification of Project and Invitation to be a Section 106 Consulting Party

Dear Mr. Tso,

The Utah Department of Transportation (UDOT) is preparing to undertake the subject project. The Utah Department of Transportation (UDOT) is preparing to undertake the subject federally-funded project, which includes lands within the Bryce Canyon National Park (BRCA). UDOT intends to prepare a state environmental assessment (SES) and conduct necessary environmental studies to evaluate potential transportation solutions for the proposed project. The UDOT and BRCA have agreed to be joint lead agencies in relation to the EA process under the National Environmental Policy Act, but as specified in Section 36 CFR 800.2(a)(2), have agreed that UDOT be designated the lead federal agency for compliance with 36CFR Part 800.

In accordance with Parts 3.1.1 and 3.2 of the Memorandum of Understanding Between the Federal Highway Administration and the Utah Department of Transportation Concerning State of Utah's Participation in the Surface Transportation Project Delivery Program Pursuant to 23 USC §327 (executed January 17, 2017), the UDOT assumes responsibility, assigned by the Federal Highway Administration (FHWA), for ensuring compliance with Section 106 of the NHPA and with Section 4(f) of the DOT Act of 1966, as amended. FHWA retains the responsibility for government-to-government consultation with Indian Tribes and this notification is sent on behalf of FHWA. Direct government-to-government consultation with FHWA is available upon request.

In compliance with Section 106 of the National Historic Preservation Act, we request that you review the information in this letter and enclosed project information to determine if there are any historic properties of traditional religious and/or cultural importance that may be affected by the proposed undertaking. If you feel that there are any historic properties that may be impacted, we request your notification as such and your participation as a consulting party during the development of the environmental document. Please be assured that, in accordance with confidentiality and disclosure stipulations in Section 304 of the NHPA, the UDOT will maintain strict confidentiality about certain types of information regarding traditional religious and/or cultural places that may be affected by this proposed undertaking.

The area of potential effects (APE) for the Project is best illustrated in the enclosed Project APE Map. The APE for cultural resources will include the proposed footprint of all active project alternatives as well as the land transfer (see attached map). The APE for the roadway is approximately 3.5 miles long will be an average of 200 feet wide, with additional APE to include areas to the north and south of the roadway necessary for cuts/fills. This APE will accommodate any grading, cutting, or filling needed to install project components and blend improvements with the existing environment.

An intensive-level archaeological inventory was conducted for the entire APE in October 2017 during a previous phase of the project. This survey was completed by Transcon Environmental Inc. under UDSH project number U17TN0780 but was not previously submitted for consultation. Considering this recent survey additional identification efforts are not anticipated to complete the current project. The survey report will be submitted to the SHPO with the Determination of Eligibility document. A copy of the cultural resources inventory results report will be kept on file at the UDOT Region Four Headquarters as well as BRCA and will be available for your review upon request.

At your request, the FHWA and the UDOT staff will be available to meet with you to discuss any concerns you might have about the project. Should you have any questions or concerns about this project and/or wish to be a consulting party, feel free to contact me at 801-910-2035 or lizrobinson@utah.gov. We would also appreciate any suggestions you might have about other groups or individuals that we should contact regarding this project or ways that we may more effectively consult with your Tribe/Band.

To facilitate our consultation with you regarding this project, we would greatly appreciate a response to this letter within 30 days of receipt.

Thank you for your attention to this project notification and any comments you may have.

Sincerely,

Liz Robinson

Elijah Min

Cultural Resources Program Manager UDOT Central Environmental

Enclosures



GARY R. HERBERT Governor

SPENCER J. COX Lieutenant Governor

DEPARTMENT OF TRANSPORTATION

CARLOS M. BRACERAS, P.E. Executive Director

SHANE M. MARSHALL, P.E. Deputy Director of Engineering and Operations

TERIANNE S. NEWELL, P.E.
Deputy Director of Planning and Investment

October 9, 2018

Mr. Harold Cuthair, Chairman Ute Mountain Ute Tribe 124 Mike Wash Road P.O. Box JJ Towaoc, CO 81334

RE: UDOT Project No. F-0012(43)15; SR-12 Emergency Stabilization Phase 2, Garfield County, Utah (PIN

15632).

Notification of Project and Invitation to be a Section 106 Consulting Party

Dear Mr. Cuthair.

The Utah Department of Transportation (UDOT) is preparing to undertake the subject project. The Utah Department of Transportation (UDOT) is preparing to undertake the subject federally-funded project, which includes lands within the Bryce Canyon National Park (BRCA). UDOT intends to prepare a state environmental assessment (SES) and conduct necessary environmental studies to evaluate potential transportation solutions for the proposed project. The UDOT and BRCA have agreed to be joint lead agencies in relation to the EA process under the National Environmental Policy Act, but as specified in Section 36 CFR 800.2(a)(2), have agreed that UDOT be designated the lead federal agency for compliance with 36CFR Part 800.

In accordance with Parts 3.1.1 and 3.2 of the Memorandum of Understanding Between the Federal Highway Administration and the Utah Department of Transportation Concerning State of Utah's Participation in the Surface Transportation Project Delivery Program Pursuant to 23 USC §327 (executed January 17, 2017), the UDOT assumes responsibility, assigned by the Federal Highway Administration (FHWA), for ensuring compliance with Section 106 of the NHPA and with Section 4(f) of the DOT Act of 1966, as amended. FHWA retains the responsibility for government-to-government consultation with Indian Tribes and this notification is sent on behalf of FHWA. Direct government-to-government consultation with FHWA is available upon request.

In compliance with Section 106 of the National Historic Preservation Act, we request that you review the information in this letter and enclosed project information to determine if there are any historic properties of traditional religious and/or cultural importance that may be affected by the proposed undertaking. If you feel that there are any historic properties that may be impacted, we request your notification as such and your participation as a consulting party during the development of the environmental document. Please be assured that, in accordance with confidentiality and disclosure stipulations in Section 304 of the NHPA, the UDOT will maintain strict confidentiality about certain types of information regarding traditional religious and/or cultural places that may be affected by this proposed undertaking.

for highway easement deed purposes. To prioritize the safety items, this project may be constructed with a phased approach. Some of the proposed construction work (e.g., additional road cuts) would include work below or beyond the existing imported roadbase materials in original (or native) ground.

The area of potential effects (APE) for the Project is best illustrated in the enclosed Project APE Map. The APE for cultural resources will include the proposed footprint of all active project alternatives as well as the land transfer (see attached map). The APE for the roadway is approximately 3.5 miles long will be an average of 200 feet wide, with additional APE to include areas to the north and south of the roadway necessary for cuts/fills. This APE will accommodate any grading, cutting, or filling needed to install project components and blend improvements with the existing environment.

An intensive-level archaeological inventory was conducted for the entire APE in October 2017 during a previous phase of the project. This survey was completed by Transcon Environmental Inc. under UDSH project number U17TN0780 but was not previously submitted for consultation. Considering this recent survey additional identification efforts are not anticipated to complete the current project. The survey report will be submitted to the SHPO with the Determination of Eligibility document. A copy of the cultural resources inventory results report will be kept on file at the UDOT Region Four Headquarters as well as BRCA and will be available for your review upon request.

At your request, the FHWA and the UDOT staff will be available to meet with you to discuss any concerns you might have about the project. Should you have any questions or concerns about this project and/or wish to be a consulting party, feel free to contact me at 801-910-2035 or lizrobinson@utah.gov. We would also appreciate any suggestions you might have about other groups or individuals that we should contact regarding this project or ways that we may more effectively consult with your Tribe/Band.

To facilitate our consultation with you regarding this project, we would greatly appreciate a response to this letter within 30 days of receipt.

Thank you for your attention to this project notification and any comments you may have.

Sincerely,

Liz Robinson

Cultural Resources Program Manager

UDOT Central Environmental

Elijah Min

Enclosures



GARY R. HERBERT Governor

SPENCER J. COX Lieutenant Governor

DEPARTMENT OF TRANSPORTATION

CARLOS M. BRACERAS, P.E. Executive Director

SHANE M. MARSHALL, P.E. Deputy Director of Engineering and Operations

TERIANNE S. NEWELL, P.E.
Deputy Director of Planning and Investment

October 9, 2018

Mr.Val R. Panteah Sr., Governor Zuni Tribe of the Zuni Reservation P.O. Box 339 Zuni, NM 87327

RE: UDOT Project No. F-0012(43)15; SR-12 Emergency Stabilization Phase 2, Garfield County, Utah (PIN

15632).

Notification of Project and Invitation to be a Section 106 Consulting Party

Dear Mr. Panteah,

The Utah Department of Transportation (UDOT) is preparing to undertake the subject project. The Utah Department of Transportation (UDOT) is preparing to undertake the subject federally-funded project, which includes lands within the Bryce Canyon National Park (BRCA). UDOT intends to prepare a state environmental assessment (SES) and conduct necessary environmental studies to evaluate potential transportation solutions for the proposed project. The UDOT and BRCA have agreed to be joint lead agencies in relation to the EA process under the National Environmental Policy Act, but as specified in Section 36 CFR 800.2(a)(2), have agreed that UDOT be designated the lead federal agency for compliance with 36CFR Part 800.

In accordance with Parts 3.1.1 and 3.2 of the Memorandum of Understanding Between the Federal Highway Administration and the Utah Department of Transportation Concerning State of Utah's Participation in the Surface Transportation Project Delivery Program Pursuant to 23 USC §327 (executed January 17, 2017), the UDOT assumes responsibility, assigned by the Federal Highway Administration (FHWA), for ensuring compliance with Section 106 of the NHPA and with Section 4(f) of the DOT Act of 1966, as amended. FHWA retains the responsibility for government-to-government consultation with Indian Tribes and this notification is sent on behalf of FHWA. Direct government-to-government consultation with FHWA is available upon request.

In compliance with Section 106 of the National Historic Preservation Act, we request that you review the information in this letter and enclosed project information to determine if there are any historic properties of traditional religious and/or cultural importance that may be affected by the proposed undertaking. If you feel that there are any historic properties that may be impacted, we request your notification as such and your participation as a consulting party during the development of the environmental document. Please be assured that, in accordance with confidentiality and disclosure stipulations in Section 304 of the NHPA, the UDOT will maintain strict confidentiality about certain types of information regarding traditional religious and/or cultural places that may be affected by this proposed undertaking.

The area of potential effects (APE) for the Project is best illustrated in the enclosed Project APE Map. The APE for cultural resources will include the proposed footprint of all active project alternatives as well as the land transfer (see attached map). The APE for the roadway is approximately 3.5 miles long will be an average of 200 feet wide, with additional APE to include areas to the north and south of the roadway necessary for cuts/fills. This APE will accommodate any grading, cutting, or filling needed to install project components and blend improvements with the existing environment.

An intensive-level archaeological inventory was conducted for the entire APE in October 2017 during a previous phase of the project. This survey was completed by Transcon Environmental Inc. under UDSH project number U17TN0780 but was not previously submitted for consultation. Considering this recent survey additional identification efforts are not anticipated to complete the current project. The survey report will be submitted to the SHPO with the Determination of Eligibility document. A copy of the cultural resources inventory results report will be kept on file at the UDOT Region Four Headquarters as well as BRCA and will be available for your review upon request.

At your request, the FHWA and the UDOT staff will be available to meet with you to discuss any concerns you might have about the project. Should you have any questions or concerns about this project and/or wish to be a consulting party, feel free to contact me at 801-910-2035 or lizrobinson@utah.gov. We would also appreciate any suggestions you might have about other groups or individuals that we should contact regarding this project or ways that we may more effectively consult with your Tribe/Band.

To facilitate our consultation with you regarding this project, we would greatly appreciate a response to this letter within 30 days of receipt.

Thank you for your attention to this project notification and any comments you may have.

Sincerely,

Liz Robinson

Elijah Min

Cultural Resources Program Manager UDOT Central Environmental

Enclosures



GARY R. HERBERT Governor

SPENCER J. COX Lieutenant Governor

DEPARTMENT OF TRANSPORTATION

CARLOS M. BRACERAS, P.E. Executive Director

SHANE M. MARSHALL, P.E. Deputy Director of Engineering and Operations

TERIANNE S. NEWELL, P.E.
Deputy Director of Planning and Investment

October 9, 2018

Mr. Rupert Steele Confederated Tribes of the Goshute Reservation P.O. BOX 6104/195 Tribal Center Rd. Ibapah, UT 84034

RE: UDOT Project No. F-0012(43)15; SR-12 Emergency Stabilization Phase 2, Garfield County, Utah (PIN

15632).

Notification of Project and Invitation to be a Section 106 Consulting Party

Dear Mr. Steele,

The Utah Department of Transportation (UDOT) is preparing to undertake the subject project. The Utah Department of Transportation (UDOT) is preparing to undertake the subject federally-funded project, which includes lands within the Bryce Canyon National Park (BRCA). UDOT intends to prepare a state environmental assessment (SES) and conduct necessary environmental studies to evaluate potential transportation solutions for the proposed project. The UDOT and BRCA have agreed to be joint lead agencies in relation to the EA process under the National Environmental Policy Act, but as specified in Section 36 CFR 800.2(a)(2), have agreed that UDOT be designated the lead federal agency for compliance with 36CFR Part 800.

In accordance with Parts 3.1.1 and 3.2 of the Memorandum of Understanding Between the Federal Highway Administration and the Utah Department of Transportation Concerning State of Utah's Participation in the Surface Transportation Project Delivery Program Pursuant to 23 USC §327 (executed January 17, 2017), the UDOT assumes responsibility, assigned by the Federal Highway Administration (FHWA), for ensuring compliance with Section 106 of the NHPA and with Section 4(f) of the DOT Act of 1966, as amended. FHWA retains the responsibility for government-to-government consultation with Indian Tribes and this notification is sent on behalf of FHWA. Direct government-to-government consultation with FHWA is available upon request.

In compliance with Section 106 of the National Historic Preservation Act, we request that you review the information in this letter and enclosed project information to determine if there are any historic properties of traditional religious and/or cultural importance that may be affected by the proposed undertaking. If you feel that there are any historic properties that may be impacted, we request your notification as such and your participation as a consulting party during the development of the environmental document. Please be assured that, in accordance with confidentiality and disclosure stipulations in Section 304 of the NHPA, the UDOT will maintain strict confidentiality about certain types of information regarding traditional religious and/or cultural places that may be affected by this proposed undertaking.

The area of potential effects (APE) for the Project is best illustrated in the enclosed Project APE Map. The APE for cultural resources will include the proposed footprint of all active project alternatives as well as the land transfer (see attached map). The APE for the roadway is approximately 3.5 miles long will be an average of 200 feet wide, with additional APE to include areas to the north and south of the roadway necessary for cuts/fills. This APE will accommodate any grading, cutting, or filling needed to install project components and blend improvements with the existing environment.

An intensive-level archaeological inventory was conducted for the entire APE in October 2017 during a previous phase of the project. This survey was completed by Transcon Environmental Inc. under UDSH project number U17TN0780 but was not previously submitted for consultation. Considering this recent survey additional identification efforts are not anticipated to complete the current project. The survey report will be submitted to the SHPO with the Determination of Eligibility document. A copy of the cultural resources inventory results report will be kept on file at the UDOT Region Four Headquarters as well as BRCA and will be available for your review upon request.

At your request, the FHWA and the UDOT staff will be available to meet with you to discuss any concerns you might have about the project. Should you have any questions or concerns about this project and/or wish to be a consulting party, feel free to contact me at 801-910-2035 or lizrobinson@utah.gov. We would also appreciate any suggestions you might have about other groups or individuals that we should contact regarding this project or ways that we may more effectively consult with your Tribe/Band.

To facilitate our consultation with you regarding this project, we would greatly appreciate a response to this letter within 30 days of receipt.

Thank you for your attention to this project notification and any comments you may have.

Sincerely,

Liz Robinson

Cultural Resources Program Manager

UDOT Central Environmental

Elijah Min

Enclosures

cc: Ms. Mary Pete-Freeman, Tribal Transportation Planner



GARY R. HERBERT Governor

SPENCER J. COX Lieutenant Governor

DEPARTMENT OF TRANSPORTATION

CARLOS M. BRACERAS, P.E. Executive Director

SHANE M. MARSHALL, P.E. Deputy Director of Engineering and Operations

TERIANNE S. NEWELL, P.E.
Deputy Director of Planning and Investment

October 9, 2018

Ms. Mary Pete-Freeman Confederated Tribes of the Goshute Reservation P.O. BOX 6104/195 Tribal Center Rd. Ibapah, UT 84034

RE: UDOT Project No. F-0012(43)15; SR-12 Emergency Stabilization Phase 2, Garfield County, Utah (PIN

15632).

Notification of Project and Invitation to be a Section 106 Consulting Party

Dear Ms. Pete-Freeman.

The Utah Department of Transportation (UDOT) is preparing to undertake the subject project. The Utah Department of Transportation (UDOT) is preparing to undertake the subject federally-funded project, which includes lands within the Bryce Canyon National Park (BRCA). UDOT intends to prepare a state environmental assessment (SES) and conduct necessary environmental studies to evaluate potential transportation solutions for the proposed project. The UDOT and BRCA have agreed to be joint lead agencies in relation to the EA process under the National Environmental Policy Act, but as specified in Section 36 CFR 800.2(a)(2), have agreed that UDOT be designated the lead federal agency for compliance with 36CFR Part 800.

In accordance with Parts 3.1.1 and 3.2 of the Memorandum of Understanding Between the Federal Highway Administration and the Utah Department of Transportation Concerning State of Utah's Participation in the Surface Transportation Project Delivery Program Pursuant to 23 USC §327 (executed January 17, 2017), the UDOT assumes responsibility, assigned by the Federal Highway Administration (FHWA), for ensuring compliance with Section 106 of the NHPA and with Section 4(f) of the DOT Act of 1966, as amended. FHWA retains the responsibility for government-to-government consultation with Indian Tribes and this notification is sent on behalf of FHWA. Direct government-to-government consultation with FHWA is available upon request.

In compliance with Section 106 of the National Historic Preservation Act, we request that you review the information in this letter and enclosed project information to determine if there are any historic properties of traditional religious and/or cultural importance that may be affected by the proposed undertaking. If you feel that there are any historic properties that may be impacted, we request your notification as such and your participation as a consulting party during the development of the environmental document. Please be assured that, in accordance with confidentiality and disclosure stipulations in Section 304 of the NHPA, the UDOT will maintain strict confidentiality about certain types of information regarding traditional religious and/or cultural places that may be affected by this proposed undertaking.

The area of potential effects (APE) for the Project is best illustrated in the enclosed Project APE Map. The APE for cultural resources will include the proposed footprint of all active project alternatives as well as the land transfer (see attached map). The APE for the roadway is approximately 3.5 miles long will be an average of 200 feet wide, with additional APE to include areas to the north and south of the roadway necessary for cuts/fills. This APE will accommodate any grading, cutting, or filling needed to install project components and blend improvements with the existing environment.

An intensive-level archaeological inventory was conducted for the entire APE in October 2017 during a previous phase of the project. This survey was completed by Transcon Environmental Inc. under UDSH project number U17TN0780 but was not previously submitted for consultation. Considering this recent survey additional identification efforts are not anticipated to complete the current project. The survey report will be submitted to the SHPO with the Determination of Eligibility document. A copy of the cultural resources inventory results report will be kept on file at the UDOT Region Four Headquarters as well as BRCA and will be available for your review upon request.

At your request, the FHWA and the UDOT staff will be available to meet with you to discuss any concerns you might have about the project. Should you have any questions or concerns about this project and/or wish to be a consulting party, feel free to contact me at 801-910-2035 or lizrobinson@utah.gov. We would also appreciate any suggestions you might have about other groups or individuals that we should contact regarding this project or ways that we may more effectively consult with your Tribe/Band.

To facilitate our consultation with you regarding this project, we would greatly appreciate a response to this letter within 30 days of receipt.

Thank you for your attention to this project notification and any comments you may have.

Sincerely,

Liz Robinson

Cultural Resources Program Manager

UDOT Central Environmental

Elijat min

Enclosures

cc: Mr. Rupert Steele, Chairman



GARY R. HERBERT Governor

SPENCER J. COX Lieutenant Governor

DEPARTMENT OF TRANSPORTATION

CARLOS M. BRACERAS, P.E. Executive Director

SHANE M. MARSHALL, P.E. Deputy Director of Engineering and Operations

TERIANNE S. NEWELL, P.E.
Deputy Director of Planning and Investment

October 9, 2018

Ms. Candace Bear Skull Valley Band of Goshute Indians 407 Skull Valley Rd. Skull Valley, UT 84029

RE: UDOT Project No. F-0012(43)15; SR-12 Emergency Stabilization Phase 2, Garfield County, Utah (PIN

5632).

Notification of Project and Invitation to be a Section 106 Consulting Party

Dear Ms. Bear,

The Utah Department of Transportation (UDOT) is preparing to undertake the subject project. The Utah Department of Transportation (UDOT) is preparing to undertake the subject federally-funded project, which includes lands within the Bryce Canyon National Park (BRCA). UDOT intends to prepare a state environmental assessment (SES) and conduct necessary environmental studies to evaluate potential transportation solutions for the proposed project. The UDOT and BRCA have agreed to be joint lead agencies in relation to the EA process under the National Environmental Policy Act, but as specified in Section 36 CFR 800.2(a)(2), have agreed that UDOT be designated the lead federal agency for compliance with 36CFR Part 800.

In accordance with Parts 3.1.1 and 3.2 of the Memorandum of Understanding Between the Federal Highway Administration and the Utah Department of Transportation Concerning State of Utah's Participation in the Surface Transportation Project Delivery Program Pursuant to 23 USC §327 (executed January 17, 2017), the UDOT assumes responsibility, assigned by the Federal Highway Administration (FHWA), for ensuring compliance with Section 106 of the NHPA and with Section 4(f) of the DOT Act of 1966, as amended. FHWA retains the responsibility for government-to-government consultation with Indian Tribes and this notification is sent on behalf of FHWA. Direct government-to-government consultation with FHWA is available upon request.

In compliance with Section 106 of the National Historic Preservation Act, we request that you review the information in this letter and enclosed project information to determine if there are any historic properties of traditional religious and/or cultural importance that may be affected by the proposed undertaking. If you feel that there are any historic properties that may be impacted, we request your notification as such and your participation as a consulting party during the development of the environmental document. Please be assured that, in accordance with confidentiality and disclosure stipulations in Section 304 of the NHPA, the UDOT will maintain strict confidentiality about certain types of information regarding traditional religious and/or cultural places that may be affected by this proposed undertaking.

The proposed project area extends along SR-12 within BRCA from MP 14.42 to 18.16, a distance of about 3.5 miles (see the enclosed study area map). This area experienced a significant landslide in 2017, and short-term repairs allowed resumption of normal operations on SR-12. Safety and transportation improvements are needed to address current and long-term safety and maintenance needs along the existing SR-12 highway. The improvements may include full-depth pavement reconstruction within the 2017 landslide area, roadway widening, the addition of bike and turn lanes, and a 23 CFR 710.601 Federal Land Transfer for the entire legal description of SR-12 within BRCA for highway easement deed purposes. To prioritize the safety items, this project may be constructed with a phased

The area of potential effects (APE) for the Project is best illustrated in the enclosed Project APE Map. The APE for cultural resources will include the proposed footprint of all active project alternatives as well as the land transfer (see attached map). The APE for the roadway is approximately 3.5 miles long will be an average of 200 feet wide, with additional APE to include areas to the north and south of the roadway necessary for cuts/fills. This APE will accommodate any grading, cutting, or filling needed to install project components and blend improvements with the existing environment.

An intensive-level archaeological inventory was conducted for the entire APE in October 2017 during a previous phase of the project. This survey was completed by Transcon Environmental Inc. under UDSH project number U17TN0780 but was not previously submitted for consultation. Considering this recent survey additional identification efforts are not anticipated to complete the current project. The survey report will be submitted to the SHPO with the Determination of Eligibility document. A copy of the cultural resources inventory results report will be kept on file at the UDOT Region Four Headquarters as well as BRCA and will be available for your review upon request.

At your request, the FHWA and the UDOT staff will be available to meet with you to discuss any concerns you might have about the project. Should you have any questions or concerns about this project and/or wish to be a consulting party, feel free to contact me at 801-910-2035 or lizrobinson@utah.gov. We would also appreciate any suggestions you might have about other groups or individuals that we should contact regarding this project or ways that we may more effectively consult with your Tribe/Band.

To facilitate our consultation with you regarding this project, we would greatly appreciate a response to this letter within 30 days of receipt.

Thank you for your attention to this project notification and any comments you may have.

Sincerely,

Liz Robinson Cultural Resources Program Manager UDOT Central Environmental

Elijah Min

Enclosures

cc:



GARY R. HERBERT Governor

SPENCER J. COX Lieutenant Governor

DEPARTMENT OF TRANSPORTATION

CARLOS M. BRACERAS, P.E. Executive Director

SHANE M. MARSHALL, P.E. Deputy Director of Engineering and Operations

TERIANNE S. NEWELL, P.E.
Deputy Director of Planning and Investment

October 9, 2018

Mr. Darren Parry Northwestern Band of Shoshone Nation 707 North Main Street Brigham City, UT 84302

RE: UDOT Project No. F-0012(43)15; SR-12 Emergency Stabilization Phase 2, Garfield County, Utah (PIN

15632).

Notification of Project and Invitation to be a Section 106 Consulting Party

Dear Mr. Parry,

The Utah Department of Transportation (UDOT) is preparing to undertake the subject project. The Utah Department of Transportation (UDOT) is preparing to undertake the subject federally-funded project, which includes lands within the Bryce Canyon National Park (BRCA). UDOT intends to prepare a state environmental assessment (SES) and conduct necessary environmental studies to evaluate potential transportation solutions for the proposed project. The UDOT and BRCA have agreed to be joint lead agencies in relation to the EA process under the National Environmental Policy Act, but as specified in Section 36 CFR 800.2(a)(2), have agreed that UDOT be designated the lead federal agency for compliance with 36CFR Part 800.

In accordance with Parts 3.1.1 and 3.2 of the Memorandum of Understanding Between the Federal Highway Administration and the Utah Department of Transportation Concerning State of Utah's Participation in the Surface Transportation Project Delivery Program Pursuant to 23 USC §327 (executed January 17, 2017), the UDOT assumes responsibility, assigned by the Federal Highway Administration (FHWA), for ensuring compliance with Section 106 of the NHPA and with Section 4(f) of the DOT Act of 1966, as amended. FHWA retains the responsibility for government-to-government consultation with Indian Tribes and this notification is sent on behalf of FHWA. Direct government-to-government consultation with FHWA is available upon request.

In compliance with Section 106 of the National Historic Preservation Act, we request that you review the information in this letter and enclosed project information to determine if there are any historic properties of traditional religious and/or cultural importance that may be affected by the proposed undertaking. If you feel that there are any historic properties that may be impacted, we request your notification as such and your participation as a consulting party during the development of the environmental document. Please be assured that, in accordance with confidentiality and disclosure stipulations in Section 304 of the NHPA, the UDOT will maintain strict confidentiality about certain types of information regarding traditional religious and/or cultural places that may be affected by this proposed undertaking.

The proposed project area extends along SR-12 within BRCA from MP 14.42 to 18.16, a distance of about 3.5 miles (see the enclosed study area map). This area experienced a significant landslide in 2017, and short-term repairs allowed resumption of normal operations on SR-12. Safety and transportation improvements are needed to address current and long-term safety and maintenance needs along the existing SR-12 highway. The improvements may include full-depth pavement reconstruction within the 2017 landslide area, roadway widening, the addition of bike and turn lanes, and a 23 CFR 710.601 Federal Land Transfer for the entire legal description of SR-12 within BRCA for highway easement deed purposes. To prioritize the safety items, this project may be constructed with a phased

The area of potential effects (APE) for the Project is best illustrated in the enclosed Project APE Map. The APE for cultural resources will include the proposed footprint of all active project alternatives as well as the land transfer (see attached map). The APE for the roadway is approximately 3.5 miles long will be an average of 200 feet wide, with additional APE to include areas to the north and south of the roadway necessary for cuts/fills. This APE will accommodate any grading, cutting, or filling needed to install project components and blend improvements with the existing environment.

An intensive-level archaeological inventory was conducted for the entire APE in October 2017 during a previous phase of the project. This survey was completed by Transcon Environmental Inc. under UDSH project number U17TN0780 but was not previously submitted for consultation. Considering this recent survey additional identification efforts are not anticipated to complete the current project. The survey report will be submitted to the SHPO with the Determination of Eligibility document. A copy of the cultural resources inventory results report will be kept on file at the UDOT Region Four Headquarters as well as BRCA and will be available for your review upon request.

At your request, the FHWA and the UDOT staff will be available to meet with you to discuss any concerns you might have about the project. Should you have any questions or concerns about this project and/or wish to be a consulting party, feel free to contact me at 801-910-2035 or lizrobinson@utah.gov. We would also appreciate any suggestions you might have about other groups or individuals that we should contact regarding this project or ways that we may more effectively consult with your Tribe/Band.

To facilitate our consultation with you regarding this project, we would greatly appreciate a response to this letter within 30 days of receipt.

Thank you for your attention to this project notification and any comments you may have.

Sincerely,

Liz Robinson

Cultural Resources Program Manager

UDOT Central Environmental

Elijah Min

Enclosures

cc: Ms. Patty Timbimboo-Madsen, Cultural and Natural Resource Manager



GARY R. HERBERT Governor

SPENCER J. COX Lieutenant Governor

DEPARTMENT OF TRANSPORTATION

CARLOS M. BRACERAS, P.E. Executive Director

SHANE M. MARSHALL, P.E. Deputy Director of Engineering and Operations

TERIANNE S. NEWELL, P.E.
Deputy Director of Planning and Investment

October 9, 2018

Ms. Patty Timbimboo-Madsen Northwestern Band of Shoshone Nation 707 North Main Street Brigham City, UT 84302

RE: UDOT Project No. F-0012(43)15; SR-12 Emergency Stabilization Phase 2, Garfield County, Utah (PIN

15632).

Notification of Project and Invitation to be a Section 106 Consulting Party

Dear Ms. Timbimboo-Madsen,

The Utah Department of Transportation (UDOT) is preparing to undertake the subject project. The Utah Department of Transportation (UDOT) is preparing to undertake the subject federally-funded project, which includes lands within the Bryce Canyon National Park (BRCA). UDOT intends to prepare a state environmental assessment (SES) and conduct necessary environmental studies to evaluate potential transportation solutions for the proposed project. The UDOT and BRCA have agreed to be joint lead agencies in relation to the EA process under the National Environmental Policy Act, but as specified in Section 36 CFR 800.2(a)(2), have agreed that UDOT be designated the lead federal agency for compliance with 36CFR Part 800.

In accordance with Parts 3.1.1 and 3.2 of the Memorandum of Understanding Between the Federal Highway Administration and the Utah Department of Transportation Concerning State of Utah's Participation in the Surface Transportation Project Delivery Program Pursuant to 23 USC §327 (executed January 17, 2017), the UDOT assumes responsibility, assigned by the Federal Highway Administration (FHWA), for ensuring compliance with Section 106 of the NHPA and with Section 4(f) of the DOT Act of 1966, as amended. FHWA retains the responsibility for government-to-government consultation with Indian Tribes and this notification is sent on behalf of FHWA. Direct government-to-government consultation with FHWA is available upon request.

In compliance with Section 106 of the National Historic Preservation Act, we request that you review the information in this letter and enclosed project information to determine if there are any historic properties of traditional religious and/or cultural importance that may be affected by the proposed undertaking. If you feel that there are any historic properties that may be impacted, we request your notification as such and your participation as a consulting party during the development of the environmental document. Please be assured that, in accordance with confidentiality and disclosure stipulations in Section 304 of the NHPA, the UDOT will maintain strict confidentiality about certain types of information regarding traditional religious and/or cultural places that may be affected by this proposed undertaking.

The proposed project area extends along SR-12 within BRCA from MP 14.42 to 18.16, a distance of about 3.5 miles (see the enclosed study area map). This area experienced a significant landslide in 2017, and short-term repairs allowed resumption of normal operations on SR-12. Safety and transportation improvements are needed to address current and long-term safety and maintenance needs along the existing SR-12 highway. The improvements may include full-depth pavement reconstruction within the 2017 landslide area, roadway widening, the addition of bike and turn lanes, and a 23 CFR 710.601 Federal Land Transfer for the entire legal description of SR-12 within BRCA for highway easement deed purposes. To prioritize the safety items, this project may be constructed with a phased

The area of potential effects (APE) for the Project is best illustrated in the enclosed Project APE Map. The APE for cultural resources will include the proposed footprint of all active project alternatives as well as the land transfer (see attached map). The APE for the roadway is approximately 3.5 miles long will be an average of 200 feet wide, with additional APE to include areas to the north and south of the roadway necessary for cuts/fills. This APE will accommodate any grading, cutting, or filling needed to install project components and blend improvements with the existing environment.

An intensive-level archaeological inventory was conducted for the entire APE in October 2017 during a previous phase of the project. This survey was completed by Transcon Environmental Inc. under UDSH project number U17TN0780 but was not previously submitted for consultation. Considering this recent survey additional identification efforts are not anticipated to complete the current project. The survey report will be submitted to the SHPO with the Determination of Eligibility document. A copy of the cultural resources inventory results report will be kept on file at the UDOT Region Four Headquarters as well as BRCA and will be available for your review upon request.

At your request, the FHWA and the UDOT staff will be available to meet with you to discuss any concerns you might have about the project. Should you have any questions or concerns about this project and/or wish to be a consulting party, feel free to contact me at 801-910-2035 or lizrobinson@utah.gov. We would also appreciate any suggestions you might have about other groups or individuals that we should contact regarding this project or ways that we may more effectively consult with your Tribe/Band.

To facilitate our consultation with you regarding this project, we would greatly appreciate a response to this letter within 30 days of receipt.

Thank you for your attention to this project notification and any comments you may have.

Sincerely,

Liz Robinson

Elijah Min

Cultural Resources Program Manager

UDOT Central Environmental

Enclosures

cc: Mr. Daren Parry, Chairman



GARY R. HERBERT Governor

SPENCER J. COX Lieutenant Governor

DEPARTMENT OF TRANSPORTATION

CARLOS M. BRACERAS, P.E. Executive Director

SHANE M. MARSHALL, P.E. Deputy Director of Engineering and Operations

TERIANNE S. NEWELL, P.E.
Deputy Director of Planning and Investment

October 9, 2018

Mr. Robert Tom Moapa Band of Paiute Indians P.O. Box 340 Moapa, NV 89025

RE: UDOT Project No. F-0012(43)15; SR-12 Emergency Stabilization Phase 2, Garfield County, Utah (PIN

15632).

Notification of Project and Invitation to be a Section 106 Consulting Party

Dear Mr. Tom,

The Utah Department of Transportation (UDOT) is preparing to undertake the subject project. The Utah Department of Transportation (UDOT) is preparing to undertake the subject federally-funded project, which includes lands within the Bryce Canyon National Park (BRCA). UDOT intends to prepare a state environmental assessment (SES) and conduct necessary environmental studies to evaluate potential transportation solutions for the proposed project. The UDOT and BRCA have agreed to be joint lead agencies in relation to the EA process under the National Environmental Policy Act, but as specified in Section 36 CFR 800.2(a)(2), have agreed that UDOT be designated the lead federal agency for compliance with 36CFR Part 800.

In accordance with Parts 3.1.1 and 3.2 of the Memorandum of Understanding Between the Federal Highway Administration and the Utah Department of Transportation Concerning State of Utah's Participation in the Surface Transportation Project Delivery Program Pursuant to 23 USC §327 (executed January 17, 2017), the UDOT assumes responsibility, assigned by the Federal Highway Administration (FHWA), for ensuring compliance with Section 106 of the NHPA and with Section 4(f) of the DOT Act of 1966, as amended. FHWA retains the responsibility for government-to-government consultation with Indian Tribes and this notification is sent on behalf of FHWA. Direct government-to-government consultation with FHWA is available upon request.

In compliance with Section 106 of the National Historic Preservation Act, we request that you review the information in this letter and enclosed project information to determine if there are any historic properties of traditional religious and/or cultural importance that may be affected by the proposed undertaking. If you feel that there are any historic properties that may be impacted, we request your notification as such and your participation as a consulting party during the development of the environmental document. Please be assured that, in accordance with confidentiality and disclosure stipulations in Section 304 of the NHPA, the UDOT will maintain strict confidentiality about certain types of information regarding traditional religious and/or cultural places that may be affected by this proposed undertaking.

The proposed project area extends along SR-12 within BRCA from MP 14.42 to 18.16, a distance of about 3.5 miles (see the enclosed study area map). This area experienced a significant landslide in 2017, and short-term repairs allowed resumption of normal operations on SR-12. Safety and transportation improvements are needed to address current and long-term safety and maintenance needs along the existing SR-12 highway. The improvements may include full-depth pavement reconstruction within the 2017 landslide area, roadway widening, the addition of bike and turn lanes, and a 23 CFR 710.601 Federal Land Transfer for the entire legal description of SR-12 within BRCA for highway easement deed purposes. To prioritize the safety items, this project may be constructed with a phased

The area of potential effects (APE) for the Project is best illustrated in the enclosed Project APE Map. The APE for cultural resources will include the proposed footprint of all active project alternatives as well as the land transfer (see attached map). The APE for the roadway is approximately 3.5 miles long will be an average of 200 feet wide, with additional APE to include areas to the north and south of the roadway necessary for cuts/fills. This APE will accommodate any grading, cutting, or filling needed to install project components and blend improvements with the existing environment.

An intensive-level archaeological inventory was conducted for the entire APE in October 2017 during a previous phase of the project. This survey was completed by Transcon Environmental Inc. under UDSH project number U17TN0780 but was not previously submitted for consultation. Considering this recent survey additional identification efforts are not anticipated to complete the current project. The survey report will be submitted to the SHPO with the Determination of Eligibility document. A copy of the cultural resources inventory results report will be kept on file at the UDOT Region Four Headquarters as well as BRCA and will be available for your review upon request.

At your request, the FHWA and the UDOT staff will be available to meet with you to discuss any concerns you might have about the project. Should you have any questions or concerns about this project and/or wish to be a consulting party, feel free to contact me at 801-910-2035 or lizrobinson@utah.gov. We would also appreciate any suggestions you might have about other groups or individuals that we should contact regarding this project or ways that we may more effectively consult with your Tribe/Band.

To facilitate our consultation with you regarding this project, we would greatly appreciate a response to this letter within 30 days of receipt.

Thank you for your attention to this project notification and any comments you may have.

Sincerely,

Liz Robinson

Cultural Resources Program Manager

UDOT Central Environmental

Elijat min

Enclosures

cc: Ms. Ural Begaye, Director, Cultural Committee



GARY R. HERBERT Governor

SPENCER J. COX Lieutenant Governor

DEPARTMENT OF TRANSPORTATION

CARLOS M. BRACERAS, P.E. Executive Director

SHANE M. MARSHALL, P.E. Deputy Director of Engineering and Operations

TERIANNE S. NEWELL, P.E.
Deputy Director of Planning and Investment

October 9, 2018

Ms. Ural Begay Moapa Band of Paiute Indians P.O. Box 628 Moapa, NV 89025

RE: UDOT Project No. F-0012(43)15; SR-12 Emergency Stabilization Phase 2, Garfield County, Utah (PIN

15632).

Notification of Project and Invitation to be a Section 106 Consulting Party

Dear Ms. Begay,

The Utah Department of Transportation (UDOT) is preparing to undertake the subject project. The Utah Department of Transportation (UDOT) is preparing to undertake the subject federally-funded project, which includes lands within the Bryce Canyon National Park (BRCA). UDOT intends to prepare a state environmental assessment (SES) and conduct necessary environmental studies to evaluate potential transportation solutions for the proposed project. The UDOT and BRCA have agreed to be joint lead agencies in relation to the EA process under the National Environmental Policy Act, but as specified in Section 36 CFR 800.2(a)(2), have agreed that UDOT be designated the lead federal agency for compliance with 36CFR Part 800.

In accordance with Parts 3.1.1 and 3.2 of the Memorandum of Understanding Between the Federal Highway Administration and the Utah Department of Transportation Concerning State of Utah's Participation in the Surface Transportation Project Delivery Program Pursuant to 23 USC §327 (executed January 17, 2017), the UDOT assumes responsibility, assigned by the Federal Highway Administration (FHWA), for ensuring compliance with Section 106 of the NHPA and with Section 4(f) of the DOT Act of 1966, as amended. FHWA retains the responsibility for government-to-government consultation with Indian Tribes and this notification is sent on behalf of FHWA. Direct government-to-government consultation with FHWA is available upon request.

In compliance with Section 106 of the National Historic Preservation Act, we request that you review the information in this letter and enclosed project information to determine if there are any historic properties of traditional religious and/or cultural importance that may be affected by the proposed undertaking. If you feel that there are any historic properties that may be impacted, we request your notification as such and your participation as a consulting party during the development of the environmental document. Please be assured that, in accordance with confidentiality and disclosure stipulations in Section 304 of the NHPA, the UDOT will maintain strict confidentiality about certain types of information regarding traditional religious and/or cultural places that may be affected by this proposed undertaking.

The proposed project area extends along SR-12 within BRCA from MP 14.42 to 18.16, a distance of about 3.5 miles (see the enclosed study area map). This area experienced a significant landslide in 2017, and short-term repairs allowed resumption of normal operations on SR-12. Safety and transportation improvements are needed to address current and long-term safety and maintenance needs along the existing SR-12 highway. The improvements may include full-depth pavement reconstruction within the 2017 landslide area, roadway widening, the addition of bike and turn lanes, and a 23 CFR 710.601 Federal Land Transfer for the entire legal description of SR-12 within BRCA for highway easement deed purposes. To prioritize the safety items, this project may be constructed with a phased

The area of potential effects (APE) for the Project is best illustrated in the enclosed Project APE Map. The APE for cultural resources will include the proposed footprint of all active project alternatives as well as the land transfer (see attached map). The APE for the roadway is approximately 3.5 miles long will be an average of 200 feet wide, with additional APE to include areas to the north and south of the roadway necessary for cuts/fills. This APE will accommodate any grading, cutting, or filling needed to install project components and blend improvements with the existing environment.

An intensive-level archaeological inventory was conducted for the entire APE in October 2017 during a previous phase of the project. This survey was completed by Transcon Environmental Inc. under UDSH project number U17TN0780 but was not previously submitted for consultation. Considering this recent survey additional identification efforts are not anticipated to complete the current project. The survey report will be submitted to the SHPO with the Determination of Eligibility document. A copy of the cultural resources inventory results report will be kept on file at the UDOT Region Four Headquarters as well as BRCA and will be available for your review upon request.

At your request, the FHWA and the UDOT staff will be available to meet with you to discuss any concerns you might have about the project. Should you have any questions or concerns about this project and/or wish to be a consulting party, feel free to contact me at 801-910-2035 or lizrobinson@utah.gov. We would also appreciate any suggestions you might have about other groups or individuals that we should contact regarding this project or ways that we may more effectively consult with your Tribe/Band.

To facilitate our consultation with you regarding this project, we would greatly appreciate a response to this letter within 30 days of receipt.

Thank you for your attention to this project notification and any comments you may have.

Sincerely,

Liz Robinson


Cultural Resources Program Manager

UDOT Central Environmental

Elijat min

Enclosures

cc: Mr. Robert Tom, Chairman



DEPARTMENT OF TRANSPORTATION

CARLOS M. BRACERAS, P.E. Executive Director

JASON E. DAVIS, P.E.
Deputy Director of Engineering and Operations

TERIANNE S. NEWELL, P.E.
Deputy Director of Planning and Investment

July 31, 2019

Brandon Weston Environmental Services Director Utah Department of Transportation 4501 South 2700 West Salt Lake City, UT 84119

RE:

UDOT Project No. F-0012(43)15, SR12 Emergency Slope Stabilization Phase II, Garfield County, Utah

(PIN 15632)

Section 4(f) De Minimis Impacts Finding Concurrence Request

Dear Mr. Weston:

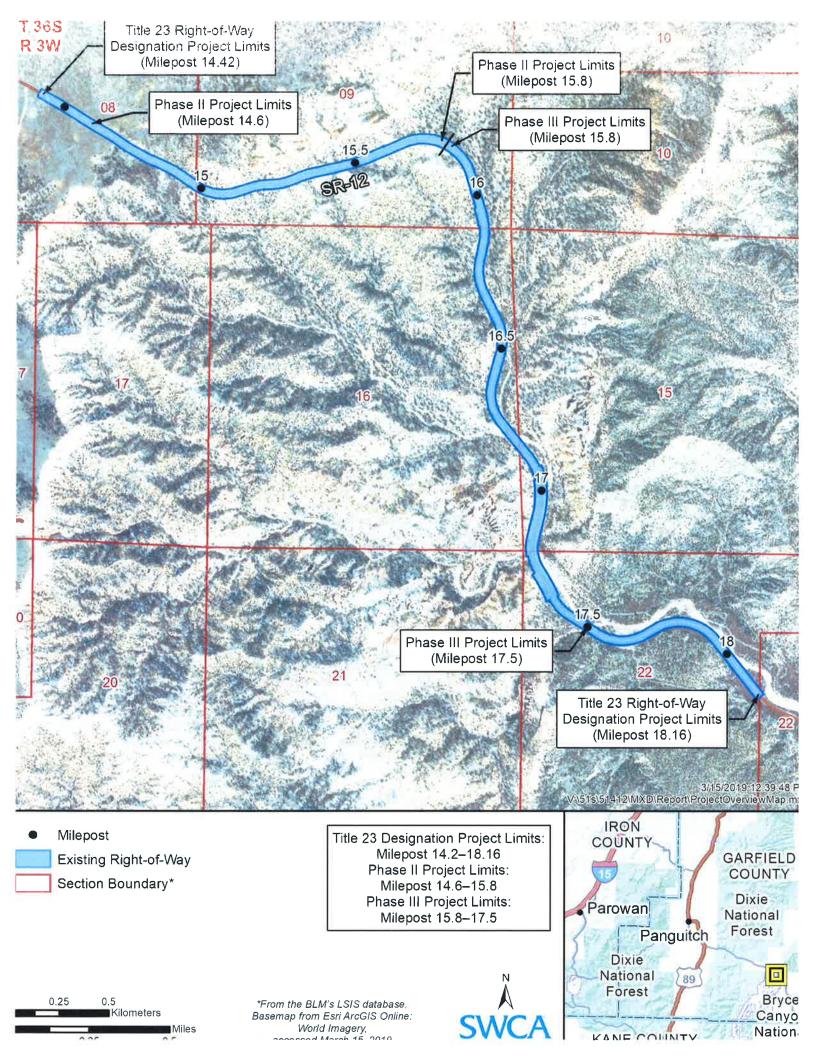
The Utah Department of Transportation (UDOT) is preparing to undertake the subject federal-aid project In accordance with Part 3.2.1 of the *Memorandum of Understanding Between the Federal Highway Administration and the Utah Department of Transportation Concerning State of Utah's Participation in the Surface Transportation Project Delivery Program Pursuant to 23 USC §327 (executed January 17, 2017)*, the UDOT assumes responsibility, assigned by the Federal Highway Administration (FHWA), for ensuring compliance with Section 4(f) of the Department of Transportation Act of 1966, 23 U.S.C. § 138 (as amended) and 49 U.S.C. § 303 (as amended). The purpose of this letter is to request your concurrence with the recommendation that, pursuant to Section 6009 of the Safe, Accountable, Flexible, Efficient Transportation Equity Act: A Legacy for Users (SAFETEA-LU) and the associated FHWA guidance, a Section 4(f) *de minimis* impact finding is appropriate for the Bamberger Trail affected by the subject project.

UDOT is evaluating long-term improvements along the portion of Utah State Road 12 (SR-12) that passes through Bryce Canyon National Park (BRCA). The proposed project area extends along SR-12 within BRCA from MP 14.42 to 18.16, a distance of about 3.74 miles (see the enclosed study area map). This area experienced a significant landslide in 2017, and short-term repairs allowed resumption of normal operations on SR-12. Safety and transportation improvements are needed to address current and long-term safety and maintenance needs along the existing SR-12 highway. The improvements may include full-depth pavement reconstruction, roadway widening, drainage improvements and slope stability solutions, the addition of bike and turn lanes, and a 23 CFR 710.601 Federal Land Transfer for the entire legal description of SR-12 within BRCA for highway easement deed purposes. To prioritize the safety items, this project may be constructed with a phased approach.

The Section 4(f) resource affected by this project is the BRCA, which is a 55.98 m² national park in south-western Utah. Key features of the BRCA are the natural spire-shaped rock formations known as hoodoos, cultural resources, other geologic formations, and natural ecosystems. The BRCA offers extensive hiking trails, camping, ranger programs and dark night skies. SR-12 runs generally northeast-southwest through the northern portion of the BRCA and provides access to the visitor center and several trailheads while passing by several notable geologic features.

The transportation use of the park, as summarized above, does not adversely affect any of the activities, features, and attributes that qualify the BRCA for protection under Section 4(f).

The BRCA Administration, who has jurisdiction over the park, has been consulted and informed of the intent to make a Section 4(f) de minimis impact finding based on their written concurrence that the project will not adversely



As the official with jurisdiction, UDOT is affording the BRCA administration an opportunity to review and comment on the Section 4(f) evaluation for this project, as required by 23CFR 774. The public will also be afforded an opportunity to review and comment on this finding and UDOT will inform the BRCA administration of any responses.

Please review this document and, providing you agree with the findings contained herein, sign and date the signature line at the end of this letter. Should you have any questions concerning this matter, please contact me at 801-910-2035 and lizrobinson@utah.gov.

Sincerely,

Liz Robinson

Cultural Resources Program Manager

Utah Department of Transportation

Regarding the BRCA, I concur with the Section 4(f) evaluation described above and understand UDOT's intent to make a Section 4(f) de minimis impact finding based on this written concurrence.

Linda Mazzu

Superintendent, Bryce Canyon National Park



MEMORANDUM

Date: Monday, August 5, 2019

To: Brandon Weston

UDOT Environmental Services Director

From: Rod Hess

UDOT Senior Landscape Architect

RE: ENVIRONMENTAL REVIEW FOR WATER OF THE UNITED STATES

PROJECT PURPOSE, DESCRIPTION AND SCOPE OF WORK

The Utah Department of Transportation (UDOT) proposes the above referenced federally-funded project to stabilize, preserve highway infrastructure and improve traffic and safety along SR-12 between MP 14.6 and 17.5. This project will be completed in multiple phases. Phase I to correct the impacts of a landslide that occurred in February 2017 along SR-12, near MP 14 was previously completed. The current and upcoming project, Phase 2, will take place between MP 14.6 and MP 15.8. The future and final Phase is occur within MP 15.8 and MP 17.5

To satisfy the purpose and need of the project, Phase 2 proposes to widen SR-12, between MP 14.6 and MP 15.8, to accommodate three travel lanes, paved shoulders and bicycle lanes in both directions within a portion of the limits. Phase 2 will also include long-term geotechnical and/or structural improvements within the landslide area, surface and subsurface drainage solutions, full depth pavement reconstruction, utility relocation, required safety improvements, and redefine the State Right-of-Way through Bryce Canyon National Park

Separate Alternatives are being evaluated to implement Phase 2. Alternative 1 would complete a full reconstruction of SR-12 with above described activities with the necessary roadway widening occurring along the westbound direction (north side of SR-12). Alternative 2 (Preferred Alternative) proposed to satisfy the purpose of Phase 2 by widening SR-12 along the eastbound direction (south side of SR-12). Both Alternatives will meet intent of the purpose and need of Phase 2 with some minor revisions to project elements based on location of widening.

Future Phase 3 project improvements along SR-12, between MP 15.8 and MP 17.5 would include roadway widening to accommodate bike lanes in both directions, required safety improvements, widening near MP 17.2 for westbound left turn lane and eastbound merge left at the Mossy Cave trailhead. Phase 3 may also include the need to widen the Mossy Cave Bridge but currently no final determination has been made potential action.

Identification and analysis of Waters of the United States (WOTUS), including wetlands and additional waters regulated by the State of Utah, through its Stream Alteration Program has been studied by a consultant (Transcon Environmental, Inc.).

Based on a review of the project information and water resource analysis and findings, UDOT provides the following recommendations for the proposed project:

Water Resources and Wetlands:

Transcon Environmental, Inc. completed an official US Army Corps of Engineers (Army Corps) Aquatic Resources Delineation Report within the project limits in 2018. During the initial analysis, field evaluation and documentation, several aquatic resources were identified. Eight (8) unnamed intermittent/ephemeral drainages were found either crossing or flowing adjacent to SR-12. One (1) perennial flowing stream (Paria River) was also found within the project. No other WOTUS, including wetlands were identified or mapped. Other erosional features, swales and roadside ditches were documented within the survey boundary of the SR-12 study area.



The eight (8) unnamed intermittent/ephemeral drainages and Paria River (9 features in total) would likely be considered jurisdictional by the Army Corps and could be subject to regulations under Section 404 of the Clean based on linear foot and acreage of permanent impacts of each aquatic resource. The Paria River, perennial stream, is considered a water of the State of Utah and will require a Stream Alteration Permit from the Utah Division of Water Rights for any project activities that are proposed in Phase III of this project.

The other erosional features, swales or roadside ditches would not be regulated by either the Army Corps or the State of Utah.

Roadway widening and improvements proposed during Phase II of this project along SR-12 between MP 15.8 and MP 17.5 will have limited temporary or permanent impacts to the mapped intermittent/ephemeral drainages. These impacts would not require an Army Corps permit because the overall amount of impacts to each of separate features would be minimal and fall below the permitting requirements identified in Nationwide Permit 14 established by the Army Corps. In addition, the project would not be required to obtain a Stream Alteration Permit from the State of Utah for these same impacts because the nature of the intermittent/ephemeral drainages are considered exempt from the Stream Alteration Permit program.

Phase III improvements to SR-12 between MP 15.8 and MP 17.5 have the potential to cause temporary or permanent impacts to the Paria River, a perennial channel. Based on the location and overall impacts to the Paria River that may occur during Phase III, the project will need to coordinate with both the Army Corps and Utah Division of Water Rights during design and determine the appropriate type of permitting necessary. If permitting is required based project design and coordination, the project must obtain required permits.

Mitigation Commitments:

- 1. Phase II of this project is not required to obtain a permit from either the Army Corps or State of Utah.
- 2. Phase III of this project must coordinate with the Army Corps and State of Utah during the design phase to determine what type of permitting would be required. Obtain necessary required permit based on project impacts and coordination.



GARY R. HERBERT Governor

SPENCER J. COX Lieutenant Governor

DEPARTMENT OF TRANSPORTATION

CARLOS M. BRACERAS, P.E. Executive Director

JASON E. DAVIS, P.E.
Deputy Director of Engineering and Operations

TERIANNE S. NEWELL, P.E.
Deputy Director of Planning and Investment

July 31, 2019

Brandon Weston Environmental Services Director Utah Department of Transportation 4501 South 2700 West Salt Lake City, UT 84119

RE: UDOT Project No. F-0012(43)15, SR12 Emergency Slope Stabilization Phase II, Garfield County, Utah

(PIN 15632).

Section 4(f) De Minimis Impacts Finding Concurrence Request

Dear Mr. Weston:

The Utah Department of Transportation (UDOT) is preparing to undertake the subject federal-aid project In accordance with Part 3.2.1 of the *Memorandum of Understanding Between the Federal Highway Administration and the Utah Department of Transportation Concerning State of Utah's Participation in the Surface Transportation Project Delivery Program Pursuant to 23 USC §327 (executed January 17, 2017)*, the UDOT assumes responsibility, assigned by the Federal Highway Administration (FHWA), for ensuring compliance with Section 4(f) of the Department of Transportation Act of 1966, 23 U.S.C. § 138 (as amended) and 49 U.S.C. § 303 (as amended). The purpose of this letter is to request your concurrence with the recommendation that, pursuant to Section 6009 of the Safe, Accountable, Flexible, Efficient Transportation Equity Act: A Legacy for Users (SAFETEA-LU) and the associated FHWA guidance, a Section 4(f) *de minimis* impact finding is appropriate for the Bamberger Trail affected by the subject project.

UDOT is evaluating long-term improvements along the portion of Utah State Road 12 (SR-12) that passes through Bryce Canyon National Park (BRCA). The proposed project area extends along SR-12 within BRCA from MP 14.42 to 18.16, a distance of about 3.74 miles (see the enclosed study area map). This area experienced a significant landslide in 2017, and short-term repairs allowed resumption of normal operations on SR-12. Safety and transportation improvements are needed to address current and long-term safety and maintenance needs along the existing SR-12 highway. The improvements may include full-depth pavement reconstruction, roadway widening, drainage improvements and slope stability solutions, the addition of bike and turn lanes, and a 23 CFR 710.601 Federal Land Transfer for the entire legal description of SR-12 within BRCA for highway easement deed purposes. To prioritize the safety items, this project may be constructed with a phased approach.

The Section 4(f) resource affected by this project is the BRCA, which is a 55.98 m² national park in south-western Utah. Key features of the BRCA are the natural spire-shaped rock formations known as hoodoos, cultural resources, other geologic formations, and natural ecosystems. The BRCA offers extensive hiking trails, camping, ranger programs and dark night skies. SR-12 runs generally northeast-southwest through the northern portion of the BRCA and provides access to the visitor center and several trailheads while passing by several notable geologic features.

The transportation use of the park, as summarized above, does not adversely affect any of the activities, features, and attributes that qualify the BRCA for protection under Section 4(f).

The BRCA Administration, who has jurisdiction over the park, has been consulted and informed of the intent to make a Section 4(f) *de minimis* impact finding based on their written concurrence that the project will not adversely

affect the activities, features, and attributes that qualify this trail for protection under Section 4(f) (see enclosed letter dated April 10, 2019). The public has been afforded an opportunity to review and comment on this project, including its effects on the BRCA. No comments concerning this finding were received.

Based on the foregoing analysis, it is recommended that a Section 4(f) *de minimis* impact finding be approved for the BRCA affected by this project. Please review this document and, providing you agree with the findings contained herein, sign and date the signature line at the end of this letter. Should you have questions concerning this matter, please contact me at 801-910-2035 or lizrobinson@utah.gov

Sincerely,

Liz Robinson

Elijate Min

UDOT Cultural Resources Program Manager

Concurrence:

Brandon Weston

UDOT Environmental Services Director

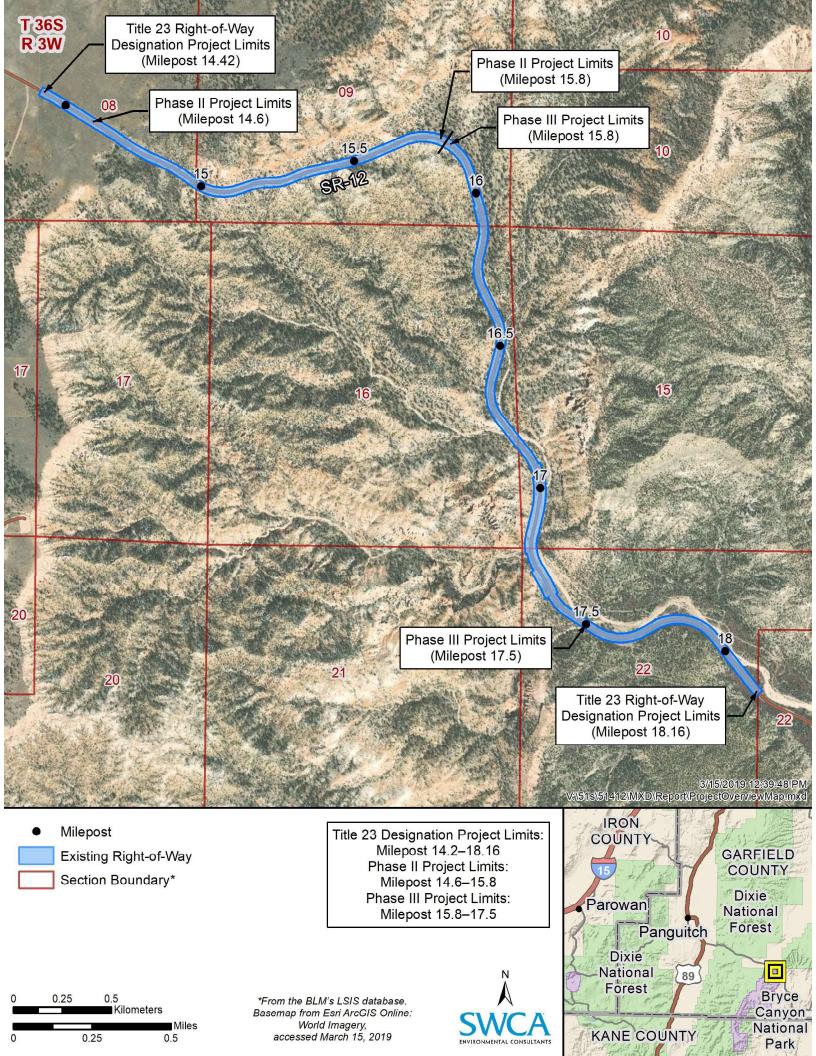
Jul 31, 2019

Date

Enclosure: Project Impact Map

Official with Jurisdiction Concurrence

Public Notice





GARY R. HERBERT Governor

SPENCER J. COX Lieutenant Governor

DEPARTMENT OF TRANSPORTATION

CARLOS M. BRACERAS, P.E. Executive Director

JASON E. DAVIS, P.E.
Deputy Director of Engineering and Operations

TERIANNE S. NEWELL, P.E.
Deputy Director of Planning and Investment

April 10, 2019

Linda Mazzu Superintendent Bryce Canyon National Park P.O. Box 640201 Bryce UT 84764

RE:

UDOT Project No. F-0012(43)15, SR12 Emergency Slope Stabilization Phase II, Garfield County, Utah

PIN 15632).

Notification of Section 4(f) De Minimis Impacts Finding.

Dear Ms. Mazzu:

The Utah Department of Transportation (UDOT) is preparing to undertake the subject federal-aid project. The purpose of this letter is to notify you that UDOT intends to make a *de minimis* impact finding regarding Bryce Canyon National Park (BRCA), pursuant to Section 4(f) of the Department of Transportation Act of 1966, 23 CFR 774, and Section 6009 of the Safe, Accountable, Flexible, Efficient Transportation Equity Act: A Legacy for Users (SAFETEA-LU). The review, consultation and other actions required by these laws and rules are being carried out by UDOT pursuant to 23 USC 327 and a Memorandum of Understanding (MOU) dated January 17, 2017, and executed by the Federal Highway Administration (FHWA) and UDOT. In accordance with Part 3.2.1 of the MOU, the UDOT assumes responsibility, assigned by the Federal Highway Administration (FHWA), for ensuring compliance with Section 4(f) of the Department of Transportation Act of 1966, 23 U.S.C. § 138 (as amended) and 49 U.S.C. § 303 (as amended).

UDOT, as joint lead agencies with BRCA, has initiated an Environmental Assessment (EA) on a proposal to address current and future transportation and safety needs at BRCA along SR-12. The proposed project area extends along SR-12 within BRCA from MP 14.42 to 18.16, a distance of about 3.74 miles (see the enclosed study area map). This area experienced a significant landslide in 2017, and short-term repairs allowed resumption of normal operations on SR-12. Safety and transportation improvements are needed to address current and long-term safety and maintenance needs along the existing SR-12 highway. The improvements may include full-depth pavement reconstruction, roadway widening, drainage improvements and slope stability solutions, the addition of bike and turn lanes, and a 23 CFR 710.601 Federal Land Transfer for the entire legal description of SR-12 within BRCA for highway easement deed purposes. To prioritize the safety items, this project may be constructed with a phased approach.

The Section 4(f) resource affected by this project is the BRCA, which is a 55.98 m² national park in south-western Utah. Key features of the BRCA are the natural spire-shaped rock formations known as hoodoos, cultural resources, other geologic formations, and natural ecosystems. The BRCA offers extensive hiking trails, camping, ranger programs and dark night skies. SR-12 runs generally northeast-southwest through the northern portion of the BRCA and provides access to the visitor center and several trailheads while passing by several notable geologic features.

The transportation use of the resource, as summarized above, does not adversely affect any of the activities, features, and attributes that qualify BRCA for protection under Section 4(f). Therefore, UDOT has determined that this project will result in a Section 4(f) use of the BRCA and qualifies as a *de minimis* impact.

As the official with jurisdiction, UDOT is affording the BRCA administration an opportunity to review and comment on the Section 4(f) evaluation for this project, as required by 23CFR 774. The public will also be afforded an opportunity to review and comment on this finding and UDOT will inform the BRCA administration of any responses.

Please review this document and, providing you agree with the findings contained herein, sign and date the signature line at the end of this letter. Should you have any questions concerning this matter, please contact me at 801-910-2035 and lizrobinson@utah.gov.

Sincerely,

Liz Robinson

Cultural Resources Program Manager Utah Department of Transportation

Regarding the BRCA, I concur with the Section 4(f) evaluation described above and understand UDOT's intent to make a Section 4(f) de minimis impact finding based on this written concurrence.

Linda Mazzu

Superintendent, Bryce Canyon National Park

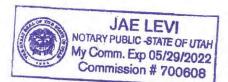
4770 S. 5600 W. WEST VALLEY CITY, UTAH 84118 FED.TAX I.D.# 87-0217663 801-204-6910

Deseret News



The Salt Lake Tribune

CUSTOMER NAME AND ADDRESS		ACCOUN'	T NUMBER	7
SOMERS-JARAMILLO & ASSOCIATES, INC, ACCOUNTS PAYABLE 2257 S 1100 E STE 104		9001	490401	
SALT LAKE CITY UT 84106			DATE 6/11/2019	
ACCOUNT NAME				1
SOMERS-JARAMILLO & ASSOCIATES, INC.			Common base of	THE STATE OF THE COMMENT OF THE STATE OF THE
TELEPHONE	ORDER#	INVOICE	The National Park Serv	PUBLIC NOTICE ice (NPS) and Utah Department of Transportation (UDOT) are sefety and mobility on State Route 12 in Bryce Canyon Na-
8015300933	0001255625 /	101255625-0	tional Park (BRCA) betw UDOT and NPS are per Ocial, economic, and envi	ice (NPS) and Utah Department of Transportation (UDOT) are safety and mobility on State Route 12 in Bryce Canyon Na- veen mileposts 14.42-18.16. forming an Environmental Assessment (EA) to evaluate the so- ironmental impacts of the proposed improvements to SR 12: assing tone approximately one mile east lost travel lane and shoulder
PUBLICATION SCHEDULE	0001200020 /			assing tane approximately one mile east lost travel lane and shoulder ders cription and map of the highway alignment
START 05/28/2019 END 06/11/2019				ment period will be open from May 28. June 27, 2019. A house format will be held on June 18, 2019 from 5 – 7 p.m. Center, 20 North Main Street, Tropic Utah. The EA is availabilitie for public review and comment. Paper copies of the liable at the following UDOT offices:
CUSTOMER REFERENCE NUMBER			ble on the project we document are also avai	
SR 12 EA Legal Notice			UDOT Cent 4501 Con Taylorsvill 84129	tral Complex UDOT Region 4 stitution Bivd 210 W 800 S e, UT Richfield, UT
CAPTION				84701 bimitted via the project website www.udot.utah.gov/ or by emailing SR12BryceCanyon@utah.gov through 11:59 p.
PUBLIC NOTICE The National Park Service (NP	S) and Utah De	partment o	m. on June 27, 2019.	
SIZE			with Disabilities Act (AL please contact the pro- dations can be provide	e accessible according to the requirements of the American SA). If you have any special language, audio or visual nead- ject at least 72 hours prior to the meeting so that accommo- d.
41 LINES 3 COLUMN(S)			Federal environmental UDOT pursuant to 23 U	ct. lew, consultation, and other actions required by applicable laws for filis project are being or have been carried-out by SC 327 and a Memorandum of Understanding dated January and by FHWA and UDOT.
TIMES TOTAL COST			CONTACT INFO: SR1 2BryceCanyon@uto 888-556-0232	th.gov
6 418.28			888-556-0232 udot.utah.gov/go/SR12 1255625	2BryceCanyon UPAXLP
AS NEWSPAPER AGENCY COMPANY, LLC dba UNITED TO PUBLIC NOTICE The National Function of Public Notice The National Function of State Route 12 in B Function of Public Notice Route 12 in B Function of State County in the English Language Stalt Lake County in the State of Utah. Notice Rewspaper Publication Date and Remains Rignature act Utah Code 46-2-101; 46-3-104. Sublished on State 05/28/2019 End 06/11	Park Service (NPS) OR SOMERS-JA DIA GROUP, AGEN WITH GENERAL CE IS ALSO POST ON UTAHLEGA	and Utah DARAMILLO OF FOR DES CIRCULATION OF ON UTA	Department of Tra & ASSOCIATE ERET NEWS AND ON IN UTAH, AN AHLEGALS.COM NDEFINITELY.	Ansportation (UDOT) are partnering to CS, INC, WAS PUBLISHED BY THE D THE SALT LAKE TRIBUNE, DAILY ND PUBLISHED IN SALT LAKE CITY, ON THE SAME DAY AS THE FIRST
TATE OF UTAH)				
OUNTY OFSALT LAKE)				
UBSCRIBED AND SWORN TO BEFORE ME ON THIS	11TH DA	AY OF JU	NE IN THE	E YEAR 2019
Y_LORAINE GUDMUNDSON.				
	NOTARY PU	AE LEVI BLIC -STATE OF		Jac Levi



NOTARY PUBLIC SIGNATURE

State Route 12 Road Stabilization and Improvements

1	APPENDIX D
2	Public Outreach and Engagement Report
3	



Environmental Assessment

A UDOT & BRYCE CANYON NATIONAL PARK STUDY

PUBLIC OUTREACH AND ENGAGEMENT REPORT

July 12, 2019







CONTENTS

EXECUTIVE SUMMARY	3
APPENDIX A – Stakeholder Contact List	6
APPENDIX B – Project Newsletter	12
APPENDIX C – Project Mailer	14
APPENDIX D – Mailer Distribution Map	16
APPENDIX E– Project Email Updates	17
APPENDIX F – Websites	23
APPENDIX G – Open House Materials	26
APPENDIX H – Legal Notice and Proof of Publication	39
APPENDIX I – Media Advisory	41
APPENDIX J – Open House Sign-in Sheet	42
APPENDIX K – Comment Management Matrix	44
APPENDIX L – Original Comments Received	51

EXECUTIVE SUMMARY

In advance of the release of the S.R. 12 Environmental Assessment Document for public review, the project public involvement (PI) team coordinated with a variety of stakeholders to inform them of the project and publicize the document's release and comment period. This report documents the public information and engagement activities implemented during the time period from May to July 2019.

Stakeholders

The PI team called local municipalities and coordinated with Bryce Canyon National Park Staff to build an email list of interested and potentially affected stakeholders including, but not limited to:

- Local municipalities
 - Tropic, Bryce, Henrieville, Hatch, Cannonville, Panguitch, Kanab
- Area business owners
- Area residents
- Iron and Garfield County Commissioners
- Iron and Garfield County personnel
- NGOs
- Bureau of Land Management
- Native American Tribes
- U.S. Fish and Wildlife Service
- U.S. Forest Service
- U.S. Department of Agriculture
- Universities including Southern Utah University and Utah State University
- Local media outlets and the Associated Press

The full list of email subscribers and businesses visited is attached as Appendix A.

Outreach Tactics

A newsletter (Appendix B) was distributed in person to 85 businesses along S.R. 12 from Panguitch to Cannonville on May 31, 2019. Business owners and managers were presented with the newsletter and encouraged to subscribe to the email update list for information regarding the EA, Open House and future project developments.

575 postcard mailers (Appendix C) were distributed to all mail recipients from Panguitch to Cannonville on June 11, 2019. The postcard mailer announced the release of the EA, detailed the purpose and need, and announced the Open House. The mailer distribution map is also included as Appendix D.

Email newsletters provided information about the EA's purpose and need, announced the release and location of the document and publicized the comment period and open house information. Emails also reminded subscribers about the open house and final days of the comment period. These emails were distributed to a list of 214 subscribers on June 3, June 11, June 18 and June 27, 2019. Emails are attached as Appendix E.

The EA was hosted on a project-specific webpage within the UDOT website (www.udot.utah.gov/go/SR12 BryceCanyon). The EA was also listed on the National Parks Service (NPS) Planning, Environment and Public Comment (PEPC) site (https://parkplanning.nps.gov/projectHome.cfm?projectID=81089). Both sites provided an overview of the study, a link to download the EA and a link to provide comments electronically. Screenshots of both sites are included as Appendix F.

Public Hearing In Open House Format

On June 18, 2019, the project team held a public hearing in open house format at the Tropic Heritage Center in Tropic, Utah. This open house provided the opportunity for the public to review the document, gain more information about the purpose and need, schedule, alternatives, impacts and mitigations in person. Materials provided at the open house are included as Appendix G.



Members of the project team from UDOT, BRCA and consultants including the project Environmental lead, Designer and PI Team attended to assist the public by answering questions and sharing information about the document, process, alternatives and potential impacts.

In addition to the previously described outreach tactics, the open house was also specifically advertised via legal notice in the two statewide newspapers – *The Salt Lake Tribune* and *Descret News* on May 28 and June 11, 2019. The legal notice and proof of publication are included as Appendix H. On May 28, 2019, BRCA also issued a media advisory announcing the release of the document for comment, the comment period and the open house. This advisory is included as Appendix I.

Nine people attended the open house and signed in. Two or three others attended but declined to sign in. Of those who did sign in, several had already submitted comments via the electronic form. One person made a comment to the court reporter at the meeting. Hard-copy comment forms and three tablets linked to the electronic comment form were also available at the open house, but not utilized by attendees. The sign-in sheet is included as Appendix J.

Comments

Documentation of all comments received is included in the comment management matrix as Appendix K. PDFs of the original comments received in all formats – letter, electronic comment form, emails and via court reporter are also included as Appendix L.

Primarily, commenters were in support of the planned improvements and wanted to see additional improvements at the Mossy Cave trailhead, which are currently outside the scope of the first phase of the project. Several comments also requested additional paleontological investigation, which the team is taking steps to move forward prior to construction.

APPENDIX A: SR-12 Bryce Canyon Stakeholder Contact List
ridemule@scinternet.net
jbrawer@wildearthguardians.org
dlevine@wildearthguardians.org
ckrupp@wildearthguardians.org
utah@tnc.org
utah.chapter@sierraclub.org
ashley.soltysiak@sierraclub.org
info@conservationalliance.com
jeaton@weber.edu
pollocknick1980@gmail.com
lauren@somers-jaramillo.com
leah@somers-jaramillo.com
rshipp@le.utah.gov
plyman@le.utah.gov
leland.pollock@garfield.utah.gov
jerry.taylor@garfield.utah.gov
david.tebbs@garfield.utah.gov
laura romin@fws.gov
keithday@utah.gov
frey@suu.edu
petersenmm@comcast.net
rrodriguez01@fs.fed.us
ttoombs@environmentaldefense.org
ron_bolander@ut.blm.gov
casey.burns@ut.usda.gov
terry.messmer@usu.edu
becky_bonebrake@blm.gov
teresagriffin@utah.gov
lchurch@ut.blm.gov
jschoppe@fs.fed.us
chris colton@blm.gov
jancanderson@gmail.com
christopherkeleher@utah.gov
hildebrand@suu.edu
elise.boeke@ut.usda.gov
blainecox@utah.gov
james priest@blm.gov
adamkavalunas@utah.gov
elissablack@suu.edu
updhceprogram@hotmail.com
smswaner7@yahoo.com
clint_wirick@fws.gov
sandyn@rockin.tv
tjones@wildearthguardians.org
con@conslobodchikoff.com
nrosmarino@wildearthguardians.org
kate_novak@fws.gov
blainea@rubysinn.com
bvibryce@yahoo.com
horses@color-country.net
kmickson@kanab.net
lance@rubysinn.com

shaine@rubysinn.com
brycetp@color-country.net
bvkoa@color-country.net
5newsdesk@kvvu.com
assignment.desk@ksl.com
bsmith07@fs.fed.us
gaylep@scintemet.net
lesap@scinternet.net
paulah@scinternet.net
shawnc@scinternet.net
david_mecham@blm.gov
frank_hayde@nps.gov
info@randomactsofnature.com
karen_breslin@nps.gov
newsdesk@klastv.com
nperkins@infowest.com
melissa@thespectrum.com
rick_frost@nps.gov
snapshot@scinternet.net
sunews@kanab.net
travgar@color-country.net
robert_mitsuyasu@blm.gov
jholland.sb12@gmail.com
dandsmosier@color-country.net
gcclerk@mountainwest.net
mikenelson@utah.gov
skunzler@utah.gov
ckcall@fs.fed.us
ckcall@fs.fed.us kflannigan@fs.fed.us
kflannigan@fs.fed.us
kflannigan@fs.fed.us mary_dewitz@blm.gov
kflannigan@fs.fed.us mary_dewitz@blm.gov nglidden@fs.fed.us
kflannigan@fs.fed.us mary_dewitz@blm.gov nglidden@fs.fed.us smith_a@suu.edu
kflannigan@fs.fed.us mary_dewitz@blm.gov nglidden@fs.fed.us smith_a@suu.edu news@stgnews.com desk@ktnv.com
kflannigan@fs.fed.us mary_dewitz@blm.gov nglidden@fs.fed.us smith_a@suu.edu news@stgnews.com desk@ktnv.com bmaffly@sltrib.com
kflannigan@fs.fed.us mary_dewitz@blm.gov nglidden@fs.fed.us smith_a@suu.edu news@stgnews.com desk@ktnv.com bmaffly@sltrib.com fosters@color-country.net
kflannigan@fs.fed.us mary_dewitz@blm.gov nglidden@fs.fed.us smith_a@suu.edu news@stgnews.com desk@ktnv.com bmaffly@sltrib.com fosters@color-country.net bcresort@yahoo.com
kflannigan@fs.fed.us mary_dewitz@blm.gov nglidden@fs.fed.us smith_a@suu.edu news@stgnews.com desk@ktnv.com bmaffly@sltrib.com fosters@color-country.net bcresort@yahoo.com bcpines@color-country.net
kflannigan@fs.fed.us mary_dewitz@blm.gov nglidden@fs.fed.us smith_a@suu.edu news@stgnews.com desk@ktnv.com bmaffly@sltrib.com fosters@color-country.net bcresort@yahoo.com bcpines@color-country.net jean@rubysinn.com
kflannigan@fs.fed.us mary_dewitz@blm.gov nglidden@fs.fed.us smith_a@suu.edu news@stgnews.com desk@ktnv.com bmaffly@sltrib.com fosters@color-country.net bcresort@yahoo.com bcpines@color-country.net jean@rubysinn.com kurt@nationalparkstraveler.org
kflannigan@fs.fed.us mary_dewitz@blm.gov nglidden@fs.fed.us smith_a@suu.edu news@stgnews.com desk@ktnv.com bmaffly@sltrib.com fosters@color-country.net bcresort@yahoo.com bcpines@color-country.net jean@rubysinn.com kurt@nationalparkstraveler.org news@nationalparkstraver.org
kflannigan@fs.fed.us mary_dewitz@blm.gov nglidden@fs.fed.us smith_a@suu.edu news@stgnews.com desk@ktnv.com bmaffly@sltrib.com fosters@color-country.net bcresort@yahoo.com bcpines@color-country.net jean@rubysinn.com kurt@nationalparkstraveler.org news@nationalparkstraver.org m_baud@hotmail.com
kflannigan@fs.fed.us mary_dewitz@blm.gov nglidden@fs.fed.us smith_a@suu.edu news@stgnews.com desk@ktnv.com bmaffly@sltrib.com fosters@color-country.net bcresort@yahoo.com bcpines@color-country.net jean@rubysinn.com kurt@nationalparkstraveler.org news@nationalparkstraver.org m_baud@hotmail.com ames_79@msn.com
kflannigan@fs.fed.us mary_dewitz@blm.gov nglidden@fs.fed.us smith_a@suu.edu news@stgnews.com desk@ktnv.com bmaffly@sltrib.com fosters@color-country.net bcresort@yahoo.com bcpines@color-country.net jean@rubysinn.com kurt@nationalparkstraveler.org news@nationalparkstraver.org m_baud@hotmail.com ames_79@msn.com newsroom@sltrib.com
kflannigan@fs.fed.us mary_dewitz@blm.gov nglidden@fs.fed.us smith_a@suu.edu news@stgnews.com desk@ktnv.com bmaffly@sltrib.com fosters@color-country.net bcresort@yahoo.com bcpines@color-country.net jean@rubysinn.com kurt@nationalparkstraveler.org news@nationalparkstraver.org m_baud@hotmail.com ames_79@msn.com newsroom@sltrib.com news@deseretnews.com
kflannigan@fs.fed.us mary_dewitz@blm.gov nglidden@fs.fed.us smith_a@suu.edu news@stgnews.com desk@ktnv.com bmaffly@sltrib.com fosters@color-country.net bcresort@yahoo.com bcpines@color-country.net jean@rubysinn.com kurt@nationalparkstraveler.org news@nationalparkstraver.org m_baud@hotmail.com ames_79@msn.com newsroom@sltrib.com news@deseretnews.com chris@rubysinn.com
kflannigan@fs.fed.us mary_dewitz@blm.gov nglidden@fs.fed.us smith_a@suu.edu news@stgnews.com desk@ktnv.com bmaffly@sltrib.com fosters@color-country.net bcresort@yahoo.com bcpines@color-country.net jean@rubysinn.com kurt@nationalparkstraveler.org news@nationalparkstraver.org m_baud@hotmail.com ames_79@msn.com newsroom@sltrib.com news@deseretnews.com chris@rubysinn.com lbcagm@brycecanyonforever.com
kflannigan@fs.fed.us mary_dewitz@blm.gov nglidden@fs.fed.us smith_a@suu.edu news@stgnews.com desk@ktnv.com bmaffly@sltrib.com fosters@color-country.net bcresort@yahoo.com bcpines@color-country.net jean@rubysinn.com kurt@nationalparkstraveler.org news@nationalparkstraver.org m_baud@hotmail.com ames_79@msn.com newsroom@sltrib.com news@deseretnews.com chris@rubysinn.com lbcagm@brycecanyonforever.com lbcgm@brycecanyonforever.com
kflannigan@fs.fed.us mary_dewitz@blm.gov nglidden@fs.fed.us smith_a@suu.edu news@stgnews.com desk@ktnv.com bmaffly@sltrib.com fosters@color-country.net bcresort@yahoo.com bcpines@color-country.net jean@rubysinn.com kurt@nationalparkstraveler.org news@nationalparkstraver.org m_baud@hotmail.com ames_79@msn.com newsroom@sltrib.com news@deseretnews.com chris@rubysinn.com lbcagm@brycecanyonforever.com lbcgm@brycecanyonforever.com bcaims@standard.net
kflannigan@fs.fed.us mary_dewitz@blm.gov nglidden@fs.fed.us smith_a@suu.edu news@stgnews.com desk@ktnv.com bmaffly@sltrib.com fosters@color-country.net bcresort@yahoo.com bcpines@color-country.net jean@rubysinn.com kurt@nationalparkstraveler.org news@nationalparkstraver.org m_baud@hotmail.com ames_79@msn.com newsroom@sltrib.com news@deseretnews.com chris@rubysinn.com lbcagm@brycecanyonforever.com lbcgm@brycecanyonforever.com bcaims@standard.net gld36@yahoo.com
kflannigan@fs.fed.us mary_dewitz@blm.gov nglidden@fs.fed.us smith_a@suu.edu news@stgnews.com desk@ktnv.com bmaffly@sltrib.com fosters@color-country.net bcresort@yahoo.com bcpines@color-country.net jean@rubysinn.com kurt@nationalparkstraveler.org news@nationalparkstraveler.org m_baud@hotmail.com ames_79@msn.com newsgon@sltrib.com news@deseretnews.com chris@rubysinn.com lbcagm@brycecanyonforever.com bcaims@standard.net gldl36@yahoo.com leland.pollock@hotmail.com
kflannigan@fs.fed.us mary_dewitz@blm.gov nglidden@fs.fed.us smith_a@suu.edu news@stgnews.com desk@ktnv.com bmaffly@sltrib.com fosters@color-country.net bcresort@yahoo.com bcpines@color-country.net jean@rubysinn.com kurt@nationalparkstraveler.org news@nationalparkstraveler.org m_baud@hotmail.com ames_79@msn.com newsroom@sltrib.com news@deseretnews.com chris@rubysinn.com lbcagm@brycecanyonforever.com bcaims@standard.net gldl36@yahoo.com leland.pollock@hotmail.com dmartineau@utahpaiutes.org
kflannigan@fs.fed.us mary_dewitz@blm.gov nglidden@fs.fed.us smith_a@suu.edu news@stgnews.com desk@ktnv.com bmaffly@sltrib.com fosters@color-country.net bcresort@yahoo.com bcpines@color-country.net jean@rubysinn.com kurt@nationalparkstraveler.org news@nationalparkstraveler.org m_baud@hotmail.com ames_79@msn.com newsgon@sltrib.com news@deseretnews.com chris@rubysinn.com lbcagm@brycecanyonforever.com bcaims@standard.net gldl36@yahoo.com leland.pollock@hotmail.com

falynowens@brycecanyoncountry.com
david@rubysinn.com
_superintendent@nps.gov
grca_superintendent@nps.gov
tica_superintendent@nps.gov
nabr_superintendent@nps.gov
nabr_interpretation@nps.gov
glca_interpretation@nps.gov
lame_interpretation@nps.gov
lame_superintendent@nps.gov
dino_superintendent@nps.gov
brca_all_employees@nps.gov
shannan_marcak@nps.gov
sharon_ringsven@nps.gov
marc_neidig@nps.gov
reapered@richfieldreaper.com
cherylchurch@gmail.com
jtaylor@jtsteel.com
desertglassrecycling@gmail.com
stay@southwesternretreat.com
manager@bluespringslodge.com
tracy@tracyarmstrong.com
cbulletts@kaibabpaiute-nsn.gov
clarkescountrymarket@gmail.com
jbeal@blm.gov
fjolley@ksl.com
snapshot@live.com
carmine@suu.edu
pegmcentee@sltrib.com
paula_ogden-muse@nps.gov
tbprettyman@gmail.com
clive@upharts.org
jjbluis@yahoo.com
brian.cambria@redcyntransit.com
klundberg@ironcounty.net
cmacnulty@npca.org
maildropmw@gmail.com
colorcountrydispatch@gmail.com
mabele@npca.org
bmccombs@ap.org
imrnews@nps.gov
tlees@thespectrum.com
news@kcsg.com
kurt@nationalparkstraveler.com
brettp@sltrib.com
newstips@desnews.com
lwhitehurst@ap.org
bryceshuttle@aol.com
larry_glickman@blm.gov
larryd@scinternet.net
shane@rubysinn.com
gaylep@scinternet.ent
stonecanyone@sciternet.net
tropic@color-country.net

arch_superintendent@nps.gov
kevin@utah.gov
ghostlightmater@yahoo.com
tturner@civilscience.com
blast@le.utah.gov
rlanderson@utah.gov
holland.sb12@gmail.com
lisa@harmonypublicinvolvement.com
tricia.larue@swca.com
nkisen@utah.gov
gina_pearson@nps.gov
alma@ironcounty.net
dmbrinkerhoff@ironcounty.net
mbleak@ironcounty.net
hatchut@scinternet.net
tclark@kanab.utah.gov
issues@suwa.org
walonb@socen.com
drhookut@yahoo.com
wisemanbrook@gmail.com
lisahotandspicey@yahoo.com
shiloh.bcc@gmail.com
mikestevens1004@gmail.com
gary@rubysinn.com
bryceaccc@gmail.com
cherrie.tebbs@gmail.com
sydsyrett@gmail.com
deannarubysinn@gmail.com
henrievilletown@scinternet.net
info@brycecanyoncountry.com
kevin@atozion.com
nathanschwebach@utah.gov
jonathannez@navajo-nsn.gov
cyellowhair_sjspt.president@outlook.com
hcuthair@utemountain.org
osegundo@kaibabpaiute-nsn.gov
hopicouncil@hopi.nsn.us
rexann.hughte@ashiwi.org
dparry@arrowpoint.us
candaceb@svgoshutes.com
csage@southemute.gov
chair.mbop@moapabandofpaiutes.org
shaunc@utetribe.com
contact@lvpaiute.com
eatcitty@utemountain.org
chairman@cit-nsn.gov
tamiborchardt@gmail.com
patrick.charles@ihs.gov
pootcheev@gmail.com
jeanine.borchardt@gmail.com
corrina_bow@yahoo.com
imao@koosharempaiutes.org
rupertsteele@yahoo.com

SR-12 Area Businesses Canvassed
Bryce City
Bryce Canyon Resort
Cowboy Ranch House
Subway
Bryce Canyon City Office
Best Western Plus Ruby's Inn
Bryce View Lodge
Canyon Diner
Ruby's Inn Cowboy's Buffet
Cryce Canyon Rock Shop
Sinclair
Ebenezer's Barn and Grill
Ruby's Inn RV Park
Cannonville
Cannonville KOA
Grand Staircase Inn
Bryce Canyon Villas
Cannonville Visitor Center
The Evergreen
<u>Hatch</u>
The Lookout
Bear in the Bed and Breakfast
Sevier River Retreat
Bryce Zion Inn
Outlaw Saloon
Sevier Coffee
Mountain Ridge Cabins
Hatch Station
Hoodoo Hideout Café
<u>Henrievile</u>
Sunrise Hollow
Henrieville Post Office
<u>Panguitch</u>
Best Host Inn
Marianna Inn
Silver Eagle
Subway
Flying M
Color Country
Bryce Way
Adobe Sands
Bryce Canyon Lodge
Phillips 66
Henry's Hideout
Peggy Egan
Grandma's Cottage
Blue Pine

Kenny Ray's
Panguitch Inn
Tandoori Taqueria
Cowboy's Smokehouse Café
Days Inn
Panguitch City Office
Panguitch Rally Stop
Purple Sage Motel
The Panguitch House
C-Stop Pizza
<u>Tropic</u>
Bryce Vista Vacation Apartments
Bryce Point
Buffalo Sage and Breakfast
Bryce Country Cabins
Americas Best Value Inn
Clarks Country Market
Bryce Canyon Log Cabins
Bryce Way Retreat
Bryce Canyon Inn
Tropic City Office
Bryce Zion Trail Rides
Canyon Trail Rides
Bybee's Stepping Stone Inn and Gallery
Bryce Canyon Vivery B&B
Bryce Trails B&B
Stone Hearth Grille
Bulberry Inn B&B



State Route 12

BRYCE CANYON

Environmental Assessment A UDOT & BRYCE CANYON NATIONAL PARK STUDY

The National Park Service (NPS) and Utah Department of Transportation (UDOT) are partnering to improve safety and mobility on State Route 12 in Bryce Canyon National Park (BRCA) between mileposts 14.42-18.16. UDOT and NPS are performing an Environmental Assessment (EA) to evaluate the social, economic, and environmental impacts of the proposed improvements to SR-12:

- extend the existing passing lane approximately one mile east
- restore the previously lost travel lane and shoulder
- widen road shoulders along SR-12
- update the legal description and map of the highway alignment

The Environmental Assessment is now available for public review and comment at www.udot.utah.gov/go/SR12BryceCanyon. Paper copies of the document are also available at the following UDOT offices:

UDOT \Central Complex 4501 Constitution Blvd Taylorsville, UT 84129 UDOT Region 4 210 W 800 S Richfield, UT 84701



JOIN NPS and **UDOT** to learn more at a public hearing in open house format.

June 18, 2019 5:00-7:00 p.m. Tropic Heritage Center 20 N Main Street Tropic, UT

The official public comment period will be open from May 28 to June 27, 2019.

CONTACT INFO:

SR12BryceCanyon@utah.gov 888-556-0232 udot.utah.gov/go/sr12Bryce

The open house will be accessible according to the requirements of the Americans with Disabilities Act (ADA). If you have any special language, audio or visual needs please contact the project at least 72 hours prior to the meeting so that accommodations can be provided.





Hotline: 888-556-0232 Email: SR12BryceCanyon@utah.gov



PROJECT NEED:

State Route 12 is a critical transportation corridor between the towns of Tropic and Bryce, as well as for Bryce Canyon National Park. It is also a critical emergency access and popular route for tourists visiting Bryce Canyon National Park and other nearby recreation areas. This area is prone to landslides, and the proposed improvements would not only restore a portion of the roadway lost during a slide in 2017, but it would also make long-term improvements to prevent future slides.

BENEFITS:

The proposed improvements will

- ✓ preserve infrastructure by providing a long-term solution to stabilize the slope
- ✓ improve mobility by rebuilding portions of the lost travel lane and adding a new passing lane in this area
- ✓ improve safety by re-stabilizing the slide area and widening shoulders

SCHEDULE:

Construction activities could begin in early 2020, with the majority of work anticipated in Summer 2020.

NO BUILD:

If the improvements are not implemented, the existing SR-12 has the potential to deteriorate further, posing a risk to public safety and limiting access to the town of Tropic. Additionally, increased traffic demand from recreational tourism, area growth, and climbing visitation rates at Bryce Canyon National Park will increase congestion on SR-12, resulting in decreased capacity, mobility, and operational efficiency.

CONTACT INFO:

SR12BryceCanyon@utah.gov 888-556-0232 udot.utah.gov/go/SR12BryceCanyon





APPENDIX C - MAILER







State Route 12

BRYCE CANYON

Environmental Assessment A UDOT & BRYCE CANYON NATIONAL PARK STUDY





Hotline: 888-556-0232 Email: SR12BryceCanyon@utah.gov

The National Park Service (NPS) and the Utah Department of Transportation (UDOT) are partnering to make improvements to the section of Utah State Route 12 (SR-12) that passes through the Bryce Canyon National Park (MP 14.42-18.16). The two-lane SR-12, a Scenic Byway, is a critical emergency access and popular route for tourists visiting Bryce Canyon National Park and other nearby recreation areas. NPS and UDOT have initiated an Environmental Assessment to evaluate potential improvements to address landslides, add a passing lane and widen shoulders. The project also proposes to update the legal description, map and right-of-way documents in the project area.

The Environmental Assessment is now available on the project website www.udot.utah.gov/go/SR12BryceCanyon for public review and comment.

The official public comment period will be open from May 28 to June 27, 2019.

CONTACT INFO:

SR12BryceCanyon@utah.gov 888-556-0232

The open house will be accessible according to the requirements of the Americans with Disabilities Act (ADA). If you have any special language, audio or visual needs please contact the project at least 72 hours prior to the meeting so that accommodations can be provided.

State Route 12

Environmental Assessment A UDOT & BRYCE CANYON NATIONAL PARK STUDY

JOIN NPS and **UDOT** to learn more at a public hearing in open house format.

June 18, 2019 5:00-7:00 p.m. Tropic Heritage Center 20 N Main Street Tropic, UT

APPENDIX D - MAILER DISTRIBUTION AREA











State Route 12 BRYCE CANYON

Environmental Assessment

A UDOT & BRYCE CANYON NATIONAL PARK STUDY

The National Park Service (NPS) and Utah Department of Transportation (UDOT) are partnering to improve safety and mobility on State Route 12 in Bryce Canyon National Park (BRCA) between mileposts 14.42 - 18.16. UDOT and BRCA initiated the study to address a troublesome landslide area on SR-12 between mileposts 14 and 15.

Since 2015, UDOT Region 4 has performed multiple repairs and preventative activities. In February 2017 a deep-seated landslide occurred creating a large scar nearly 1,000 feet down the slope and losing a 200-foot-long section of the

eastbound travel lane. Emergency repairs were made and UDOT and BRCA began coordinating to make permanent repairs.

UDOT and NPS have performed an Environmental Assessment (EA) to evaluate the social, economic, and environmental impacts of the proposed improvements to SR-12.

- extend the existing passing lane approximately one mile east
- restore the previously lost travel lane and shoulder
- widen road shoulders along SR-12
- update the legal description and map of the highway alignment

The EA is available online at www.udot.utah.gov/go/SR12BryceCanyon for public review and comment.

Paper copies of the document are also available at the following UDOT offices:

UDOT Central Complex 4501 Constitution Blvd Taylorsville, UT 84129 UDOT Region 4 210 W 800 S Richfield, UT 84701

A Public Hearing in open house format will be held from 5:00 -7:00 p.m., June 18, 2019 at the Tropic Heritage Center, 20 North Main Street in Tropic, Utah.

STAY INFORMED

Sign up for project emails to stay up to date by contacting the project team via one of the methods below.

Hotline: 888-556-0232 Email: SR12BryceCanyon@Utah.Gov



State Route 12 BRYCE CANYON

Environmental Assessment
A UDOT & BRYCE CANYON NATIONAL PARK STUDY

The National Park Service (NPS) and Utah Department of Transportation (UDOT) are partnering to improve safety and mobility on State Route 12 in Bryce Canyon National Park (BRCA) between mileposts 14.42 - 18.16. UDOT and BRCA initiated the study to address a troublesome landslide area on SR-12 between mileposts 14 and 15.

Since 2015, UDOT Region 4 has performed multiple repairs and preventative activities. In February 2017 a deep-seated landslide occurred creating a large scar nearly 1,000 feet down the slope and losing a 200-foot-long section of the

eastbound travel lane. Emergency repairs were made and UDOT and BRCA began coordinating to make permanent repairs.

UDOT and NPS have performed an Environmental Assessment (EA) to evaluate the social, economic, and environmental impacts of the proposed improvements to SR-12.

- extend the existing passing lane approximately one mile east
- restore the previously lost travel lane and shoulder
- widen road shoulders along SR-12
- update the legal description and map of the highway alignment

The EA is available online at www.udot.utah.gov/go/SR12BryceCanyon for public review and comment.

Paper copies of the document are also available at the following UDOT offices:

UDOT Central Complex 4501 Constitution Blvd Taylorsville, UT 84129 UDOT Region 4 210 W 800 S Richfield, UT 84701

A Public Hearing in open house format will be held from 5:00 -7:00 p.m., June 18, 2019 at the Tropic Heritage Center, 20 North Main Street in Tropic, Utah.

STAY INFORMED

Sign up for project emails to stay up to date by contacting the project team via one of the methods below.

Hotline: 888-556-0232 Email: SR12BryceCanyon@Utah.Gov



State Route 12 BRYCE CANYON

Environmental Assessment
A UDOT & BRYCE CANYON NATIONAL PARK STUDY

We hope to see you tonight, June 18, at the Tropic Heritage Center, 20 North Main Street, from 5pm - 7pm for the SR-12 Environmental Assessment Open House

The National Park Service (NPS) and Utah Department of Transportation (UDOT) are partnering to improve safety and mobility on State Route 12 in Bryce Canyon National Park (BRCA) between mileposts 14.42 - 18.16. UDOT and BRCA initiated the study to address a troublesome landslide area on SR-12 between mileposts 14 and 15.

Since 2015, UDOT Region 4 has performed multiple repairs and preventative activities. In February 2017 a deep-seated landslide occurred creating a large scar nearly 1,000 feet down the slope and losing a 200-foot-long section of the eastbound travel lane. Emergency repairs were made and UDOT and BRCA began coordinating to make permanent repairs.

UDOT and NPS have performed an Environmental Assessment (EA) to evaluate the social, economic, and environmental impacts of the proposed improvements to SR-12.

- extend the existing passing lane approximately one mile east
- restore the previously lost travel lane and shoulder
- widen road shoulders along SR-12
- update the legal description and map of the highway alignment

The EA is available online at www.udot.utah.gov/go/SR12BryceCanyon for public review and comment.

Paper copies of the document are also available at the following UDOT offices:

UDOT Central Complex 4501 Constitution Blvd Taylorsville, UT 84129

UDOT Region 4 210 W 800 S Richfield, UT 84701

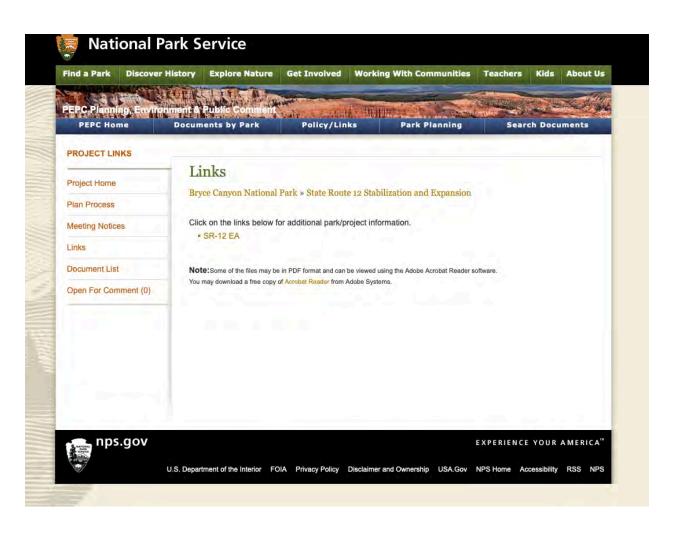
A Public Hearing in open house format will be held from 5:00 -7:00 p.m., June 18, 2019 at the Tropic Heritage Center, 20 North Main Street in Tropic, Utah.

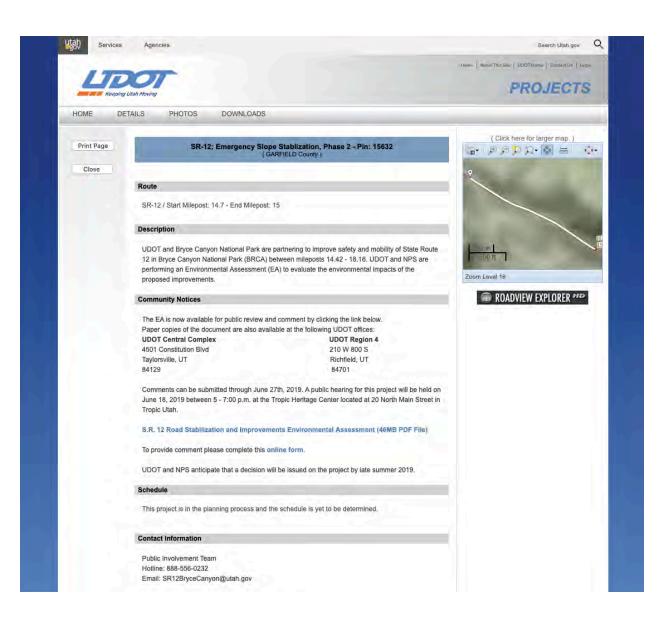
STAY INFORMED

Sign up for project emails to stay up to date by contacting the project team via one of the methods below.

Hotline: 888-556-0232 Email: SR12BryceCanyon@Utah.Gov







State Route 12 BRYCE CANYON

Environmental Assessment A UDOT & BRYCE CANYON NATIONAL PARK STUDY

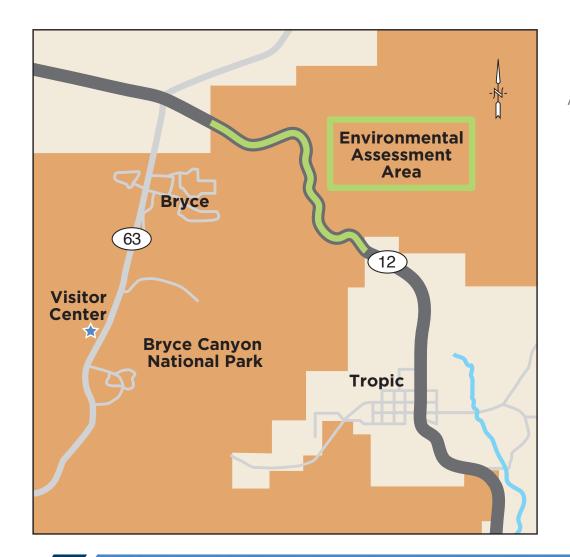
WELCOME

ENVIRONMENTAL ASSESSMENT OPEN HOUSE

JUNE 18, 2019 5:00 – 7:00 p.m.







State Route 12

BRYCE CANYON

Environmental Assessment A UDOT & BRYCE CANYON NATIONAL PARK STUDY

PROJECT NEED

State Route 12 is a critical transportation corridor between the towns of Tropic and Bryce, as well as for Bryce Canyon National Park (BRCA). It is also heavily traveled by tourists visiting Bryce Canyon National Park and other nearby recreation areas. SR-12 has the potential for further deterioration, increasing safety concerns, and more congestion as traffic demands and visitor use rises, resulting in decreases in capacity, mobility, and operational efficiency.



PURPOSE OF THE PROJECT

The purpose of the project is to ensure long-term road stability, preserve infrastructure and improve traffic mobility and safety along the existing SR-12 by providing a transportation corridor that improves access for vehicles, bicyclists and pedestrians.

The purpose is also to formally define the transportation corridor within BRCA for a permanent transportation easement. Under 23 Code of Federal Regulations (CFR) 710,601 and NPS Director's Order #87D (NPS 2000) and Federal Highway Easement Deed process, the project will update the legal description and map of the highway alignment.

State Route 12

BRYCE CANYON

Environmental Assessment A UDOT & BRYCE CANYON NATIONAL PARK STUDY







PROPOSED IMPROVEMENTS

State Route 12 BRYCE CANYON

Environmental Assessment A UDOT & BRYCE CANYON NATIONAL PARK STUDY

- Provide geotechnical stabilization solutions in and around the 2017 landslide area (approx. MP 14.6-14.9) and other areas as necessary.
 - Full-depth pavement reconstruction, add drainage solutions and stability berm/soil nail wall.
- Widen SR-12 to include three 12' travel lanes, including a westbound passing lane and widened shoulders between MPs 14.6 and 15.8.
- Provide 5' bicycle lanes on both sides of SR-12 from MP 14.6 to MP 15.7;
 - eastbound bike lane continuing from MP 15.8 to MP 17.4.
 - westbound bike lane continuing from MP 16.05 to MP 17.4.
- Improve roadside safety with concrete barriers, guardrail, signing striping and other features.



TRAFFIC DATA

State Route 12

Environmental Assessment A UDOT & BRYCE CANYON NATIONAL PARK STUDY

In 2017, more than 2.5 million people visited BRCA (NPS 2019a). In 2018, the traffic count of visitors entering the main entrance ranged from 12,661 in January to 86,940 in July (NPS 2019b). To better evaluate the traffic counts on SR-12, the Average Annual Daily Traffic (AADT) is used. The AADT is the average volume of traffic for the average 1-day (24-hour) period during a data reporting year at a specific location or specified segment of road. The AADT is projected to increase to 4,122 in 2036 (UDOT 2018a). More recent SR-12 traffic counts from 2017 are shown in Table 1-1 below.

Table 1-1. 2017 Traffic Counts on State Route 12 from Mileposts 14.3 to 18.4

SR-12 Milepost	Number of Vehicles in 2017					
	Westbound	Eastbound	Combined			
14.3	1,248	1,552	2,800			
14.8	1,255	1,526	2,781			
15.4	1,244	1,531	2,775			
16.3	1,240	1,538	2,778			
17.5	1,141	1,452	2,593			
18.4	1,113	1,437	2,550			

Source: UDOT (2017b).

Note: Mossy Cave parking area is near MP 17.5.



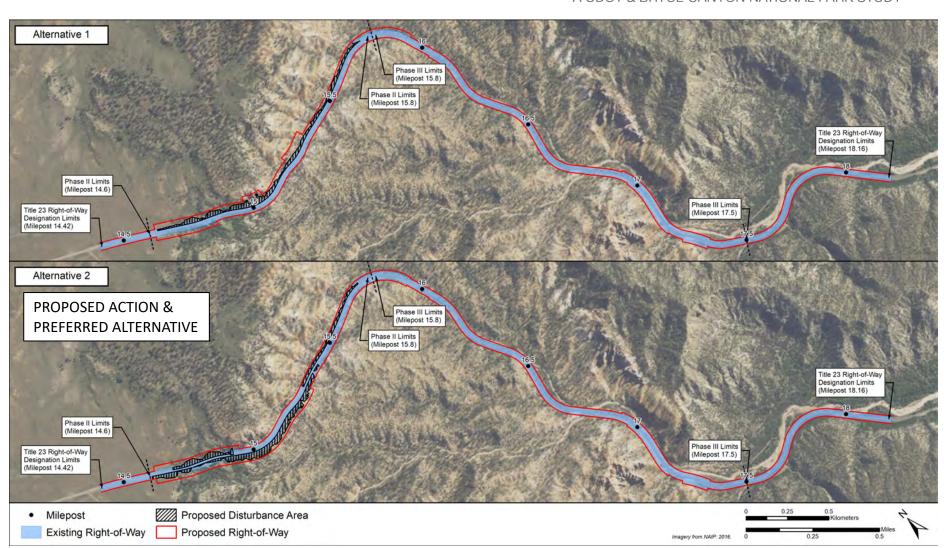


ALTERNATIVES

State Route 12

BRYCE CANYON

Environmental Assessment A UDOT & BRYCE CANYON NATIONAL PARK STUDY



POTENTIAL PROJECT IMPACTS

State Route 12 BRYCE CANYON

Environmental Assessment A UDOT & BRYCE CANYON NATIONAL PARK STUDY

<u>Human Health & Safety:</u> would benefit from the proposed project vehicle mobility improvements by:

- reducing congestion,
- providing additional shoulder room for collision avoidance and mechanical breakdowns,
- and creation of bike lanes which would reduce the potential for collisions with vehicles.

During construction activities, construction signs would be used to notify drivers about work activities and changes in traffic patterns.

<u>Vegetation:</u> Alternative 1 would result in the removal of 15.14 acres of vegetation and Alternative 2 would result in the removal of 16.9 acres of vegetation. The permanent loss of vegetation would be a relatively small area comprising vegetation types that are abundant in the park.





POTENTIAL PROJECT IMPACTS

State Route 12 BRYCE CANYON

Environmental Assessment
A UDOT & BRYCE CANYON NATIONAL PARK STUDY

Visual/Scenic Resources:

Under Alternative 1 scenic views would remain unchanged with the exception of the loss of rock formations at MP 15.2; however, these would not include special geologic formations such as hoodoos.

Alternative 2 would not result in the loss of rock formations. This alternative would result in larger fill slopes at MPs 14.9 to 15.4. The impacts would be contained within the road corridor and would not affect key visual features, including those that were critical to the establishment of the park.

Aquatic Resources:

Based on preliminary design, Alternative 1 would result in a permanent loss of approximately 0.029 acre (236.52 ft)* of potentially jurisdictional WOUS. Alternative 2 would result in a permanent loss of approximately 0.031 acre (259.11 ft)* of potentially jurisdictional WOUS. Practical avoidance measures could be implemented to further minimize impacts during final design.

*this data was erroneously reported in the EA. This correction will be addressed as part of the errata in the FONSI.



ECOLOGICAL SYSTEM WITHIN THE PROJECT AREA

Classified as "Developed, Open Space," a mosaic of ecological systems adjacent to the project area include:

- Colorado Plateau: Pinyon-Juniper Woodland and Mixed Bedrock Canyon and Tableland
- Intermountain Basins: Big Sagebrush Shrubland and Montane Sagebrush Steppe
- **Southern Rocky Mountain:** Ponderosa Pine Woodland
- Rocky Mountain: Cliff and Canyon and Rocky Mountain Ponderosa Pine Woodland

Planned construction activities will have no long term, adverse impacts on the ecological systems present in the survey area.

State Route 12 BRYCE CANYON

Environmental Assessment A UDOT & BRYCE CANYON NATIONAL PARK STUDY





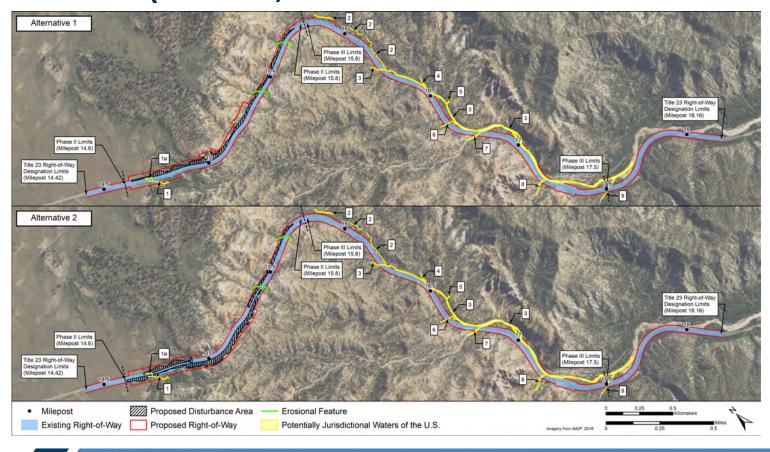


POTENTIALLY JURISDICTIONAL WATERS OF THE UNITED **STATES (WOTUS)**

State Route 12 BRYCE CANYON

Environmental Assessment

A UDOT & BRYCE CANYON NATIONAL PARK STUDY





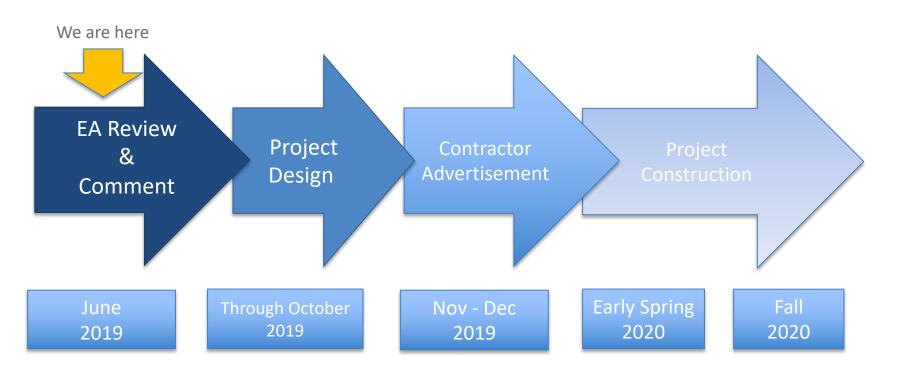


ANTICIPATED PROJECT SCHEDULE

State Route 12

BRYCE CANYON

Environmental Assessment A UDOT & BRYCE CANYON NATIONAL PARK STUDY



* schedule is subject to change





COMMENT PROCESS

State Route 12

BRYCE CANYON

Environmental Assessment A UDOT & BRYCE CANYON NATIONAL PARK STUDY



The Environmental Assessment is open for public comment through June 27, 2019.

The EA is available on the project website now:

www.udot.utah.gov/go/SR12Bryce

Comments can be made online, at the open house or by emailing the project team at the email address below.





CONTACT US

State Route 12 BRYCE CANYON

Environmental Assessment A UDOT & BRYCE CANYON NATIONAL PARK STUDY

This project has a dedicated public involvement team. We are here to help throughout the project and can be reached at the contact information below.

Subscribe to email updates to stay up to date on project progress by providing your email address at the sign-in table or emailing "subscribe" to the email address below.

Updates will also be posted on the project website: www.udot.utah.gov/go/SR12BryceCanyon





4770 S. 5600 W. WEST VALLEY CITY, UTAH 84118 FED.TAX I.D.# 87-0217663 801-204-6910

COUNTY OF ____SALT LAKE

BY LORAINE GUDMUNDSON.

SUBSCRIBED AND SWORN TO BEFORE ME ON THIS

APPENDIX H

Deseret News



The Salt Lake Tribune

CUSTOMER NAME AND ADDRESS SOMERS-JARAMILLO & ASSOCIATES, INC, ACCOUNTS PAYABLE 2257 S 1100 E STE 104 SALT LAKE CITY UT 84106 ACCOUNT NAME SOMERS-JARAMILLO & ASSOCIATES, INC, TELEPHONE ORDER # 8015300933 0001255625 PUBLICATION SCHEDULE START 05/28/2019 END 06/11/2019 CUSTOMER REFERENCE NUMBER SR 12 EA Legal Notice CAPTION PUBLIC NOTICE The National Park Service (NPS) and Utah Desize	9001 / INVOICE / 101255625	DATE 6/11/2019 PUBLIC NOTICE 6/11/2019 PUBLIC NOTICE The National Park Service (NPS) and Utch Department of Transportati (UDOT) a partnering to improve safety and mobility on State Route 12 in Bry Canyon N tional Park (BRCA) between mileposts 14.42-18.16. UDOT and NPS are performing an Environmental Assessment (EA) to aluate the scial, economic, and environmental impacts of the proposed improvems to SR 1.2: extend the existing passing lane approximately one mile east restore the previously lost travel lane and shoulder widen the road shoulders update the legal description and map of the highway alignment The official public comment period will be open from May 28. Ju 27, 2019, public hearing in open house format will be held on June 18, 2019om 5 — 7 p., at the Tropic Heritage Center, 20 North Main Street, Tropic Utah. § EA is available on the project website for public review and comment, Pap copies of the document are also available at the following UDOT offices: UDOT Central Complex 4501 Constitution Blvd 21.0 w 800 S
ACCOUNTS PAYABLE 2257 S 1100 E STE 104 SALT LAKE CITY UT 84106 ACCOUNT NAME SOMERS-JARAMILLO & ASSOCIATES, INC, TELEPHONE ORDER # 8015300933 0001255625 PUBLICATION SCHEDULE START 05/28/2019 END 06/11/2019 CUSTOMER REFERENCE NUMBER SR 12 EA Legal Notice	/ INVOICE / 101255625	PUBLIC NOTICE The National Park Service (NPS) and Utah Department of Transportati (UDOT) a partmenting to improve safety and mobility on State Route 12 in Bry Canyon National Park (BRCA) between mileposts 14.42-18.16. UDOT and NPS are performing an Environmental Assessment (EA) to aluate the scial, economic, and environmental impacts of the proposed improvements to SR 1.2: extend the existing passing lane approximately one mile east environmental has environmental assessment (EA) to aluate the science of the previously lost travel lane and shoulder eviden the road shoulders eviden the road shoulders expenditure the legal description and map of the highway alignment. The official public comment period will be open from May 28- Ju 27, 2019, public hearing in open house format will be held on June 18, 2019om 5 - 7 pu at the Tropic Heritage Center, 20 North Main Street, Tropic Utah. EA is available on the project website for public review and comment, Pap copies of the document are also available at the following UDOT offices:
SALT LAKE CITY UT 84106 ACCOUNT NAME SOMERS-JARAMILLO & ASSOCIATES, INC, TELEPHONE 8015300933 0001255625 PUBLICATION SCHEDULE START 05/28/2019 END 06/11/2019 CUSTOMER REFERENCE NUMBER SR 12 EA Legal Notice		PUBLIC NOTICE The National Park Service (NPS) and Utah Department of Transportati (UDOT) a partnering to improve safety and mobility on State Route 12 in Bry Canyon N floral Park (BRCA) between mileposts 14.42-18.16. LUDOT and NPS are performing an Environmental Assessment (EA) to eluate the solid economic, and environmental impacts of the proposed improvemes to SR 1.2: extend the existing passing (ane approximately one mile east estore the previously lost travel lane and shoulder widen the road shoulders update the legal description and map of the highway alignment The official public comment period will be open from May 28- Je 27, 2019, public hearing in open house format will be held on June 18, 2019om 5 - 7 pu at the Tropic Heritage Center, 20 North Main Street, Tropic Utah. EA is available on the project website for public review and comment. Pap copies of the document are also available at the following UDOT offices:
SOMERS-JARAMILLO & ASSOCIATES, INC, TELEPHONE 8015300933 0001255625 PUBLICATION SCHEDULE START 05/28/2019 END 06/11/2019 CUSTOMER REFERENCE NUMBER SR 12 EA Legal Notice		The National Park Service (NPS) and Utah Department of Transportati (UDOT) a partmering to improve safety and mobility on State Route 12 in Bry Canyon N tional Park (BRCA) between mileposts 14.42-18.16. UDOT and NPS are performing an Environmental Assessment (EA) to sluate the scial, economic, and environmental impacts of the proposed improvems to SR 1.2: extend the existing passing lane approximately one mile east extended in the road shoulder extended the read shoulder extended the legal description and map of the highway alignment. The official public comment period will be open from May 28- Ju 27, 2019, public hearing in open house format will be held on June 18, 2019om 5 - 7 pu at the Tropic Heritage Center, 20 North Main Street, Tropic Utah. EA is available on the project website for public review and comment, Pap copies of the document are also available at the following UDOT offices:
TELEPHONE 8015300933 0001255625 PUBLICATION SCHEDULE START 05/28/2019 END 06/11/2019 CUSTOMER REFERENCE NUMBER SR 12 EA Legal Notice		The National Park Service (NPS) and Utah Department of Transportati (UDOT) a partmering to improve safety and mobility on State Route 12 in Bry Canyon N tional Park (BRCA) between mileposts 14.42-18.16. UDOT and NPS are performing an Environmental Assessment (EA) to sluate the scial, economic, and environmental impacts of the proposed improvems to SR 1.2: extend the existing passing lane approximately one mile east extended in the road shoulder extended the read shoulder extended the legal description and map of the highway alignment. The official public comment period will be open from May 28- Ju 27, 2019, public hearing in open house format will be held on June 18, 2019om 5 - 7 pu at the Tropic Heritage Center, 20 North Main Street, Tropic Utah. EA is available on the project website for public review and comment, Pap copies of the document are also available at the following UDOT offices:
8015300933 0001255625 PUBLICATION SCHEDULE START 05/28/2019 END 06/11/2019 CUSTOMER REFERENCE NUMBER SR 12 EA Legal Notice		The National Park Service (NPS) and Utah Department of Transportati (UDOT) a partmering to improve safety and mobility on State Route 12 in Bry Canyon N tional Park (BRCA) between mileposts 14.42-18.16. UDOT and NPS are performing an Environmental Assessment (EA) to sluate the scial, economic, and environmental impacts of the proposed improvems to SR 1.2: extend the existing passing lane approximately one mile east extended in the road shoulder extended the read shoulder extended the legal description and map of the highway alignment. The official public comment period will be open from May 28- Ju 27, 2019, public hearing in open house format will be held on June 18, 2019om 5 - 7 pu at the Tropic Heritage Center, 20 North Main Street, Tropic Utah. EA is available on the project website for public review and comment, Pap copies of the document are also available at the following UDOT offices:
PUBLICATION SCHEDULE START 05/28/2019 END 06/11/2019 CUSTOMER REFERENCE NUMBER SR 12 EA Legal Notice		The official public comment period will be open from May 28- Ju 27, 2019, public hearing in open house format will be held on June 18, 2019 om 5 - 7 pu at the Tropic Heritage Center, 20 North Main Street, Tropic Utah. § EA is available on the project website for public review and comment. Pap copies of the document are also available at the following UDOT offices:
START 05/28/2019 END 06/11/2019 CUSTOMER REFERENCE NUMBER SR 12 EA Legal Notice		The official public comment period will be open from May 28- Ju 27, 2019, public hearing in open house format will be held on June 18, 2019 om 5 - 7 pu at the Tropic Heritage Center, 20 North Main Street, Tropic Utah. § EA is available on the project website for public review and comment. Pap copies of the document are also available at the following UDOT offices:
CUSTOMER REFERENCE NUMBER SR 12 EA Legal Notice		The official public comment period will be open from May 28- Ju 27, 2019, public hearing in open house format will be held on June 18, 2019 om 5 - 7 pu at the Tropic Heritage Center, 20 North Main Street, Tropic Utah. § EA is available on the project website for public review and comment. Pap copies of the document are also available at the following UDOT offices:
SR 12 EA Legal Notice		
CAPTION		4301 Constitution Bivd 210 W 800 S
		Taylorsville, UT Rich Field, UT 84129
PUBLIC NOTICE The National Park Service (NPS) and Utah D	enartment o	Comments can be submitted via the project website www.gov.uran.gov go/SR12BryceCanyon@utah.gov.ough 11:59 m. on June 27, 2019.
SIZE	oparimone (places contact the project of least 72 hours prior to the meeting and accommo
41 LINES 3 COLUMN(S)		dations can be provided. The environmental review, consultation, and other actions required perfect environmental laws for this project are being or have been UDOT pursuant to 23 USC 327 and a Memorandum of Understanding 17, 2017, and executed by FHWA and UDOT.
TIMES TOTAL COST		
6 418.28		CONTACT INFO: SR12BryceCanyon@utah.gov 888-556-0232 udot.utah.gov/go/SR12BryceCanyon 1255625 PAXU
AFFIDAVIT OF PU	IBI ICATION	
S NEWSPAPER AGENCY COMPANY, LLC dba UTAH MEDIA CONTINUENTISEMENT OF PUBLIC NOTICE The National Park Service (NPROPRIOR SAFETY AND MEDIA GROUP, AGENCY COMPANY, LLC dba UTAH MEDIA GROUP, AGENCY COMPANY, LLC dba UTAH MEDIA GROUP, AGENCY PRINTED IN THE ENGLISH LANGUAGE WITH GENERAL ALT LAKE COUNTY IN THE STATE OF UTAH. NOTICE IS ALSO POSEWSPAPER PUBLICATION DATE AND REMAINS ON UTAHLECTOR OF UTAH CODE 46-2-101; 46-3-104.	GROUP LEG S) and Utah JARAMILLO ENT FOR DE L CIRCULAT GTED ON UT	Department of Transportation (UDOT) are partnering to O & ASSOCIATES, INC, WAS PUBLISHED BY THE ESERET NEWS AND THE SALT LAKE TRIBUNE, DAILY TION IN UTAH, AND PUBLISHED IN SALT LAKE CITY, TAHLEGALS.COM ON THE SAME DAY AS THE FIRST INDEFINITELY. COMPLIES WITH UTAH DIGITAL
UBLISHED ON Start 05/28/2019 End 06/11/2019		Jsud mundson
ATE <u>6/11/2019</u>	SIGNATURE	

JAE LEVI NOTARY PUBLIC -STATE OF UTAH My Comm. Exp 05/29/2022 Commission # 700608

DAY OF JUNE

11TH

IN THE YEAR 2019

NOTARY PUBLIC SIGNATURE

4770 S. 5600 W. WEST VALLEY CITY, UTAH 84118 FED.TAX I.D.# 87-0217663 801-204-6910

Deseret News



The Salt Lake Tribune

CUSTOMER NAME AND ADDRESS	ACCOUN	NT NUMBER
SOMERS-JARAMILLO & ASSOCIATES, INC,		1490401
ACCOUNTS PAYABLE 2257 S 1100 E STE 104		
		DATE
SALT LAKE CITY UT 84106		6/11/2019
ACCOUNT NAME		
SOMERS-JARAMILLO & ASSOCIATES, INC,		PUBLIC NOTICE
TELEPHONE	ORDER# / INVOICE	The National Park Service (NPS) and Utah Department of Transportation (UDX) partmering to improve safety and mobility on State Route 12 in Bryce Cany
8015300933	0001255625 / 101255625	The National Park Service (NPS) and Utah Department of Transportation (UDC) E partmering to improve safety and mobility on State Route 12 in Bryce Cany tional Park (BRCA) between mileposts 14.42-18.16. UDCT and NPS are performing an Environmental Assessment (EA) to evaluate 5-Ocial, economic, and environmental impacts of the proposed improvements to SI extend the existing passing lane approximately one mile east restore the previously lost travel lane and shoulder widen the road shoulders update the legal description and map of the highway alignment
PUBLICATION SCHEDULE		extend the existing passing lane approximately one mile easi restore the previously lost travel lane and shoulder widen the road shoulders update the legal description and map of the highway alignment
START 05/28/2019 END 06/11/2019		
CUSTOMER REFERENCE NUMBER		The official public comment period will be open from May 28- June 27, 2 public hearing in open house format will be held on June 18, 2019 from 5 - at the Tropic Heritage Center, 20 North Main Street, Tropic Utah. The EA is ble on the project website for public review and comment. Paper copies document are also available at the following UDOT offices:
SR 12 EA Legal Notice		UDOT Central Complex UDOT Region 4 4501 Constitution Blvd 210 W 800 S
CAPTION		Taylorsville, UT Richfield, UT 84701
PUBLIC NOTICE The National Park Service (N	DC) and Litab Danastment	Comments can be submitted via the project website www.udot.utalgo/SR12BryceCanyon@utah.gov through 1 m. on June 27, 2019.
SIZE	r 3) and Otan Department (The open house will be accessible according to the requirements of the An with Disabilities Act (ADA). If you have any special language, audio or visual please contact the project at least 72 hours prior to the meeting so that according so that according so the contact the provided.
41 LINES 3 COLUMN(S)	/	dations can be provided. The environmental review, consultation, and other actions required by appropriate anytometrial laws for this project are being or have been carried
TIMES TOTAL COST		dations can be provided. The environmental review, consultation, and other actions required by appreciated environmental laws for this project are being or have been carried UDOT pursuant to 23 USC 327 and a Memorandum of Understanding dated 17, 2017, and executed by FHWA and UDOT.
		CONTACT INFO: SR12BryceCanyon@utafi.gov 888-556-0232 urfat utafi.acv/aa/SR12BryceCanyon
6 418.28		888-350-0234 udot.utch.gov/go/SR12BryceCanyon 1255625
mprove safety and mobility on State Route 12 in B NEWSPAPER AGENCY COMPANY, LLC dba UTAH ME	Park Service (NPS) and Utah FOR SOMERS-JARAMILLO DIA GROUP, AGENT FOR DE E WITH GENERAL CIRCULAT	GAL BOOKER, I CERTIFY THAT THE ATTACHED Department of Transportation (UDOT) are partnering to O & ASSOCIATES, INC, WAS PUBLISHED BY THE ESERET NEWS AND THE SALT LAKE TRIBUNE, DAILY FION IN UTAH, AND PUBLISHED IN SALT LAKE CITY,
SALI LAKE COUNTY IN THE STATE OF UTAH. NOT	ICE IS ALSO POSTED ON UT	TAHLEGALS.COM ON THE SAME DAY AS THE FIRST INDEFINITELY. COMPLIES WITH UTAH DIGITAL
NEWSPAPER PUBLICATION DATE AND REMAINS SIGNATURE ACT UTAH CODE 46-2-101; 46-3-104.	ICE IS ALSO POSTED ON UT	TAHLEGALS.COM ON THE SAME DAY AS THE FIRST INDEFINITELY. COMPLIES WITH UTAH DIGITAL
NEWSPAPER PUBLICATION DATE AND REMAINS SIGNATURE ACT UTAH CODE 46-2-101; 46-3-104.	ICE IS ALSO POSTED ON UT S ON UTAHLEGALS.COM	TAHLEGALS.COM ON THE SAME DAY AS THE FIRST INDEFINITELY. COMPLIES WITH UTAH DIGITAL
SALT LAKE COUNTY IN THE STATE OF UTAH, NOT NEWSPAPER PUBLICATION DATE AND REMAINS SIGNATURE ACT UTAH CODE 46-2-101; 46-3-104. PUBLISHED ON Start 05/28/2019 End 06/2	ICE IS ALSO POSTED ON UT S ON UTAHLEGALS.COM	TAHLEGALS.COM ON THE SAME DAY AS THE FIRST INDEFINITELY. COMPLIES WITH UTAH DIGITAL
PUBLISHED ON Start 05/28/2019 End 06/20/2015	ICE IS ALSO POSTED ON UT S ON UTAHLEGALS.COM	TAHLEGALS.COM ON THE SAME DAY AS THE FIRST INDEFINITELY. COMPLIES WITH UTAH DIGITAL
PUBLISHED ON Start 05/28/2019 End 06/20 PATE 6/11/2019 TATE OF UTAH)	ICE IS ALSO POSTED ON UT S ON UTAHLEGALS.COM 11/2019 SIGNATURE	TAHLEGALS.COM ON THE SAME DAY AS THE FIRST INDEFINITELY. COMPLIES WITH UTAH DIGITAL



NOTARY PUBLIC SIGNATURE

Jac Lei



National Park Service U.S. Department of the Interior

Bryce Canyon National Park P.O. Box 640201 Bryce, Utah 84764 435-834-5322 www.nps.gov/brca

May 28, 2019 For Immediate Release UDOT: Kevin Kitchen (435)-979-4551 NPS: Peter Densmore (435) 834-4744 19-08

Bryce Canyon and UDOT Study to Repair State Route 12 Available for Public Comment



BRYCE, UT – The National Park Service (NPS) and Utah Department of Transportation (UDOT) are partnering to improve safety and mobility on State Route 12 in Bryce Canyon National Park (BRCA) between mileposts 14.42-18.16. An Environmental Assessment (EA) is now available online at www.udot.utah.gov/go/SR12BryceCanyon for public review and comment. Comments can be made from May 28, 2019 through June 27, 2019 on the website or by emailing SR12BryceCanyon@utah.gov.

UDOT and BRCA initiated the study to address a troublesome landslide area on SR-12 at between mileposts 14 and 15. Since 2015, UDOT Region 4 has performed multiple repairs and preventative activities. In February 2017 a deep-seated landslide occurred creating a large scar nearly 1,000 feet down the slope and losing a 200-foot-long section of the eastbound travel lane. Emergency repairs were made and UDOT and BRCA began coordinating to make permanent repairs.

The Environmental Assessment is now available for public review and comment. It evaluated the social, economic and environmental impacts of the following proposed improvements to SR-12:

- Extending the existing passing lane approximately one mile east
- Restoring the previously lost travel lane and shoulder
- Widening road shoulders along SR-12
- Updating the legal description and map of the highway alignment

A Public Hearing in open house format will be held from 5:00 -7:00 p.m., June 18, 2019 at the Tropic Heritage Center, 20 North Main Street in Tropic, Utah. The public can contact the project for more information at 888-556-0232 or SR12BryceCanyon@utah.gov

-NPS-

About the National Park Service: More than 20,000 National Park Service employees care for America's 419 national park units and work with communities across the nation to help preserve local history and create close-to-home recreational opportunities. Visit us at www.nps.gov, on Facebook www.facebook.com/nationalparkservice, Twitter www.twitter.com/natparkservice, and YouTube www.youtube.com/nationalparkservice.

APPENDIX J - OPEN HOUSE SIGN-IN

UTAH DEPARTMENT OF TRANSPORTATION SIGN-IN SHEET

Project Description: SR-12 Bryce Canyon Environmental Assessment

Project Number: F-0012(43)15

Pin: 15632

The Utah Department of Transportation monitors attendance to ensure non-discrimination. We appreciate you providing this information.

· · · · · · · · · · · · · · · · · · ·	portation monitors attendance to en	ī	i i	you providing	g tills illiormation.
Name (Please print or write clearly)	Email address	Address (City, State and Zip)	Phone Number		OPTIONAL
leffrey Eaton	jeaton Gweber.edu	122707A 25	435-679-	Male Female Person with Disability	[] American Indian/Alaskan Native [] Asian/Pacific Islander [] Black [] Hispanic がWhite [] Other
Banistollock	Dr hookutat yahoo.co	70, Box 39 7 Tropic at 84776	435.679 8020	Male [] Female [] Person with Disability	[] American Indian/Alaskan Native [] Asian/Pacific Islander [] Black [] Hispanic White [] Other
WALON BRINKERHOFF	allonbe so cent. com	P.O. BOX 75 TROPICO, UT 84776	435-616- 0606	Male Female [] Person with Disability	[] American Indian/Alaskan Native [] Asian/Pacific Islander [] Black [] Hispanic [] Other
LOWER MECHAN		Tapic 841%	435 679	[] Female [] Person with Disability	[] American Indian/Alaskan Native [] Asian/Pacific Islander [] Black [] Hispanic White [] Other
Andy Mortensen		POBOX 55 Henrieville Ut	435-231 3019	[] Male [] Female [] Person with Disability	[] American Indian/Alaskan Native [] Asian/Pacific Islander [] Black [] Hispanic [] White [] Other
David Telly	david teleso ymest. com	Pober 640032 Bryce, UT 84Hy	435-2211-1172	[] Male [] Female [] Person with Disability	[] American Indian/Alaskan Native [] Asian/Pacific islander [] Black [] Hispanic -[] White [] Other
JOHN HOLLAND	jholland_sblaegman	POBOX 132		Male [] Female [] Person with Disability	[] American Indian/Alaskan Native [] Asian/Pacific Islander [] Black [] Hispanic [] Other
Joe Thompan	joseph. thompson Chofmail. om	Box 60 Cannonville Let 94712	435 691-5559	[] Female [] Person with Disability	[] American Indian/Alaskan Native [] Asian/Pacific Islander [] Black [] Hispanic [] White [] Other
		177		[] Male [] Female [] Person with Disability	[] American Indian/Alaskan Native [] Asian/Pacific Islander [] Black [] Hispanic [] White [] Other

UTAH DEPARTMENT OF TRANSPORTATION SIGN-IN SHEET

Project Description: SR-12 Bryce Canyon Environmental Assessment

Project Number: F-0012(43)15

Pin: 15632

The Utah Department of Transportation monitors attendance to ensure non-discrimination. We appreciate you providing this information.

Name (Please print or write clearly)	Email address	Address (City, State and Zip)	Phone Number		OPTIONAL
Clint Pierson	Clintpic-son-9000 Danalla	po Box 165 Tropic, at	435-679. 8479	Male [] Female [] Person with Disability] American Indian/Alaskan Native] Asian/Pacific Islander] Black [] Hispanic] White [] Other
				[] Female [] American Indian/Alaskan Native] Asian/Pacific Islander] Black [] Hispanic] White [] Other
				[] Female [] American Indian/Alaskan Native] Asian/Pacific Islander] Black [] Hispanic] White [] Other
				[] Female [] American Indian/Alaskan Native] Asian/Pacific Islander] Black [] Hispanic] White [] Other
				[] Female [] American Indian/Alaskan Native] Asian/Pacific Islander] Black [] Hispanic] White [] Other
				[] Female] American Indian/Alaskan Native] Asian/Pacific Islander] Black [] Hispanic] White [] Other
				[] Female] American Indian/Alaskan Native] Asian/Pacific Islander] Black [] Hispanic] White [] Other
				[] Female] American Indian/Alaskan Native] Asian/Pacific Islander] Black [] Hispanic] White [] Other
				[] Female [] American Indian/Alaskan Native] Asian/Pacific Islander] Black [] Hispanic] White [] Other

APPENDIX K: COMMENT RESPONSE MATRIX

Document 7	Title	State Rou	ıte 12, Roa	d Stabilization and Improvements -Garfield	County, Utah -	Environmental Assessment				
Document Date		May 2019	May 2019							
Item	Page	Section	Sent.	Comment	Comment Type	Response				
Paleon- tological Resources	6	1.5	May 29, 2019	There are significant vertebrate fossil localities along the planned construction (which were previously reported to UDOT) are and nothing was included in the mitigation for these localities. There should be some sampling of these sites and monitoring during construction.	Request for additional study/mitigati on	In accordance with the 2010 Memorandum of Understanding (MOU) between the Utah Department of Transportation (UDOT) and the Utah Geological Survey (UGS), paleontological survey or monitoring will be conducted of the Wahweap Formation between milepost 14.8 to 15.5 of SR-12 prior to construction. If it is determined there is potential to impact significant paleontological specimens, UDOT will consult with UGS to seek ways to avoid, minimize, or mitigate the impacts as described in the MOU. This could include mitigation by collection or excavation if determined appropriate. This commitment, as well as a correction to the paleontological resources evaluation in the EA, has been added to project mitigation commitments as documented in the FONSI errata.				
Purpose and Need	3	1.3	June 10, 2019	Seriously, working to improve the safety and add passing lanes??? Do not realize that 90% of the drivers turn off of SR 12 at the junction to Bryce Canyon National Park. Why are you spending your efforts to mitigate supposed problems on the road that gets the least amount of Bryce Canyon traffic. I timed myself yesterday (June 9, 2019) from Mossy Cave to the top, it took 5.5 minutes. How much money are you proposing to spend so that I can reach	Question about project purpose.	The preferred alternative would permanently stabilize the roadway in the vicinity of the landslide and improve mobility and safety along SR-12 within Bryce Canyon National Park (BRCA), reduction of corridor travel time is not part of the project's purpose. Additionally, the project area does not include Red Canyon which is located outside of BRCA.				

Document Title	State Route 12, Road Stabilization and Improvements -Garfield County, Utah – Environmental Assessment
Document Date	May 2019

		, ,				
Item	Page	Section	Sent.	Comment	Comment Type	Response
				the summit a minute earlier? This is a total waste of time and resources, instead put in a passing lane on SR 12 in Red Canyon shortly after the tunnels. That's where its needed and would be an easy fix. I see that you have already started planning, so apparently you are not really interested in hearing from us, i don't for one minute think you actually read or care about my opinion. Another point to finish if you think that speed is a problem, especially around Mossy Cave, just go ahead and put in your "improvements" and you will really see the speeds go up. Give them more room and they will take advantage of it.		
Bike Lanes, Phasing, Mossy Cave	7,12	1.5, 2.1.2.1	June 11, 2019	I think the project is great but it should only be the first phase of the Hwy 12 improvements through the park. Because of the roads very narrow shoulders, bicycles are a major hazard, so the bike lane needs to be extended to the eastern park line. Also, there needs to be work in the Mossy Cave area to accommodate the massive increase in visitors to that area. This needs to include more parking and pullouts.	Request for additional phases.	Bike lanes would be added between MP 14.65 and 17.4 in eastbound and westbound directions under the Preferred Alternative. Extension of bike lanes east of MP 17.4 and additional improvements in the vicinity of Mossy Cave are not part of the proposed action for this project but may be considered in the future. Improvements to the Mossy Cave parking area would be outside of the proposed UDOT ROW.

Document Title	State Route 12, Road Stabilization and Improvements -Garfield County, Utah – Environmental Assessment
Document Date	May 2019

20041110111		IVIGY 2010				
Item	Page	Section	Sent.	Comment	Comment Type	Response
			June 12, 2019	I support this project. Highway 12 is important to ours and the surrounding communities. The fear of this road being closed when it was sloughing off was worrisome to our residents. We rely on this road to get our kids to school and attend church. Many employees from the communities below Bryce work in Bryce Canyon City and in the park. This is the only route we have. Hwy 12 is also one of the main corridors that tourist take to get from Zion National Park to Arches.	Statement of preference.	Thank you for your comment
			June 16, 2019	This is a great project and needs to be done. I'm all for it!	Statement of preference.	Thank you for your comment
Phasing, Mossy Cave	8, 18	1.5, 3.1	June 17, 2019	I would like to see the Highway 12 repair project, through Bryce Canyon, extend to include parking at Mossy Cave pullout. The most dangerous part of the road is at the Mossy Cave trailhead. My children have had near misses at this location many times. Please do the right thing and include an expanded parking lot at Mossy Cave while you are repairing the other section of road.	Request for additional phases.	Additional improvements in the vicinity of Mossy Cave are not part of the proposed action for this project but may be considered in the future, as discussed in Chapter 3 of the EA. Improvements to the Mossy Cave parking area would be located outside of the proposed UDOT ROW.

Document	Title	State Route 12, Road Stabilization and Improvements -Garfield County, Utah – Environmental Assessment						
Document	Date	May 2019						
Item	Page	Section	Sent.	Comment	Comment Type	Response		
Phasing,	8, 18	1.5, 3.1	June 18,	I would love for there to be expanded parking at the Mossy cave pull out!	Request for additional	Additional improvements in the vicinity of Mossy Cave are not part of the proposed		

Item	Page	Section	Sent.	Comment	Comment Type	Response
Phasing, Mossy Cave	8, 18	1.5, 3.1	June 18, 2019	I would love for there to be expanded parking at the Mossy cave pull out! There have been many times where a tourist pulls out in front of me or my family. This needs to be addressed!	Request for additional phases.	Additional improvements in the vicinity of Mossy Cave are not part of the proposed action for this project but may be considered in the future, as discussed in Chapter 3 of the EA. Improvements to the Mossy Cave parking area would be located outside of the proposed UDOT ROW.
Phasing, Mossy Cave	8, 18	1.5, 3.1	June 18, 2019	I am thankful they are going to finally fix the dump but until the park service is willing to put time and money into the mossy cave turn out, it needs to be closed to the public before someone is killed! I have had numerous close calls. Especially no tours buses!	Request for additional phases.	Additional improvements in the vicinity of Mossy Cave are not part of the proposed action for this project but may be considered in the future, as discussed in Chapter 3 of the EA. Improvements to the Mossy Cave parking area would be located outside of the proposed UDOT ROW.
Phasing, Passing Lane, Mossy Cave	3, 8, 18	1.3, 1.5, 3.1	June 18, 2019	A passing lane from the bottom to the top of the dump is needed due to the sheer increase in park visitation traffic. Also, the mosey cave parking area is one of the most dangerous areas on highway 12. It is critical that this area be included in the project. I've seen so many near misses that it's has become the norm to decrease traveling speed to 20 to 25 miles an hour when approaching it. The near misses are not only with vehicles but people walking along side the road to get to vehicles parked outside the parking area along side the road to the south and north. If something is not done here, someone is going to get killed.	Request for additional phases.	Additional improvements in the vicinity of Mossy Cave are not part of the proposed action for this project but may be considered in the future, as discussed in Chapter 3 of the EA. Improvements to the Mossy Cave parking area would be located outside of the proposed UDOT ROW.

Document Title Document Date		State Route 12, Road Stabilization and Improvements -Garfield County, Utah – Environmental Assessment May 2019							
Phasing, Mossy Cave	8, 18	1.5, 3.1	June 19, 2019	Mossy cave has had a huge rise in tourist visitation. It has caused many people parking alongside the road and causing a dangerous situation. Some additional parking needs to be provided to eliminate the possibility of accidents and injuries. The local people have had or seen some very close calls while trying to return home.	Request for additional phases.	Additional improvements in the vicinity of Mossy Cave are not part of the proposed action for this project but may be considere in the future, as discussed in Chapter 3 of the EA. Improvements to the Mossy Cave parking area would be located outside of th proposed UDOT ROW.			
Phasing, Mossy Cave	8, 18	1.5, 3.1	June 19, 2019	Mossy Cave has seen a huge rise in visitors and unless something is done to provide parking there is going to be some people getting hurt. Use some of the near by property to make it easier for visitors to safely visit this unique site.	Request for additional phases.	Additional improvements in the vicinity of Mossy Cave are not part of the proposed action for this project but may be considere in the future, as discussed in Chapter 3 of the EA. Improvements to the Mossy Cave parking area would be located outside of th proposed UDOT ROW.			
Phasing, Mossy Cave	8, 18	1.5, 3.1	June 21, 2019	Expanding and making the mossy cave parking is essential. The risk of having car pedestrian accidents in this area is incredibly high.	Request for additional phases.	Additional improvements in the vicinity of Mossy Cave are not part of the proposed action for this project but may be considere in the future, as discussed in Chapter 3 of the EA. Improvements to the Mossy Cave parking area would be located outside of th proposed UDOT ROW.			
Paleontolo gical Resources	6	1.5	June 18, 2019	So, I was asked to make a manner of record of the knowledge that I have of a dinosaur fossil located below the	Request for additional study/	In accordance with the 2010 Memorandum of Understanding (MOU) between the Utah Department of Transportation (UDOT) and			

Updated 7/12/19 2:31:00 PM 5 of 7

mitigation.

the Utah Geological Survey (UGS), paleonto-

between milepost 14.8 to 15.5 of SR-12 prior

logical survey or monitoring will be

conducted of the Wahweap Formation

highway in the project area. And my

manager for the Department of

commitment to Ryan Anderson, project

Transportation, is I am going to retrieve

Document Title	State Route 12, Road Stabilization and Improvements -Garfield County, Utah – Environmental Assessment
Document Date	May 2019

Document	Document Date		May 2019						
Item	Page	Section	Sent.	Comment	Comment Type	Response			
				a photograph which I will send to him along with GPS coordinates for the location of the fossil. This had been discovered two years ago. As close as we can tell, speaking to a couple of different paleontologists, I think the best advice I got was it was likely an avian dinosaur bone. And it's embedded in a boulder, so it's not to be moved unless it was something of great value to science. Then it certainly could be moved. But the advice is, it was probably an avian bone and not significant because, not part of the skull, not part of a cervical spine. And not significant. Interesting that it's located in the claron formation, the limestone of Bryce		to construction. If it is determined there is potential to impact significant paleontological specimens, UDOT will consult with UGS to seek ways to avoid, minimize, or mitigate the impacts as described in the MOU. This could include mitigation by collection or excavation if determined appropriate. This commitment, as well as a correction to the paleontological resources evaluation in the EA, has been added to project mitigation commitments as documented in the FONSI errata.			
				Canyon, which was deposited between 65 and 40 million years ago because there were no dinosaurs here at that time. But it's pretty clear to me from its location, and just looking at the bones, appears to have been broken off, that it probably relocated itself from uphill above the highway. So, maybe when the highway was under construction the bone fell on the road, and it got pushed off the road. But it likely came out of the layer of cliff forming above the highway in the project area, and then was					

Comment Response Matrix

Document Title Document Date		State Route 12, Road Stabilization and Improvements -Garfield County, Utah – Environmental Assessment				
		May 2019				
Item	Page	Section	Sent.	Comment	Comment Type	Response
				relocated to where I found it two years ago. That's it. There's a bone. It's there. It's a fossil. It belonged to a dinosaur.		
Passing lane, Bike lane, Mossy Cave	7	1.5	June 27, 2019	Yes, we need a third lane for trucks. There are a lot of trucks. Plus the bridge on the curve at Mossy Cave has GOT to be fixed, widened, whatever. What we DON'T need are bicycles on Highway 12. Even when wider shoulders or bicycle paths are provided, they do not use them and they command that you cannot pass another vehicle if they are bicycling along the highway. Not to mention how they ride on the road, no matter the conditions, amount of traffic, they do not care. They do not own the roads. And a bad, bad killing accident is bound to happen. And soon. Plus, ending wider shoulders at the bridge only puts them back on the road, impeding traffic and causing major hazards. Highway 12 is not made for this much traffic, let alone bicycles too. Just get the dump fixed, get a third lane for the big trucks and all the slow traffic, fix the bumpy road, fix the bridge at Mossy Cave, more parking at Mossy Cave, and restrict bicycles on Highway 12. That's it	Statement of Preference, Request for additional phases	The preferred alternative would improve mobility and safety for all modes along SR-12 within Bryce Canyon National Park (BRCA). Additional improvements in the vicinity of Mossy Cave are not part of the proposed action for this project but may be considered in the future, as discussed in Chapter 3 of the EA. Improvements to the Mossy Cave parking area would be located outside of the proposed UDOT ROW.

Updated 7/12/19 2:31:00 PM 7 of 7



Lieutenant Governor

Office of the Governor PUBLIC LANDS POLICY COORDINATING OFFICE

KATHLEEN CLARKE

APPENDIX L - ORIGINAL COMMENTS

June 25, 2019

Sent via electronic mail: nkisen@utah.gov

Naomi Kisen Environmental Program Manager I Utah Department of Transportation 2010 South 2760 West Salt Lake City, Utah, 84104

Subject: State Route 12 Road Stabilization and Improvements EA

RDCC Project No. 69443

Dear Ms. Kisen:

The Public Lands Policy Coordinating Office received the following comments from Utah Geological Survey (UGS) concerning the State Route 12 Road Stabilization and Improvements project located in Garfield County.

Initial paleontological recommendations for this project were submitted in 2017 under U.C.A. 79-3-508 (Paleontological) Compliance as a project that qualifies for treatment under the UDOT/UGS executed Memorandum of Understanding. UGS's analysis indicated the occurrence of significant paleontological resources and a recommendation for mitigation of these resources (see p. 86 of UDOT EA). The purpose of the current EA project is to ensure long-term stabilization near the 2017 landslide area, which has also resulted in ongoing impacts to the paleontological resource. Recommendations of paleontologist Jeffrey G. Eaton, Ph.D. (retired Professor of Geology, Weber State University), were submitted to UDOT in a letter dated May 31, 2019. The office of the State Paleontologist, Utah Geological Survey, concurs with these recommendations and the need to mitigate these critical paleontological resources.

Naomi Kisen Environmental Program Manager I UDOT June 25, 2019 Page 2

Thank you for the opportunity to provide comment on the proposed road stabilization and improvements project. Please direct any written questions regarding this correspondence to the Public Lands Policy Coordinating Office at the address below, or call to discuss any questions or concerns.

Sincerely,

Kathleen Clarke Director

Email address *
Name
Affiliation Retired
Phone Number

Comment

There are significant vertebrate fossil localities along the planned construction (which were previously reported to UDOT) are and nothing was included in the mitigation for these localities. There should be some sampling of these sites and monitoring during construction.

I ubite Comments
Email address*
Name
The state of the s
Affiliation
Business owner
Phone Number

Seriously, working to improve the safety and add passing lanes??? Do not realize that 90% of the drivers turn off of SR 12 at the junction to Bryce Canyon National Park. Why are you spending your efforts to mitigate supposed problems on the road that gets the least amount of Bryce Canyon traffic. Itimed myself yesterday (June 9, 2019) from Mossy Cave to the top, it took 5.5 minutes. How much money are you proposing to spend so that I can reach the summit a minute earlier? This is a total waste of time and resources, instead put in a passing lane on SR 12 in Red Canyon shortly after the tunnels. That's where its needed and would be an easy fix. I see that you have already started planning, so apparently you are not really interested in hearing from us, i don't for one minute think you actually read or care about my opinion. Another point to finish--- if you think that speed is a problem, especially around Mossy Cave, just go ahead and put in your "improvements" and you will really see the speeds go up. Give them more room and they will take advantage of it.

Sincerely,

Cannonville, UT

This form was created inside of State of Utah.

s. damingstander

Email address*	
	ме текступам гені шентийна портом за сансадыя
	*
Name	
rame	
THE STATE OF THE S	man - mod had the second class they make provide structure and
Affiliation	
Resident	2
Phone Number	

I think the project is great but it should only be the first phase of the Hwy 12 improvements through the park.

Because of the roads very narrow shoulders, bicycles are a major hazard, so the bike lane needs to be extended to the eastern park line.

Also, there needs to be work in the Mossy Cave area to accommodate the massive increase in visitors to that area. This needs to include more parking and pullouts.

This form was created inside of State of Utah.

1. - " u de 1 : 2000.

Name

Affiliation

Bryce Canyon City

Phone Number

I support this project. Highway 12 is important to ours and the surrounding communities. The fear of this road being closed when it was sloughing off was worrisome to our residents. We rely on this road to get our kids to school and attend church. Many employees from the communities below Bryce work in Bryce Canyon City and in the park. This is the only rout we have. Hwy 12 is also one of the main corridors that tourist take to get from Zion National Park to Arches.

This form was created inside of State of Utah.

English Ferring

Email address*
Name
Affiliation
Tropic town resident, employed at Ruby's Inn
Phone Number
Comment This is a great project and needs to be done. I'm all for it!

Email address*

Name

Affiliation

Resident Bryce Canyon City

Phone Number

I would like to see the Highway 12 repair project, through Bryce Canyon, extend to include parking at Mossy Cave pullout. The most dangerous part of the road is at the Mossy Cave trailhead. My children have had near misses at this location many times. Please do the right thing and include an expanded parking lot at Mossy Cave while you are repairing the other section of road.

This form was created inside of State of Utah.

County is made

Email address*		
	(A)	
Name		

Affiliation		
Tropic resident		
Phone Number		

Comment

I would love for there to be expanded parking at the Mossy cave pull out! There have been many times where a tourist pulls out in front of me or mny family. This needs to be addressed!

Email address*
Name
so
Affiliation
Phone Number
Comment

I am thankful they are going to finally fix the dump but until the park service is willing to put

time and money into the mossy cave turn out, it needs to be closed to the public before

someone is killed! I have had numerous close calls. Especially no tours buses!

Email address*	
Name	
	PUTTING MASS. SPITIAL OF LIGHT MASS.
Affiliation	
Resident of Tropic	7777
Phone Number	

A passing lane from the bottom to the top of the dump is needed due to the sheer increase in park visitation traffic. Also, the mosey cave parking area is one of the most dangerous areas on highway 12. It is critical that this area be included in the project. I've seen so many near misses that it's has become the norm to decrease traveling speed to 20 to 25 miles an hour when approaching it. The near misses are not only with vehicles but people walking along side the road to get to vehicles parked outside the parking area along side the road to the south and north. If something is not done here, someone is going to get killed.

This form was created inside of State of Utah.

Programme Bridge

Email address*	
Name	N.
Affiliation	
Resident in tropic	
Phone Number	

Comment

Mossy cave has had a huge rise in tourist visitation. It has caused many people parking along side the road and causing a dangerous situation. Some additional parking needs to be provided to eliminate the possibility of accidents and injuries. The local people have had or seen some very close calls while trying to return home.

Email address*
Name
Affiliation
Tropic resident who travels this route every day
Phone Number

Comment

Mossy Cave has seen a huge rise in visitors and unless something is done to provide parking there is going to be some people getting hurt. Use some of the near by property to make it easier for visitors to safely visit this unique site. Art & Vicki Syrett

Email address*
Name
Affiliation
Tropic resident
Phone Number
Comment
Expanding and making the mossy cave parking is essential. The risk of having car pedestrian accidents in this area is incredibly high.

Email address*		
	and the same of th	
Name		
	PACING CARRY SALES ASSESSED	
Affiliation		
Phone Number		

Yes, we need a third lane for trucks. There are a lot of trucks. Plus the bridge on the curve at Mossy Cave has GOT to be fixed, widened, whatever. What we DON'T need are bicycles on Highway 12. Even when wider shoulders or bicycle paths are provided, they do not use them and they command that you cannot pass another vehicle if they are bicycling along the highway. Not to mention how they ride on the road, no matter the conditions, amount of traffic, they do not care. They do not own the roads. And a bad, bad killing accident is bound to happen. And soon. Plus, ending wider shoulders at the bridge only puts them back on the road, impeding traffic and causing major hazards. Highway 12 is not made for this much traffic, let alone bicycles too. Just get the dump fixed, get a third lane for the big trucks and all the slow traffic, fix the bumpy road, fix the bridge at Mossy Cave, more parking at Mossy Cave, and restrict bicycles on Highway 12. That's it.

This form was created inside of State of Utah.

Cambilla Harrist