

ESCALANTE MUNICIPAL AIRPORT (1L7) ESCALANTE, UTAH



EACH UTAH AIRPORT HAS A UNIQUE STORY TO TELL... Escalante Municipal Airport serves pilots and visitors who enjoy exploring the region's parks and recreation areas. The airport is located near Grand Staircase-Escalante National Monument, Cedar Breaks National Monument, Petrified Forest State Park, Kodachrome Basin State Park, and Dixie National Forest.



https://www.udot.utah.gov/connect/business/public-entities/planning/aviation-development-strategy



THE AIRPORT'S ANNUAL BENEFITS ARE SIGNIFICANT



ALL ECONOMIC IMPACTS BY MEASURE AND CATEGORY FOR ESCALANTE MUNICIPAL AIRPORT													
	EMPLOYMENT			PAYROLL			SPENDING			ANNUAL ECONOMIC ACTIVITY			
	DIRECT	INDIRECT/ INDUCED	TOTAL	DIRECT	INDIRECT/ INDUCED	TOTAL	DIRECT	INDIRECT/ INDUCED	TOTAL	DIRECT	INDIRECT/ INDUCED	TOTAL	
Airport Management and Tenants	<1	4	<1	\$10,500	\$16,000	\$26,500	\$29,600	\$36,200	\$65,800	\$40,100	\$52,200	\$92,300	
Capital Investment	1	2	3	\$44,100	\$36,900	\$81,000	\$176,700	\$165,600	\$342,300	\$220,800	\$202,500	\$423,300	
General Aviation Visitor Spending				\$20,600	\$13,700	\$34,300	\$23,700	\$22,400	\$46,100	\$44,300	\$36,100	\$80,400	
Total Impacts	2	3	5	\$75,200	\$66,600	\$141,800	\$230,000	\$224,200	\$454,200	\$305,200	\$290,800	\$596,000	

Note: Impacts reported reflect pre-COVID airport activity



BENEFITS ALSO COME IN THE FORM OF



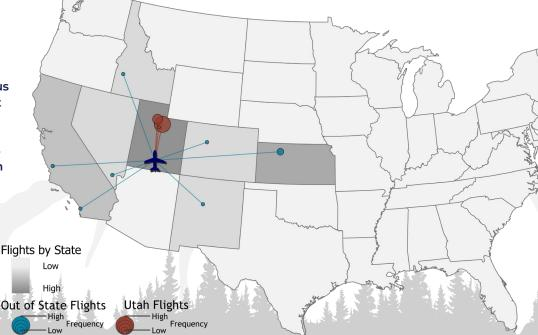
DID YOU KNOW...



1L7'S NATIONAL CONNECTIONS

The airport supports general aviation connectivity to numerous destinations throughout the United States. This FAA flight data map displays a variety of 2018 destinations to and from the airport.

Flights by State Low High





AIRPORT SYSTEM ROLE

This airport plays an important role in the functionality and capacity of the Utah system. The role established is based on measurable factors such as:

- Regional Economic Characteristics: agricultural land, oil/gas fields, mining districts, tourism/recreation, etc.
- Strategic Aviation Niche: air cargo, aerial firefighting, air ambulance. based aircraft
- Modal Connectivity: federal freight networks, critical freight routes, rail yards, etc
- Airport Services: runway length, approach type, weather reporting, fuel service, aircraft storage, etc.



UT-I: COMMERCIAL SERVICE 8 AIRPORTS



UT-II: CORPORATE / TOURISM / FREIGHT 16 AIRPORTS





UT-IV: ESSENTIAL ACCESS 13 AIRPORTS

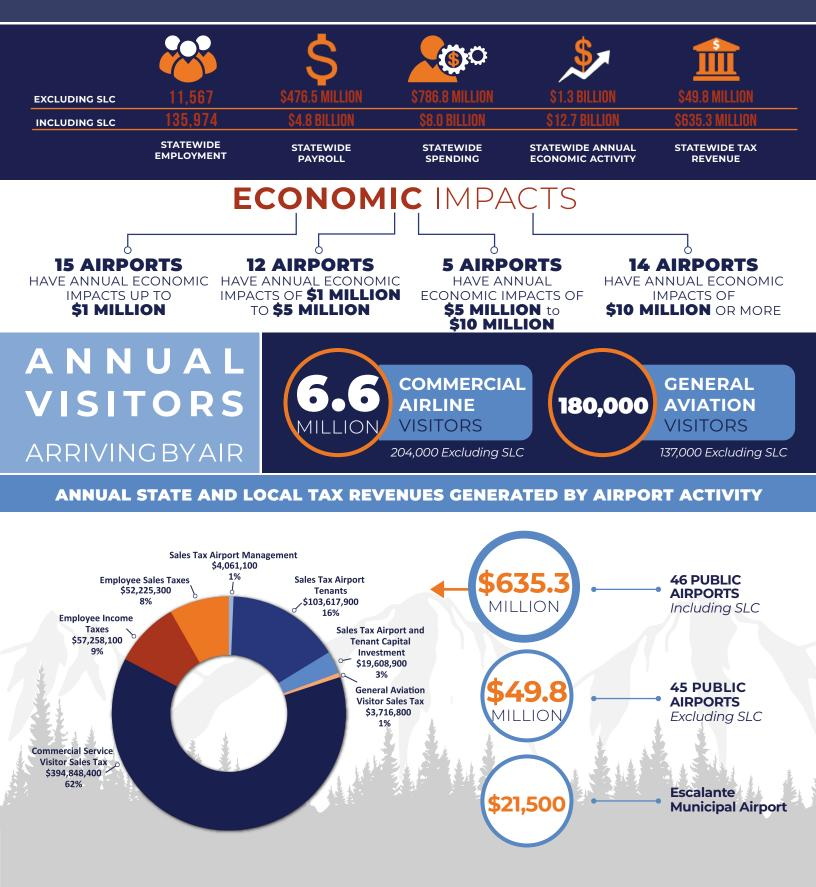
ent

ESCALANTE MUNICIPAL AIRPORT ROLE: UT-IV: ESSENTIAL ACCESS

FACILITY AND SERVICE OBJECTIVE		<u> </u>	Otter Creek Five		
Airside Facilities Airpo Complia	e		State Park Eco Dev	State Park Economic Development	State Park Economic National Park Development Garfield G
Instrument Approach					
Navigational and Visual Aids				Escalante Petrified	
Weather Reporting		Panguitch		Panguitch Forest State Park Escalante	Panguitch
Primary Runway Dimensions			Bryce		
Taxiway Layout				Kodachrome Basin	Divce
Primary Runway Pavement Condition			Bryce Canyon State Park	Bryce Canyon State Park	Bryce Canyon State Park
Primary Runway Strength		Nationa	National Park	National Park	National Park Bullfrog Basir
Airfield Lighting		89	_ {89} -		
Airfield Security and Fencing		Kane	Kane Co.		Grand Staircase Escalante Kane Co. National Monument
Services					Glen C
Fixed Based Operator					Nation Recrea
Fueling Services		Kanab	Kanab	Kanab	
Aircraft Maintenance					
Ground Transportation Other Facilities					
Restrooms					
Hangar/Aircraft Storage			AIRPORT DEVELOPMENT		
Tie-downs		- NEEDS	NEEDS 2020-2030:	NEEDS 2020-2030:	NEEDS 2020-2030:
Terminal and Administration Building				<u> </u>	
Paved Automobile Parking	1				
Other			MILLION*~		Commercial Ski Resorts
Recent Master Plan/Airport Layout Plan				Service Recreat	Service Recreation
Meets Recommendation X Improvement Recommendation Not an Objective	nded			Aviation Culoration	Aviation Education Aviation Landmark Backcountry Municipality *Includes Aristrips Carpital in



TOTAL ANNUAL STATEWIDE ECONOMIC IMPACTS FOR ALL UTAH AIRPORTS

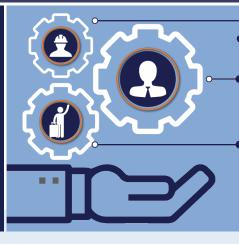




METHODOLOGY FOLLOWS FAA GUIDANCE

HOW DO WE FIND ECONOMIC IMPACTS ON AIRPORTS?

Each airport was investigated to identify potential economic impacts from these activity categories:



AVERAGE ANNUAL CAPITAL INVESTMENT

AIRPORT MANAGEMENT AND BUSINESS TENANTS

GENERAL AVIATION AND COMMERCIAL VISITOR EXPENDITURES

WHAT DO WE MEASURE?

For all categories, these measures were used to identify the airport's annual economic impact:



www.udot.utah.gov/connect/business/public-entities/planning/aviation-development-strategy