

FILLMORE MUNICIPAL AIRPORT (FOM) FILLMORE, UTAH



10-YEAR DEVELOPMENT COST

EACH UTAH AIRPORT HAS A UNIQUE STORY TO TELL...

Fillmore Municipal Airport serves as a gateway to the region's businesses and numerous recreational activities including camping, trout fishing, and all-terrain vehicle adventures. The airport supports Utah's backcountry pilot community with close access to rural airstrips. The airport also serves as a base for agricultural sprayers, which provide critical services to the region's farms.



https://www.udot.utah.gov/connect/business/public-entities/planning/aviation-development-strategy



THE AIRPORT'S ANNUAL BENEFITS ARE SIGNIFICANT



FILLMORE MUNICIPAL AIRPORT												
	EMPLOYMENT			PAYROLL			SPENDING			ANNUAL ECONOMIC		
	DIRECT	INDIRECT/ INDUCED	TOTAL	DIRECT	INDIRECT/ INDUCED	TOTAL	DIRECT	INDIRECT/ INDUCED	TOTAL	DIRECT	INDIRECT/ INDUCED	TOTAL
Airport Management and Tenants	1	1	2	\$11,000	\$16,800	\$27,800	\$75,400	\$114,900	\$190,300	\$86,400	\$131,700	\$218,100
Capital Investment	<1	1	1	\$17,900	\$15,000	\$32,900	\$71,700	\$67,100	\$138,800	\$89,600	\$82,100	\$171,700
General Aviation Visitor Spending	Tu	T		\$18,100	\$12,200	\$30,300	\$20,800	\$19,800	\$40,600	\$38,900	\$32,000	\$70,900
Total Impacts	2	2	4	\$47,000	\$44,000	\$91,000	\$167,900	\$201,800	\$369,700	\$214,900	\$245,800	\$460,700

Note: Impacts reported reflect pre-COVID airport activity



BENEFITS ALSO COME IN THE FORM OF

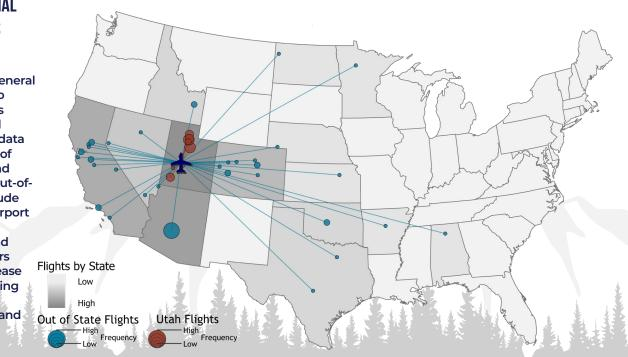


DID YOU KNOW...



FOM'S NATIONAL Connections

The airport supports general aviation connectivity to numerous destinations throughout the United States. This FAA flight data map displays a variety of 2018 destinations to and from the airport. Top out-ofstate destinations include **Phoenix Deer Valley Airport** in Arizona, and various airports in Colorado and California. Top operators include Dynamic Av Lease followed by flight training activity conducted by Utah Valley University and Westminster College.





AIRPORT SYSTEM ROLE

This airport plays an important role in the functionality and capacity of the Utah system. The role established is based on measurable factors such as:

- Regional Economic Characteristics: agricultural land, oil/gas fields, mining districts, tourism/recreation, etc.
- Strategic Aviation Niche: air cargo, aerial firefighting, air ambulance, based aircraft
- Modal Connectivity: federal freight networks, critical freight routes, rail yards, etc
- Airport Services: runway length, approach type, weather reporting, fuel service, aircraft storage, etc.



UT-I: COMMERCIAL SERVICE 8 AIRPORTS



UT-II: CORPORATE / TOURISM / FREIGHT 16 AIRPORTS



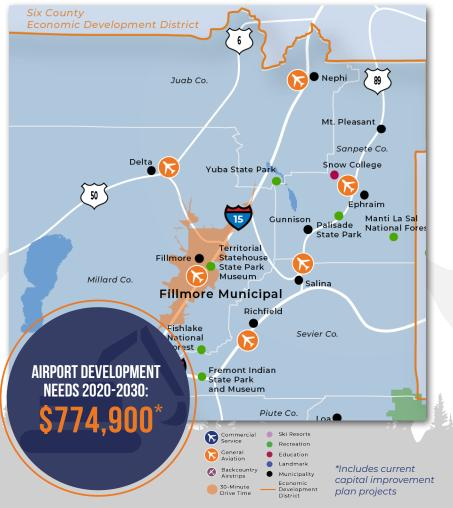
UT-III: RECREATION AND COMMUNITY ACCESS 9 AIRPORTS



UT-IV: ESSENTIAL ACCESS 13 AIRPORTS

FILLMORE MUNICIPAL AIRPORT ROLE: UT-III: RECREATION AND COMMUNITY ACCESS

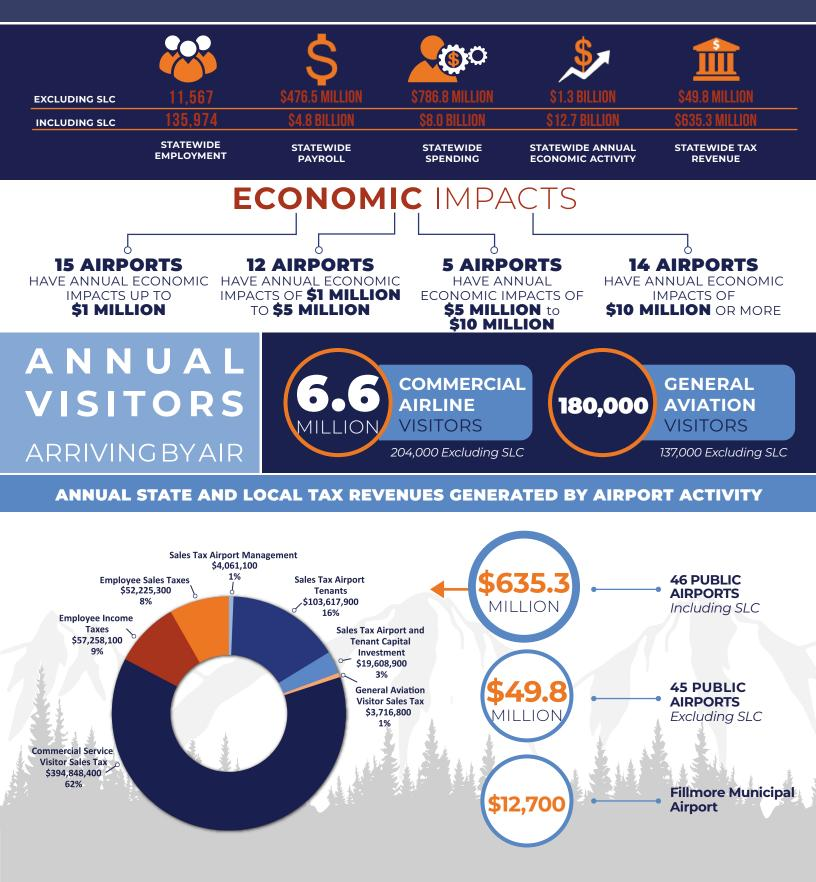
FACILITY AND SERVICE OBJECTIVES					
Airside Facilities	Airport Compliance				
Instrument Approach	\checkmark				
Navigational and Visual Aids	\checkmark				
Weather Reporting	\checkmark				
Primary Runway Dimensions	\checkmark				
Taxiway Layout	\checkmark				
Primary Runway Pavement Condition	\checkmark				
Primary Runway Strength					
Airfield Lighting	X				
Airfield Security and Fencing	\checkmark				
Services					
Fixed Based Operator	\checkmark				
Fueling Services	\checkmark				
Aircraft Maintenance	X				
Ground Transportation	X				
Other Facilities					
Restrooms	\checkmark				
Hangar/Aircraft Storage	\checkmark				
Tie-downs	\checkmark				
Terminal and Administration Building	\checkmark				
Paved Automobile Parking	32				
Other					
Recent Master Plan/Airport Layout Plan	X				



Not an Objective



TOTAL ANNUAL STATEWIDE ECONOMIC IMPACTS FOR ALL UTAH AIRPORTS

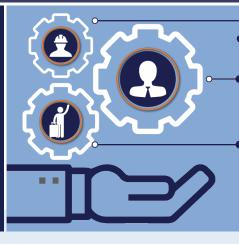




METHODOLOGY FOLLOWS FAA GUIDANCE

HOW DO WE FIND ECONOMIC IMPACTS ON AIRPORTS?

Each airport was investigated to identify potential economic impacts from these activity categories:



AVERAGE ANNUAL CAPITAL INVESTMENT

AIRPORT MANAGEMENT AND BUSINESS TENANTS

GENERAL AVIATION AND COMMERCIAL VISITOR EXPENDITURES

WHAT DO WE MEASURE?

For all categories, these measures were used to identify the airport's annual economic impact:



www.udot.utah.gov/connect/business/public-entities/planning/aviation-development-strategy