


UTAH AVIATION DEVELOPMENT STRATEGY

JUNCTION AIRPORT (U13) JUNCTION, UTAH



EACH UTAH AIRPORT HAS A UNIQUE STORY TO TELL...

Junction Airport offers a 4,505-foot asphalt runway, with tiedowns for visiting aircraft. The airport serves a rural population from the nearby towns of Junction, Kingston, and Circleville as well as recreational visitors to Piute State Park and other nearby forest lands.



https://www.udot.utah.gov/connect/business/public-entities/planning/aviation-development-strategy





THE AIRPORT'S ANNUAL BENEFITS ARE SIGNIFICANT



ALL ECONOMIC IMPACTS BY MEASURE AND CATEGORY FOR JUNCTION AIRPORT													
	EMPLOYMENT			PAYROLL			SPENDING			ANNUAL ECONOMIC ACTIVITY			
	DIRECT	INDIRECT/ INDUCED	TOTAL	DIRECT	INDIRECT/ INDUCED	TOTAL	DIRECT	INDIRECT/ INDUCED	TOTAL	DIRECT	INDIRECT/ INDUCED	TOTAL	
Airport Management and Tenants	<1	<1	<1	\$2,500	\$3,800	\$6,300	\$9,500	\$14,500	\$24,000	\$12,000	\$18,300	\$30,300	
Capital Investment	<1	<1	<1	\$4,300	\$3,600	\$7,900	\$17,100	\$16,100	\$33,200	\$21,400	\$19,700	\$41,100	
General Aviation Visitor Spending	A.		4	\$2,100	\$1,500	\$3,600	\$2,500	\$2,300	\$4,800	\$4,600	\$3,800	\$8,400	
Total Impacts	<1	<1	<1	\$8,900	\$8,900	\$17,800	\$29,100	\$32,900	\$62,000	\$38,000	\$41,800	\$79,800	

Note: Impacts reported reflect pre-COVID airport activity



BENEFITS ALSO COME IN THE FORM OF



DID YOU KNOW...



UTAH AIRPORTS HAVE Connections to more than 1,270 Unique Markets in 50 States and 26 Countries (100 International Markets)

NON-STOP GENERAL AVIATION FLIGHTS FOR ALL UTAH AIRPORTS

This airport is part of a system of Utah airports that support general aviation connectivity to many destinations throughout the United States and beyond. FAA flight data shown on the map displays some of the annual destinations to and from Utah.



AIRPORT SYSTEM ROLE

This airport plays an important role in the functionality and capacity of the Utah system. The role established is based on measurable factors such as:

- Regional Economic Characteristics: agricultural land, oil/gas fields, mining districts, tourism/recreation, etc.
- Strategic Aviation Niche: air cargo, aerial firefighting, air ambulance. based aircraft
- Modal Connectivity: federal freight networks, critical freight routes, rail yards, etc
- Airport Services: runway length, approach type, weather reporting, fuel service, aircraft storage, etc.



UT-I: COMMERCIAL SERVICE **8 AIRPORTS**



UT-II: CORPORATE / TOURISM / FREIGHT 16 AIRPORTS





UT-IV: ESSENTIAL ACCESS 13 AIRPORTS

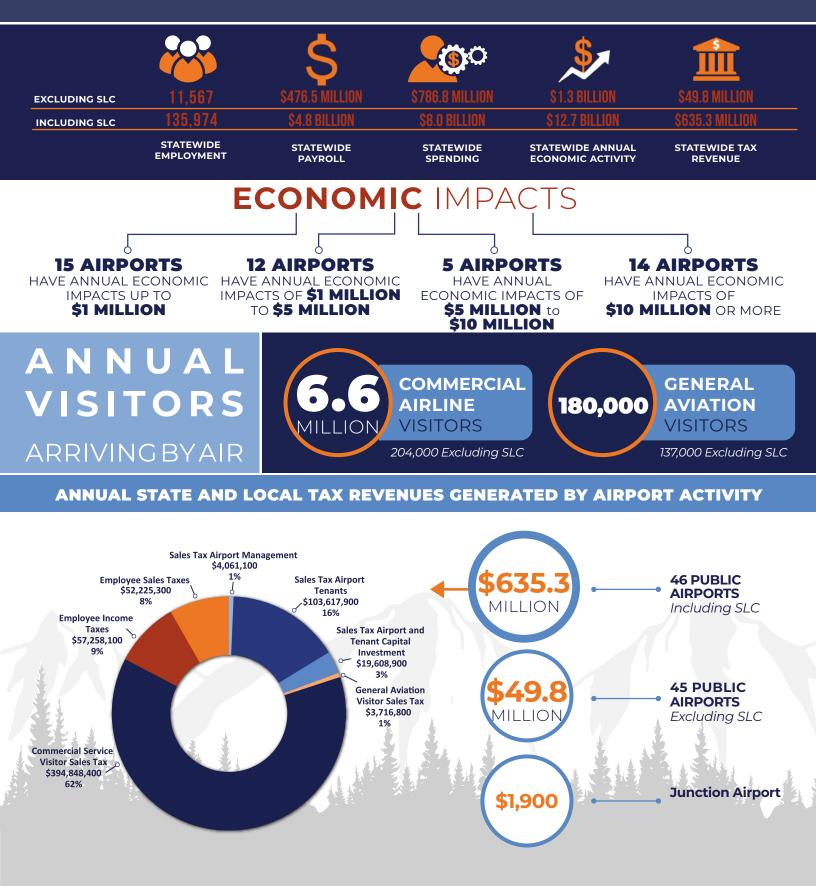
ment

JUNCTION AIRPORT ROLE: **UT-IV: ESSENTIAL ACCESS**

FACILITY AND SERVICE OF	JECTIVES	×	17		Fillmore ●	Territorial Statehouse State Park	R
irside Facilities	Airport Compliance	Ibex Hardpan		Millard Co.		Museum	Sa
nstrument Approach	\checkmark				5	Richfield	
lavigational and Visual Aids			. 		Fishlake		Sev
Veather Reporting					National Forest	🗾 تىر	001
Primary Runway Dimensions	\checkmark				- 70 -F	remont Indian	
axiway Layout		Six County			s s	ate Park d Museum	
Primary Runway Pavement Condition	X	Economic Deve	lopment Distr	rict	-	a Museum	
Primary Runway Strength					۲ ۰ ۰ ۳	Piute	Co.
Airfield Lighting	X	Beaver Co.	Milford 🔵	Beaver	Eagle Point Res	ort Piute State Park	
Airfield Security and Fencing	\checkmark				Junction	· · · · · · · · · · · · · · · · · · ·	
Services						Junction	
ixed Based Operator						Otter Creek	
Fueling Services						State Park	
Aircraft Maintenance	_	/ I.	- Little	e Salt Lake	JY I		
Fround Transportation		Iron	<u>co.</u>		The second se		
Other Facilities						Escala	nte Pe
Restrooms	X				Panguitch	Forest	State
langar/Aircraft Storage	\checkmark	AIRPORT DE	VELOPMENT	Ski Resort			
ie-downs	\checkmark	NEEDS 20	20-2030:		e National Fores	t Bryce	
Terminal and Administration Building	X			ar Breaks onal Monu	ment Bryce G	Kodacl	
Paved Automobile Parking		35	.9		Nationa	nyon	
Other					mercial 🔵 Ski Resor	ts	18
Recent Master Plan/Airport Layout Plan	X				ral 🔴 Educatio		
Meets Recommendation 🛛 🗙 Improvem	ent Recommended			Aviat	country	* *Includes	s curr
Not an Objective				Airsti	nute Economic	capital ir	



TOTAL ANNUAL STATEWIDE ECONOMIC IMPACTS FOR ALL UTAH AIRPORTS

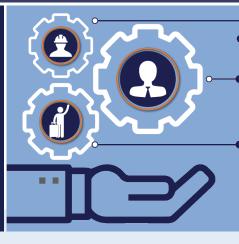




METHODOLOGY FOLLOWS FAA GUIDANCE

HOW DO WE FIND ECONOMIC IMPACTS ON AIRPORTS?

Each airport was investigated to identify potential economic impacts from these activity categories:



AVERAGE ANNUAL CAPITAL INVESTMENT

AIRPORT MANAGEMENT AND BUSINESS TENANTS

GENERAL AVIATION AND COMMERCIAL VISITOR EXPENDITURES

WHAT DO WE MEASURE?

For all categories, these measures were used to identify the airport's annual economic impact:



www.udot.utah.gov/connect/business/public-entities/planning/aviation-development-strategy