

BEAVER MUNICIPAL AIRPORT (U52)

BEAVER, UTAH



10-YEAR DEVELOPMENT COST



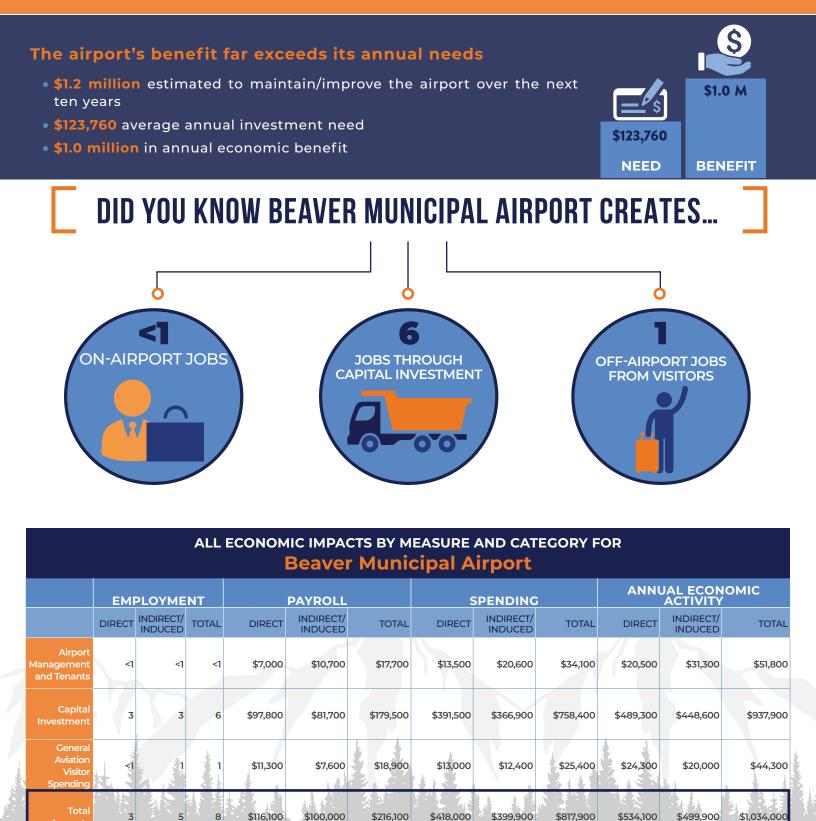
Beaver Municipal Airport serves as a major gateway to the region's incredible outdoor recreation opportunities, including the Tushar Mountain Range and Puffer Lake. Eagle Point, a prominent regional ski resort, draws visitors to the area that arrive via the airport. The airport also supports agricultural and ranching operations by hosting aerial fertilizer and pesticide applicators.



https://www.udot.utah.gov/connect/business/public-entities/planning/aviation-development-strategy



THE AIRPORT'S ANNUAL BENEFITS ARE SIGNIFICANT



Note: Impacts reported reflect pre-COVID airport activity



BENEFITS ALSO COME IN THE FORM OF

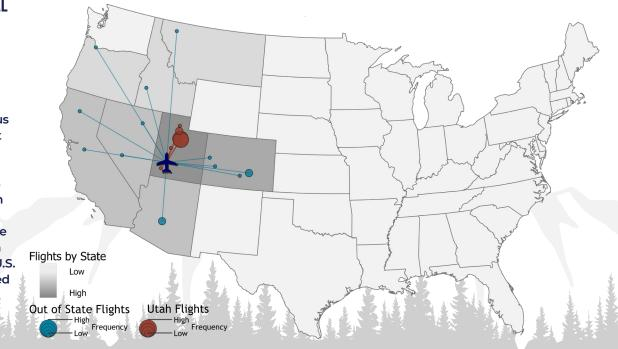


DID YOU KNOW...



U52'S NATIONAL Connections

The airport supports general aviation connectivity to numerous destinations throughout the United States. This FAA flight data map displays a variety of 2018 destinations to and from the airport. The airport supports flights to a wide variety of destinations in the western half of the U.S. Medical flights performed by Intermountain Life Flight aircraft occur monthly at the airport.





AIRPORT SYSTEM ROLE

This airport plays an important role in the functionality and capacity of the Utah system. The role established is based on measurable factors such as:

- Regional Economic Characteristics: agricultural land, oil/gas fields, mining districts, tourism/recreation, etc.
- Strategic Aviation Niche: air cargo, aerial firefighting, air ambulance, based aircraft
- Modal Connectivity: federal freight networks, critical freight routes, rail yards, etc
- Airport Services: runway length, approach type, weather reporting, fuel service, aircraft storage, etc.



UT-I: COMMERCIAL SERVICE 8 AIRPORTS



UT-II: CORPORATE / TOURISM / FREIGHT 16 AIRPORTS



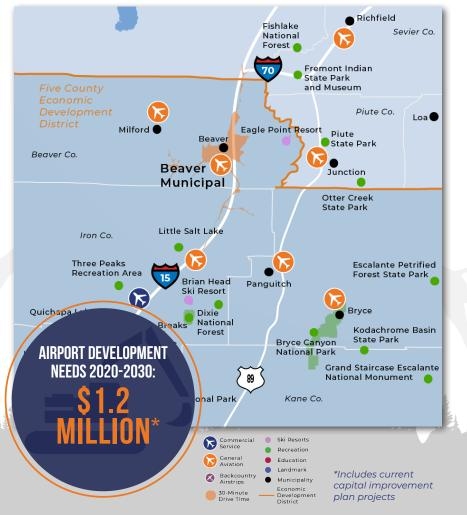
UT-III: RECREATION AND COMMUNITY ACCESS 9 AIRPORTS



UT-IV: ESSENTIAL ACCESS 13 AIRPORTS

Beaver Municipal Airport Role: UT-III CORPORATE/TOURISM/FREIGHT

FACILITY AND SERVICE OBJECTIVES	
Airside Facilities	Beaver Municipal Airport Compliance
Instrument Approach	\checkmark
Navigational and Visual Aids	\checkmark
Weather Reporting	\checkmark
Primary Runway Dimensions	X
Taxiway Layout	\checkmark
Primary Runway Pavement Condition	\checkmark
Primary Runway Strength	
Airfield Lighting	\checkmark
Airfield Security and Fencing	\checkmark
Services	
Fixed Based Operator	\checkmark
Fueling Services	\checkmark
Aircraft Maintenance	X
Ground Transportation	X
Other Facilities	
Restrooms	X
Hangar/Aircraft Storage	\checkmark
Tie-downs	\checkmark
Terminal and Administration Building	X
Paved Automobile Parking	
Other	
Recent Master Plan/Airport Layout Plan	X



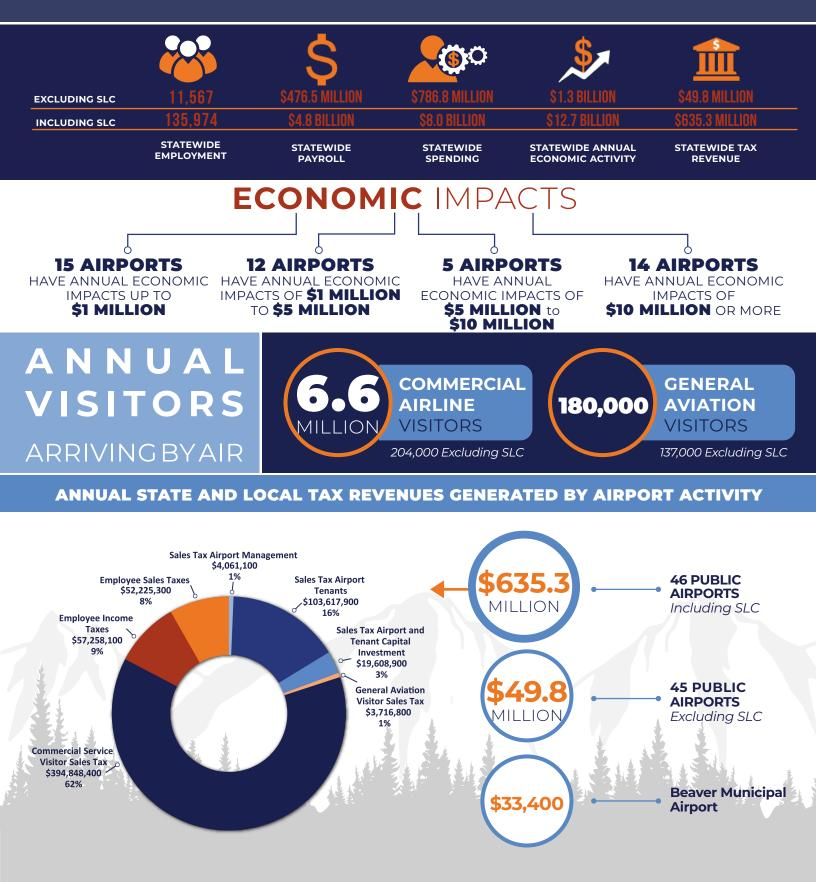
Not an Objective

✓ Meets Recommendation X Improvement Recommended

bjective



TOTAL ANNUAL STATEWIDE ECONOMIC IMPACTS FOR ALL UTAH AIRPORTS

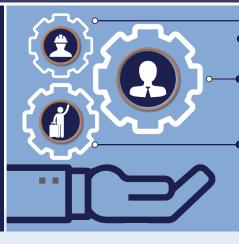




METHODOLOGY FOLLOWS FAA GUIDANCE

HOW DO WE FIND ECONOMIC IMPACTS ON AIRPORTS?

Each airport was investigated to identify potential economic impacts from these activity categories:



AVERAGE ANNUAL CAPITAL INVESTMENT

AIRPORT MANAGEMENT AND BUSINESS TENANTS

GENERAL AVIATION AND COMMERCIAL VISITOR EXPENDITURES

WHAT DO WE MEASURE?

For all categories, these measures were used to identify the airport's annual economic impact:



www.udot.utah.gov/connect/business/public-entities/planning/aviation-development-strategy