

DUCHESNE, UTAH



10-YEAR DEVELOPMENT COST



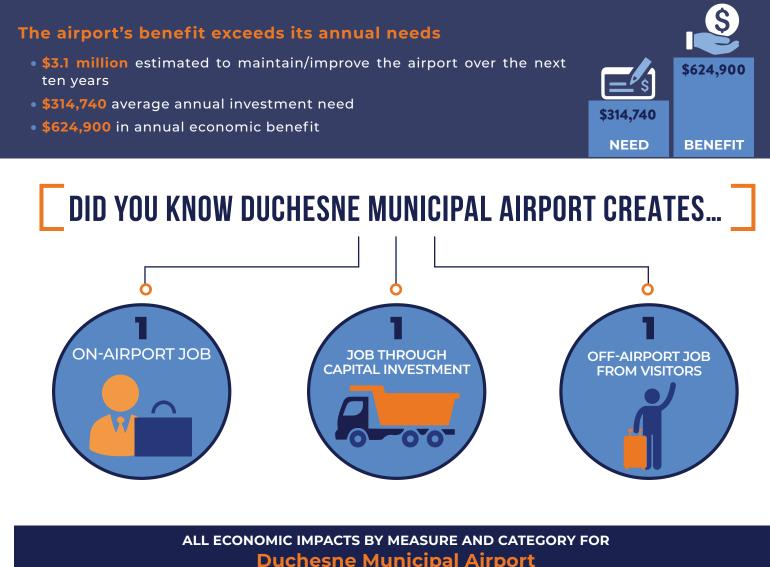
Duchesne Municipal Airport, known for its clear skies and ideal weather for flying, supports multiple state and local agencies. Firefighting operations and wildlife observation crews often use the airport for refueling, while local law enforcement fly out of the airport for search and rescue operations. Duchesne's rural location in the state makes the airport a valuable asset.



https://www.udot.utah.gov/connect/business/public-entities/planning/aviation-development-strategy



THE AIRPORT'S ANNUAL BENEFITS ARE SIGNIFICANT



								, in per				
	EMPLOYMENT			PAYROLL			SPENDING			ANNUAL ECONOMIC ACTIVITY		
	DIRECT	INDIRECT/ INDUCED	TOTAL	DIRECT	INDIRECT/ INDUCED	TOTAL	DIRECT	INDIRECT/ INDUCED	TOTAL	DIRECT	INDIRECT/ INDUCED	TOTAL
Airport Management and Tenants	1	1	2	\$57,600	\$49,400	\$107,000	\$177,300	\$128,800	\$306,100	\$234,900	\$178,200	\$413,100
Capital Investment	<1	1	1	\$14,700	\$12,200	\$26,900	\$58,700	\$55,000	\$113,700	\$73,400	\$67,200	\$140,600
General Aviation Visitor Spending	THE THE		1	\$18,200	\$12,200	\$30,400	\$21,000	\$19,800	\$40,800	\$39,200	\$32,000	\$71,200
Total Impacts	2	3	5	\$90,500	\$73,800	\$164,300	\$257,000	\$203,600	\$460,600	\$347,500	\$277,400	\$624,900

Note: Impacts reported reflect pre-COVID airport activity



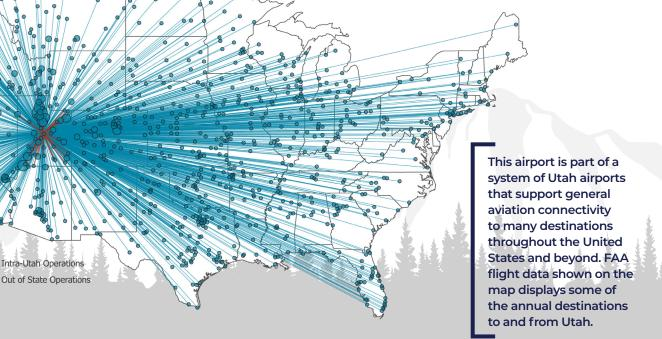
BENEFITS ALSO COME IN THE FORM OF



DID YOU KNOW...



NON-STOP GENERAL AVIATION FLIGHTS FOR ALL UTAH AIRPORTS





AIRPORT SYSTEM ROLE

This airport plays an important role in the functionality and capacity of the Utah system. The role established is based on measurable factors such as:

- Regional Economic Characteristics: agricultural land, oil/gas fields, mining districts, tourism/recreation, etc.
- Strategic Aviation Niche: air cargo, aerial firefighting, air ambulance, based aircraft
- Modal Connectivity: federal freight networks, critical freight routes, rail yards, etc
- Airport Services: runway length, approach type, weather reporting, fuel service, aircraft storage, etc.



UT-I: COMMERCIAL SERVICE 8 AIRPORTS



UT-II: CORPORATE / TOURISM / FREIGHT 16 AIRPORTS



UT-III: RECREATION AND COMMUNITY ACCESS 9 AIRPORTS



UT-IV: ESSENTIAL ACCESS 13 AIRPORTS

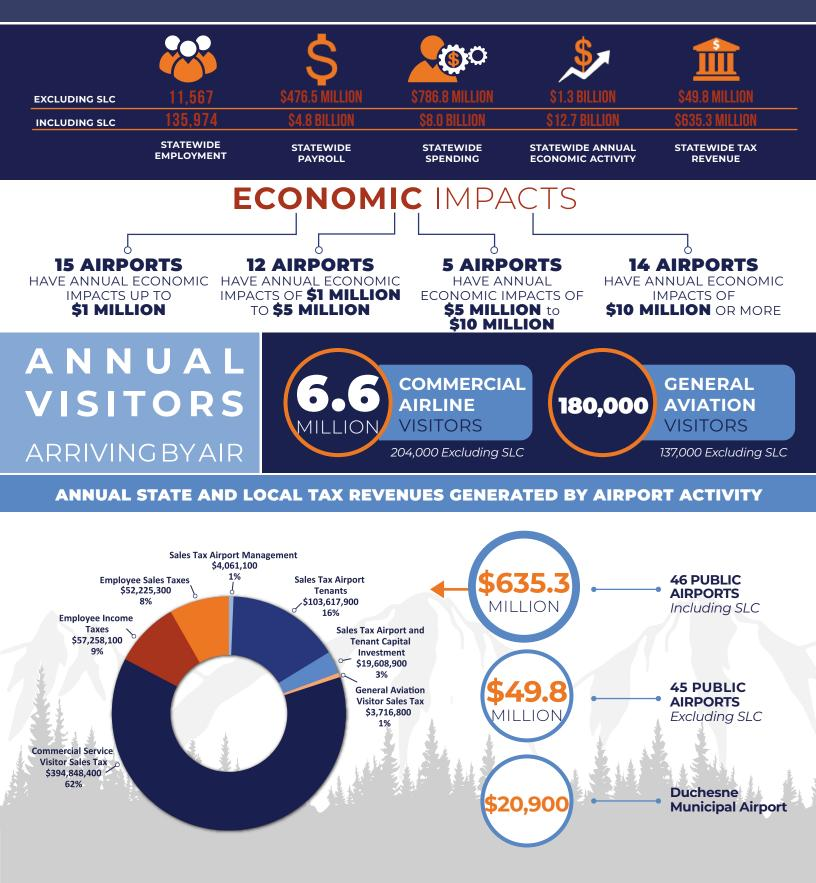
DUCHESNE MUNICIPAL AIRPORT ROLE: UT-III: RECREATION AND COMMUNITY ACCESS

Airside Facilities	Airport Compliance	Bear Ri
Instrument Approach	\checkmark	ver
Navigational and Visual Aids	\checkmark	
Weather Reporting	\checkmark	Uintah-V
Primary Runway Dimensions	X	National
Taxiway Layout	\checkmark	
Primary Runway Pavement Condition	\checkmark	
Primary Runway Strength		
Airfield Lighting	X	
Airfield Security and Fencing	\checkmark	~
Services		40
Fixed Based Operator	X	
Fueling Services	\checkmark	
Aircraft Maintenance	\checkmark	
Ground Transportation		
Other Facilities		
Restrooms	\checkmark	AIRPO
Hangar/Aircraft Storage	\checkmark	
Tie-downs	\checkmark	
Terminal and Administration Building		
Paved Automobile Parking	3 X 1	
Other		
Recent Master Plan/Airport Layout Plan	\checkmark	





TOTAL ANNUAL STATEWIDE ECONOMIC IMPACTS FOR ALL UTAH AIRPORTS

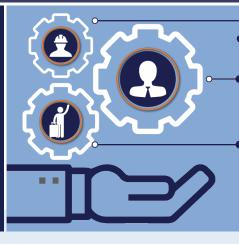




METHODOLOGY FOLLOWS FAA GUIDANCE

HOW DO WE FIND ECONOMIC IMPACTS ON AIRPORTS?

Each airport was investigated to identify potential economic impacts from these activity categories:



AVERAGE ANNUAL CAPITAL INVESTMENT

AIRPORT MANAGEMENT AND BUSINESS TENANTS

GENERAL AVIATION AND COMMERCIAL VISITOR EXPENDITURES

WHAT DO WE MEASURE?

For all categories, these measures were used to identify the airport's annual economic impact:



www.udot.utah.gov/connect/business/public-entities/planning/aviation-development-strategy