


UTAH AVIATION DEVELOPMENT STRATEGY

WEST DESERT AIRPARK (UT9) CEDAR FORT, UTAH



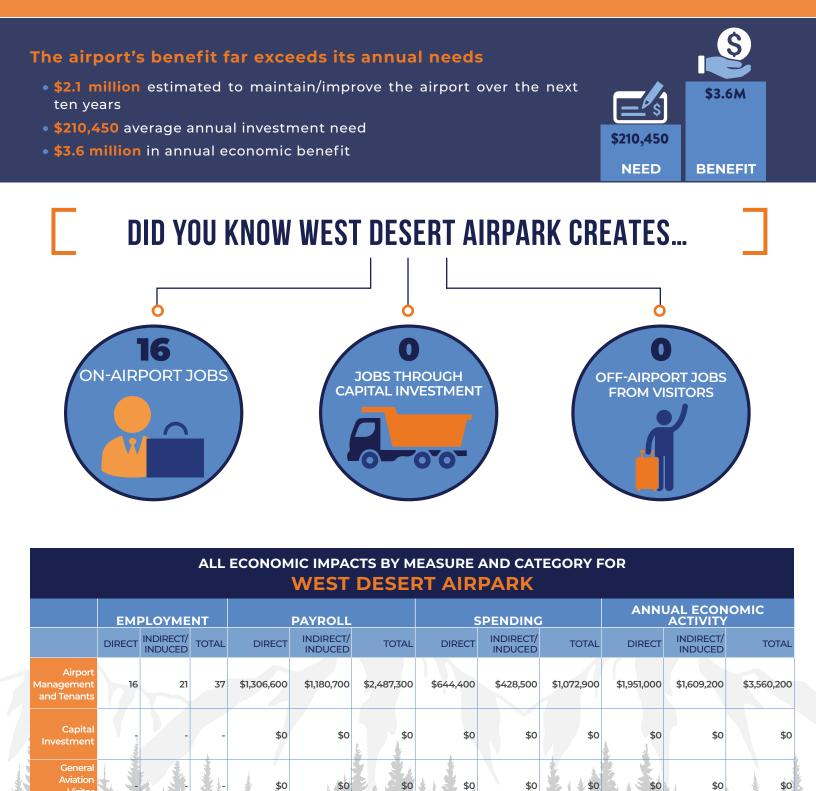
EACH UTAH AIRPORT HAS A UNIQUE STORY TO TELL... West Desert Airpark supports a grassroots flying community of ultralight recreational aircraft enthusiasts. The airport is home to Rocky Mountain Kitplanes, the only small aircraft manufacturer in Utah. With its proximity to the Salt Lake City metropolitan area, the airport is set up to support the growing demand for ultralight aviation.



https://www.udot.utah.gov/connect/business/public-entities/planning/aviation-development-strategy



THE AIRPORT'S ANNUAL BENEFITS ARE SIGNIFICANT



16

21

37

\$1,306,600

\$1,180,700

\$2,487,300

\$428,500

\$1,072,900

\$644,400

\$1,609,200

\$1,951,000

\$3,560,200

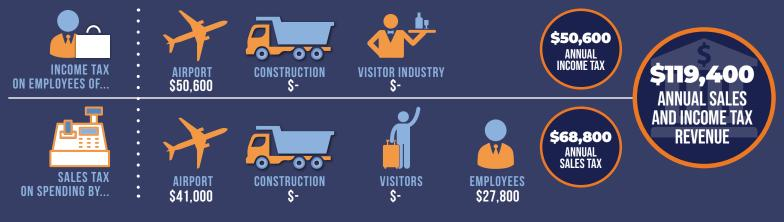
ndin

Tota

Impacts



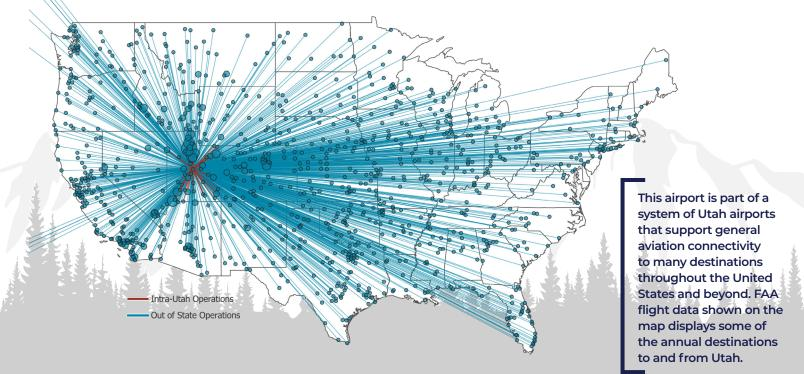
BENEFITS ALSO COME IN THE FORM OF



DID YOU KNOW...



NON-STOP GENERAL AVIATION FLIGHTS FOR ALL UTAH AIRPORTS





AIRPORT SYSTEM ROLE

This airport plays an important role in the functionality and capacity of the Utah system. The role established is based on measurable factors such as:

- Regional Economic Characteristics: agricultural land, oil/gas fields, mining districts, tourism/recreation, etc.
- Strategic Aviation Niche: air cargo, aerial firefighting, air ambulance, based aircraft
- Modal Connectivity: federal freight networks, critical freight routes, rail yards, etc
- Airport Services: runway length, approach type, weather reporting, fuel service, aircraft storage, etc.



8 AIRPORTS



UT-I: COMMERCIAL SERVICE UT-II: CORPORATE / TOURISM / FREIGHT 16 AIRPORTS



UT-III: RECREATION AND COMMUNITY ACCESS 9 AIRPORTS



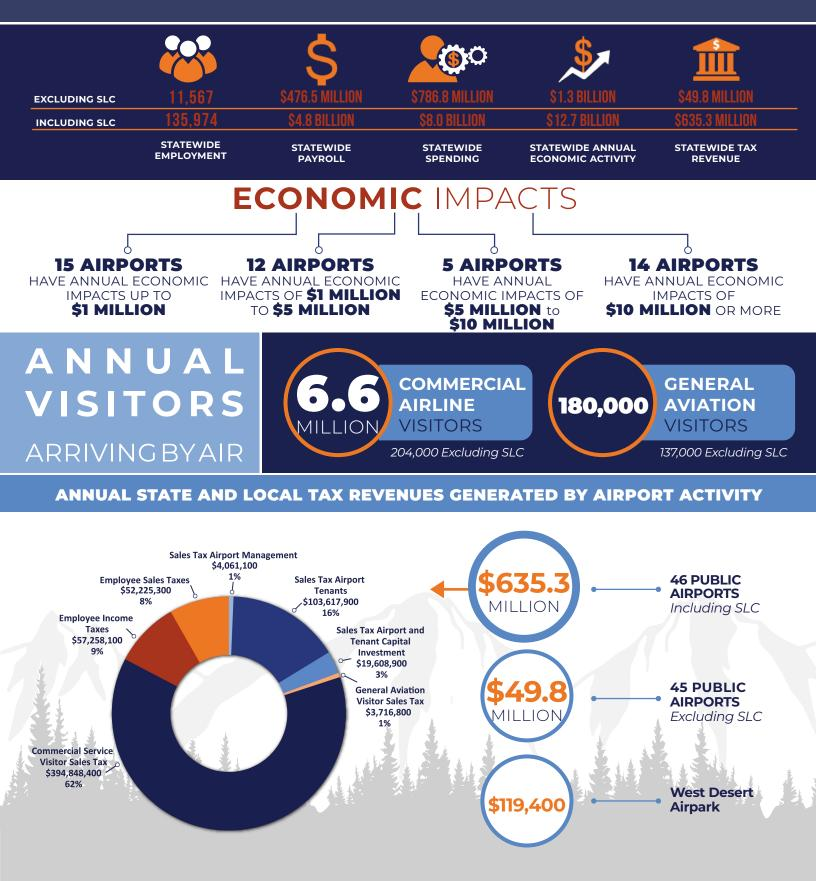
UT-IV: ESSENTIAL ACCESS 13 AIRPORTS

WEST DESERT AIRPARK ROLE: **UT-IV: ESSENTIAL ACCESS**

Airside Facilities	Airport Compliance	Hill AFB
nstrument Approach		Antelope Island Davis Co.
Navigational and Visual Aids		State Park 🔍
Weather Reporting		Bountiful
Primary Runway Dimensions	X	SI C International
Faxiway Layout		80 Univ. of Utah Uintah-Wasatcl
Primary Runway Pavement Condition	\checkmark	State Park Salt Lake Co. Park City
Primary Runway Strength		Sandy Sandy
Airfield Lighting	X	Utah Motor Sports Campus Kennecott
Airfield Security and Fencing	\checkmark	
Services		Camp Williams
Fixed Based Operator		Tooele Co. Utah Co. Use Brigham Young 40
Fueling Services	X	Tooele Co.
Aircraft Maintenance	_	West
Ground Transportation		7 Desert Spanish Fork
Other Facilities		Airpark
Restrooms	✓	Mounta Ecol
Hangar/Aircraft Storage	✓	AIKPUKI UEVELUPMENI
Fie-downs	X	NEEDS 2020-2030:
Terminal and Administration Building		CO 1
Paved Automobile Parking	2 X	
Other		Service Ski Resorts
Recent Master Plan/Airport Layout Plan	X	WILLIUN Conceration Conceration Education
Meets Recommendation X Improve	ement Recommended	Backcountry Landmark *Includes cur
Not an Objective		Airstrips Municipality Capital impro Drive Time



TOTAL ANNUAL STATEWIDE ECONOMIC IMPACTS FOR ALL UTAH AIRPORTS

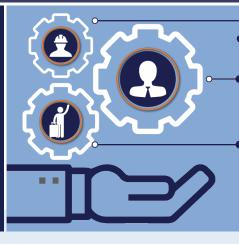




METHODOLOGY FOLLOWS FAA GUIDANCE

HOW DO WE FIND ECONOMIC IMPACTS ON AIRPORTS?

Each airport was investigated to identify potential economic impacts from these activity categories:



AVERAGE ANNUAL CAPITAL INVESTMENT

AIRPORT MANAGEMENT AND BUSINESS TENANTS

GENERAL AVIATION AND COMMERCIAL VISITOR EXPENDITURES

WHAT DO WE MEASURE?

For all categories, these measures were used to identify the airport's annual economic impact:



www.udot.utah.gov/connect/business/public-entities/planning/aviation-development-strategy